

# Environmental Evaluation Report

0 Catherine Street, Windsor



### **Prepared For:**

Rock Developments East Windsor Inc.

### **Prepared By:**

*Nicole Wajmer*, B.Sc., M.Sc., Principal Wildlife Biologist *Jennifer Neill*, BFA, Dip. Env. Technician, ISA Certified Arborist, Principal Ecologist

### Date:

January 10, 2025

### **Table of Contents**

1.0	INTRODUCTION	5
1.1	Study Area	
1.2	DEVELOPMENT PROPOSAL	
2.0	METHODOLOGIES	
2.0	METHODOLOGIES	δ
2.1	BACKGROUND REVIEW	
2.2	PROTOCOL FOR VEGETATION COMMUNITY AND STRUCTURE ANALYSIS	8
2.3	FLORISTIC QUALITY ASSESSMENT	
2	.3.1 Floristic Quality Index	
2.4	WETNESS INDEX.	
2	4.1 Habitat Quality	
2.5	Dripline Staking Exercise	
2.6	AQUATIC HABITAT ASSESSMENT	
2.7	HEADWATER DRAINAGE FEATURE ASSESSMENT	
2.8	WILDLIFE AND WILDLIFE HABITAT	14
2	.8.1 Incidental Wildlife Surveys	
2	8.2 Visual Area Surveys for Reptiles	14
2.9	SPECIES AT RISK SURVEY (SAR) METHODS	
3.0	EXISTING CONDITIONS	15
3.1	FIELD SURVEY DATES AND WEATHER CONDITIONS	15
3.2	Natural Heritage Features	
3.3	PHYSIOGRAPHY AND SOILS	
3.4	HYDROLOGY	
3.5	TOPOGRAPHY	
3.6	FLORA AND VEGETATION COMMUNITIES.	
3.	.6.1 Ecological Land Classification Vegetation Communities	
3	.6.2 Flora	
3.7	AQUATIC HABITAT ASSESSMENT	
	.7.1 Summary of Outlets on Property and Adjacent Lands	
3.8		
3	.8.1 Reach 1 – Hawkins Drain	
	.8.2 Reach 2 – Agricultural Ditch	
	8.3 Headwater Drainage Functional Classifications and Management Assessment	
3.9	FAUNA AND WILDLIFE HABITAT	
3.	.9.1 Birds	
3	.9.2 Herpetofauna	
	1.1.1	
	3.9.2.1 Amphibians	
	3.9.2.2 Reptiles	43
3	9.3 Mammals	43
3	9.4 Crustaceans	43
4.0	INDACTS DOLLOV & ENVIDONMENTAL DESIGNATIONS	A.



4.1	Enda	NGERED SPECIES ACT (2007)	44
4	.1.1	NHIC Species At Risk Records	45
4.2	CITY	of Windsor Official Plan (2023)	46
4.3	FORE	ST GLADE NORTH PLANNING AREA (2004)	47
4.4	THE C	ITY OF WINDSOR COMPREHENSIVE ZONING BY-LAW 8600	48
4.5	Prov	NCIAL POLICY STATEMENT (2024)	48
4	.5.1	Significant Woodland	49
4	.5.2	Significant Wildlife Habitat	50
	4.5.2		
	4.5.2		
4	.5.3	Fish Habitat	
	.5.4	Significant Habitat of Endangered and Threatened Species	
4.6	Cons	ERVATION AUTHORITIES ACT (1990)	
4	.6.1	Ontario Regulation 41/24: Prohibited Activities, Exemptions and Permits (2024)	
4.7	Migr	ATORY BIRDS CONVENTION ACT (1994)	53
5.0		GATION TO AVOID IMPACTS TO NATURAL HERITAGE FEATURES	
5.1	Proje	CCT PLANNING	54
5	.1.1	Timing	54
5	.1.2	Site Selection	54
5	.1.3	Contaminant and Spill Management	54
5	.1.4	Operation of Machinery	55
5.2	PROT	ECTION BUFFERS	55
5	.2.1	Fish Habitat Buffer	55
5	.2.2	Significant Wildlife Habitat (SWH) Buffer	55
5.3	HEAD	WATER DRAINAGE FEATURE MANAGEMENT	56
5	.3.1	Reach 1 – Hawkins Drain	56
5	.3.2	Reach 2 – Agricultural Ditch	57
5.4	RECO	MMENDATIONS TO ENHANCE THE PROPOSED SWM POND	58
5.5	Goor	HOUSEKEEPING AND CONSTRUCTION PRACTICES	58
6.0	МІТІ	GATION TO AVOID IMPACTS TO SPECIES AT RISK	59
6.1	Мітіс	SATION FOR TALL BONESET (S1)	59
6.2	Cons	ULTATION WITH MECP FOR SAR SNAKES	59
7.0	NEXT	STEPS/REQUIRED CONSULTATION	61
8.0	CON	CLUDING STATEMENT	61
9.0	CLOS	URE	62
10.0	REFE	RENCES	63



### **List of Figures**

Figure 1: Key Plan	6
Figure 2: Site Plan	7
Figure 3: Natural Heritage Features	17
Figure 4: Regulated Area	18
Figure 5: Existing Conditions	28
Figure 6: Aquatic Assessment	35
Figure 7: HDF Reach Identification	41
Figure 8: Buffers	60
List of Tables	
Table 1: CVC & TRCA Flow Chart	
Table 2: Definitions of Management Recommendations (CVC & TRCA, 2014)	12
Table 3: Survey Field Dates and Weather Conditions	15
Table 4: Observed Vascular Plant List	
Table 5: Headwater Drainage Feature Reach Characteristics and Field Notes	
Table 6: Headwater Drainage Feature Reach Characteristics and Field Notes	38
Table 7: Summary of Four Step Functional Classification and Management Recommendations	40
Table 8: Observed Wildlife Species	44
Table 9: Species at Risk Noted by NHIC	45
List of Appendices	
Annendix A: Name and Qualifications of Retained Consultant	66



### 1.0 INTRODUCTION

Insight Environmental Solutions Inc., (IES) was retained by Rock Developments East Windsor Inc., to undertake an Environmental Evaluation Report for the development of a Costco at the property identified as 0 Catherine Street, Windsor, Essex County, Ontario (hereafter described as the 'Subject Property').

This report is designed to satisfy the requirements under 5.3.2 Greenway System Policies of the City of Windsor Official Plan. The property contains Significant Wildlife Habitat (SWH) as defined by the Provincial Policy Statement (2024). The property is also adjacent to an agricultural drain with intermittent flow and could potentially be considered Fish Habitat during certain times of the year. Additionally, the property is within a regulated area under Ontario Regulation 41/24 administered by the Essex Region Conservation Authority (ERCA).

The purpose of this report is to identify natural heritage features and functions on or adjacent to the Subject Property, assess impacts of the proposed development, and recommend mitigation measures to ensure that the significant natural features are not adversely affected by the proposed development. This report will demonstrate that the proposed development complies with applicable environmental legislation, policies, and regulations at the provincial, regional, and local levels.

### 1.1 STUDY AREA

The project is located at 0 Catherine Street, Essex County, Windsor, Ontario (17T 339346 4686770). The property includes:

- Part of Lot 18 Concession 1 Petite Cote Sandwich
- Part of Lot 119 Concession 1 Petite Cote Sandwich
- Part of Lot 120 Concession 1 Petite Cote Sandwich

The Subject Property is approximately 600m long (north - south) and 250m wide (east - west) with an area of approximately 14.6 hectares. The Subject Property currently consists of agricultural and disturbed land. It is bordered by a rail corridor to the north, agricultural land to the east, a Home Depot to the south and a meadow to the west. An agricultural drain exists to the north of the property, flowing in an eastward direction. **Figure 1** shows the property in a regional context.

### 1.2 DEVELOPMENT PROPOSAL

The project proposes to build a Costco and associated parking lot on the southern half of the property. The northern portion of the property measuring 2.6 ha will be used for stormwater management. A pump house will be built to aid the flow of water through an outlet into the agricultural drain located to the north of the property. The remaining 3.1ha located between the proposed Costco and stormwater management (SWM) pond will be retained for future commercial use. The Concept Plan for the proposed development can be seen in **Figure 2.** 



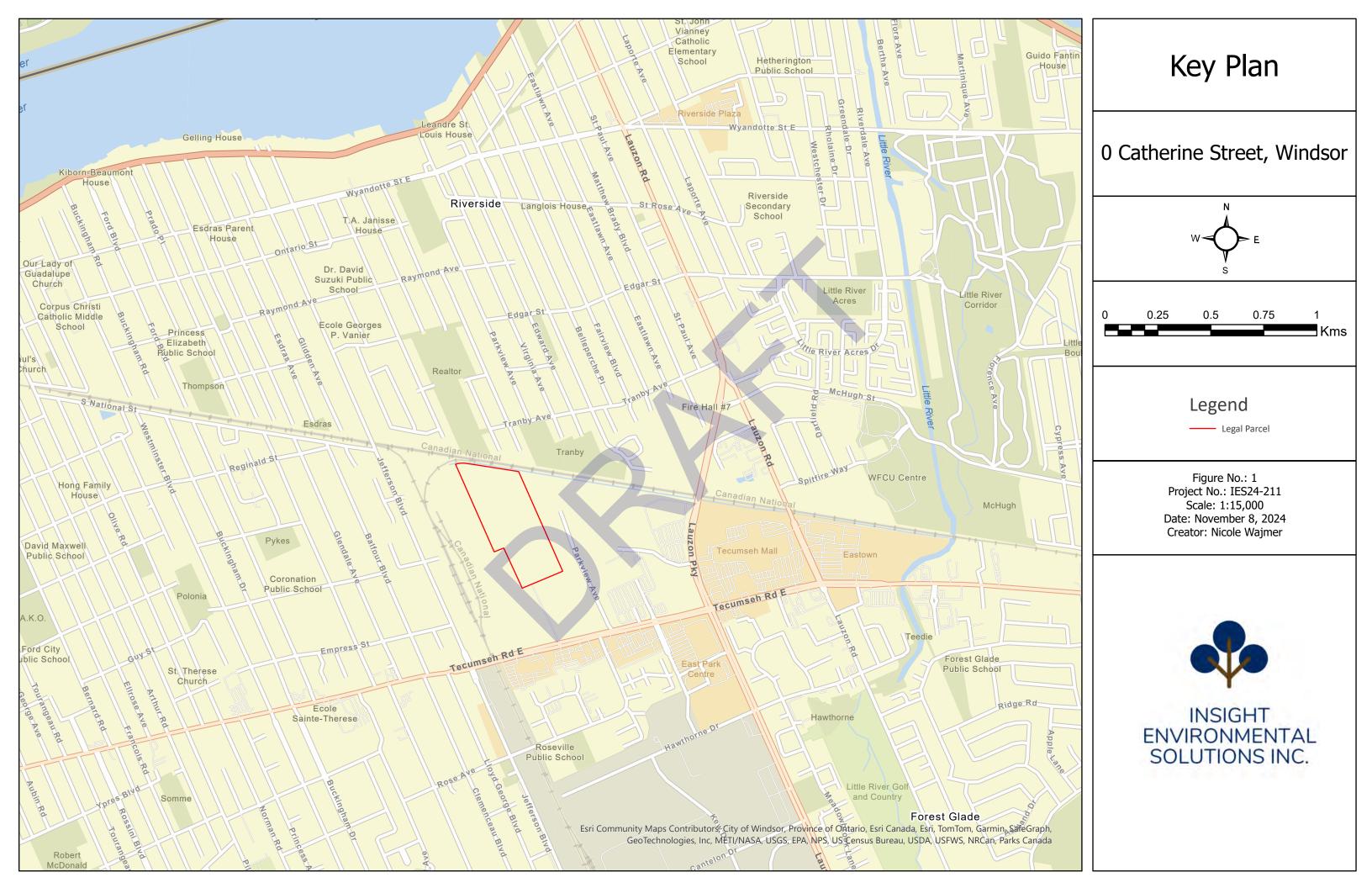


FIGURE 2: SITE PLAN





### 2.0 METHODOLOGIES

### 2.1 BACKGROUND REVIEW

Background documents and supporting technical documents containing information relevant to the biophysical features of the Subject Property were gathered and reviewed. This included the following sources:

- 1. City of Windsor Official Plan (2023)
- 2. Provincial Policy Statement (2024)
- 3. Endangered Species Act (2007)
- 4. Ministry of Natural Resources and Forestry. Make A Map: Natural Heritage Areas. Interactive Map (2024)
- 5. Ministry of Natural Resources and Forestry Natural Heritage Reference Manual (2010)
- 6. Ministry of Agriculture, Food and Rural Affairs AgMaps Interactive Map (2024)
- 7. Ontario Reptile and Amphibian Atlas (ORAA)
- 8. Ontario Breeding Bird Atlas (OBBA)
- 9. Ebird
- 10. Google Earth Imagery

### 2.2 Protocol for Vegetation Community and Structure Analysis

Vegetation communities were mapped and described according to the Ecological Land Classification (ELC) system for Southern Ontario (Lee et al., 1998 and 2008), which involved delineating vegetation communities on an aerial photograph of the property and recording pertinent information concerning the structure and composition of the vegetation in each community. At the same time as vegetation community mapping was undertaken, a plotless floral inventory occurred, which consisted of a compilation of a list of plants observed on the property, as well as the height and cover of each layer and the dominant species in each layer.

### 2.3 FLORISTIC QUALITY ASSESSMENT

According to Swink and Wilhelm (1994) Floristic Quality Assessment (FQA) is a method to assess the floristic integrity of vegetation communities. FQA is used to determine the significance and amount of restoration required for individual vegetation communities. This assessment provides a dependable and repeatable method for evaluating the relative significance of vegetation communities in terms of their native floristic composition. This assessment is not intended for use as a stand-alone method, but instead can be applied to complement and support other methods of evaluating the natural quality of a site.

### 2.3.1 Floristic Quality Index

FQA is applied by calculating a mean Coefficient of Conservatism (CC) value and a Floristic Quality Index (FQI) value from a comprehensive list of plant species obtained from a particular site (Swink and Wilhelm



1994; Wilhelm and Masters 1995). FQI determines the quality of a vegetation community based on its plant species composition and relative abundance.

Coefficients of conservatism range from 0 - 10 and embody an estimated probability that a plant is likely to occur in a landscape relatively unaltered from what is believed to be pre-European settlement condition. Therefore, a coefficient of zero is given to plants that have demonstrated little fidelity to any remnant natural community, while a coefficient of ten is applied to those plants that are almost always restricted to a pre-settlement remnant.

FQI is calculated by summing the CC of an inventory of plants and dividing by the total number of plant taxa (n), yielding the mean coefficient of conservatism (Mean CC = Sum of CC /n). The Mean CC is then multiplied by the square root of the total number of plants (n) to yield the FQI (FQI = Mean CC vn). The square root of n is used as a multiplier to transform the Mean CC and allow for better comparison of the FQI between large sites with a high number of species and small sites with fewer species. Other methods used to determine the significance of each vegetation community include relative abundance, size and level of anthropogenic disturbance.

Based upon the above criteria, vegetation communities were classified as follows:

- Rare and Extremely Significant if community FQI value was greater than 50;
- High Significance if community FQI value was between 37 and 49;
- Moderate to High Significance if community FQI value was between 25 and 36;
- Moderate Significance if community FQI value was between 13 and 24; or
- Low Significance if community FQI value was less than 12.

### 2.4 WETNESS INDEX

The Floristic Quality Assessment System for Southern Ontario (1995) identifies several components to assess the floristic integrity of vegetation communities. One of the components is the Wetland Index (W). The wetness index allows a mean wetness value to be calculated which is used for evaluating the predominance of upland or wetland species for a natural area or vegetation community.

The National Wetland Indicator Categories define the estimated probability for which a species occurs in wetlands (Reed 1988, Wilhelm 1989, 1992). Positive signs (+) indicating a dry tendency and negative signs (-) indicating a wet tendency are attached to the three "facultative" categories to express the tendencies for those species (Reed 1988). Coefficients of wetness (CW) values have been assigned by Wilhelm (1989, 1992) to the eleven wetland indicator categories. Plants are designated as Obligate Wetland, Facultative Wetland, Facultative Upland, and Obligate Upland.

CW of taxa recorded from a site inventory (n) can be averaged and the mean regarded as a wetness index (W =  $\sum$  CW /n). If the wetness index is zero or below, then the site has a predominance of wetland species (Wilhelm 1989).



Wetland Category		Definition	Wetne	ss Index
OBL	Obligate Wetland	Occurs almost always in wetlands under natural conditions (estimated >99% probability)	OBL	-5
	Facultative	Usually occurs in wetlands, but occasionally found in non-	FACW+	-4
FACW	Wetland	wetlands (estimated 67 -99% probability)	FACW	-3 -2
	Wetland	wettands (estimated 67 -55% probability)	FACW-	-2
		Equally likely to occur in wetlands or non-wetlands	FAC+	-1
FAC	Facultative	(estimated 34-66% probability)	FAC	0
		(estimated 54 00% probability)	FAC-	1
	Facultative Occasionally occurs in wetlands, but usually occurs in non-		FACU+	2
FACU	Upland	Occasionally occurs in wetlands, but usually occurs in non- wetlands (estimated 1-33% probability)	FACU	3
	Оріапа	wetiands (estimated 1-35% probability)	FACU-	4
UPL	Upland	Upland  Occurs almost never in wetlands under natural conditions (estimated <1% probability)		5

### 2.4.1 **Habitat Quality**

Habitat quality was determined by evaluating the level of human disturbances (i.e. mowing, dumping, construction, tracks and trails, noise, etc.), the abundance of native species, floristic quality index value, and flora and fauna diversity.

### 2.5 Dripline Staking Exercise

The dripline of the woodland feature was captured in a staking exercise conducted by a Certified Arborist to ensure adherence to best practices in arboricultural assessment and management. Utilizing a high-accuracy GPS unit, the extent of the dripline of the woodland edge precisely staked, allowing for accurate data collection and mapping of the critical root zones. The GPS unit provided +/-3 metre accuracy, ensuring that the staked locations were reliable and can be used for subsequent ecological assessments and management planning. Prior to staking, a thorough evaluation of the surrounding environment was performed to identify any factors that could influence tree health and growth, ensuring a comprehensive approach to the exercise.

### 2.6 AQUATIC HABITAT ASSESSMENT

A Channel Structure Assessment was conducted utilizing the methodology outlined in Section 4, Module 1 of the Ontario Stream Assessment Protocol (OSAP) Version 10 (2017). This module involves a systematic evaluation of stream morphology and habitat characteristics and initiates with the delineation of the assessment reach. Field data are gathered through visual surveys and precise measurements of critical channel attributes, including width, depth, substrate composition, and bank stability. The assessment encompasses a thorough documentation of structural features such as pools, riffles, and runs, along with their respective dimensions and habitat quality assessments. Furthermore, the presence of anthropogenic structures, such as weirs and culverts, is recorded, and their effects on stream flow dynamics and fish



passage are analysed. To enhance the reliability and comparability of the data, photographic documentation is incorporated, alongside the utilization of standardized assessment forms. This methodology is designed to yield an understanding of channel conditions and their implications for stream health and aquatic habitat.

### 2.7 HEADWATER DRAINAGE FEATURE ASSESSMENT

The Evaluation, Classification and Management of Headwater Drainage Features Guidelines by Credit Valley Conservation Authority and Toronto and Region Conservation Authority (CVC & TRCA, 2014), hereafter described as "the Guidelines", were used to classify Headwater Drainage Features (HDF) on the Subject Property and adjacent lands. The Guidelines were developed to provide direction to practitioners for aquatic features that are not covered by existing policy as being important eco-hydrological features but may contribute to the overall health of a subwatershed. The Guidelines provide consistent methodology to evaluate sediment, food, and flow transport to downstream reaches, as well as the use of the features by biota (CVC & TRCA, 2014). According to the Guidelines, modules from the most up-to-date Ontario Stream Assessment Protocol (OSAP; Ministry of Natural Resources and Forestry, 2017), including the Constrained Headwater Sampling, Section 4 Module 10 (OSAP S4.M10; Stanfield, et al., 2017) and/or the Unconstrained Headwater Sampling, Section 4 Module 11 (OSAP S4.M11; Stanfield, et al., 2017) are applied to complete the HDF Assessment. The classification of a HDF is linked to appropriate management options based on the hydrology, fish habitat, and vegetation functions of the feature.

To distinguish HDFs from watercourses, the following definitions were utilized per the OSAP and the CVC & TRCA documents:

- HDFs are non-permanently flowing drainage features that may not have defined bed or banks; they are first-order and zero-order intermittent and ephemeral channels, swales, and connected headwater wetlands, but do not include rills or furrows.
- Features within a valley are typically not considered HDFs.
- A HDF has a catchment of at least 2.5 ha in size.

Per the Guidelines, more than one field assessment is required to accurately assess hydrology. The Guidelines recommend the OSAP Headwater module be completed in three assessment periods at each sampling location to assess the HDF's throughout the year. The assessment periods include spring freshet (late March – mid-April), late April – May and July – August.

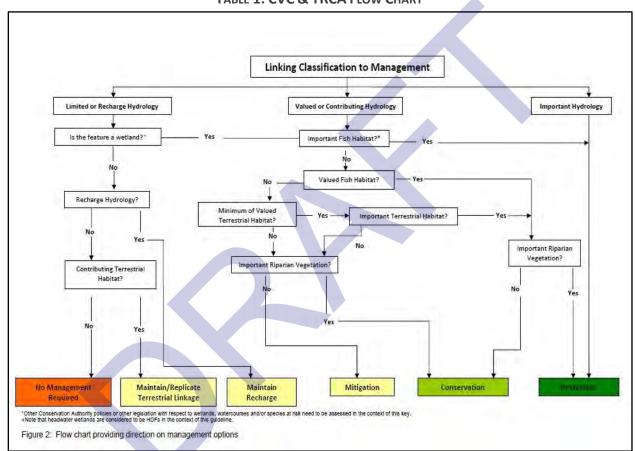
Once field surveys are complete, the HDFs are assessed in four steps, based on criteria outlined in the Guidelines, to classify each HDF:

- 1. **Hydrology Classification:** Flow conditions are classified into hydrology types.
- 2. **Riparian Classification:** The feature is classified with regard to riparian vegetation.
- 3. **Fish and Fish Habitat Classification:** Fish and fish habitat is classified based on the presence of fish and allochthonous transport is considered.



4. **Terrestrial Habitat Classification:** Features are classified based on the presence of breeding amphibians, wetlands and stepping stone habitat.

Finally, the results of Steps 1 to 4 are summarized and used in the Flow Chart within the CVC & TRCA Guidelines (**Table 1**) to assign a Management Recommendation. Potential management recommendations as identified in the Guidelines include protection, conservation, mitigation, recharge, maintain terrestrial linkage and no management required. Definitions of the management recommendations are presented in **Table 2**.



**TABLE 1: CVC & TRCA FLOW CHART** 

Table 2: Definitions of Management Recommendations (CVC & TRCA, 2014)

HDF Management Recommendation	Definition
Protection (Important Functions)	<ul> <li>Protect and/or enhance the existing feature and its riparian zone corridor, and groundwater discharge or wetland in-situ;</li> <li>Maintain hydroperiod;</li> <li>Incorporate shallow groundwater and base flow protection techniques such as infiltration treatment;</li> </ul>



TABLE 2: DEFINITIONS OF MANAGEMENT RECOMMENDATIONS (CVC & TRCA, 2014)

IABLE 2: DEFINITIONS OF IMANAGEMENT RECOMMENDATIONS (CVC & IRCA, 2014)					
HDF Management Recommendation	Definition				
	<ul> <li>Use natural channel design techniques or wetland design to restore and enhance existing habitat features, if necessary; realignment not generally permitted; and</li> <li>Design and locate the stormwater management system (e.g., extended detention outfalls) are to be designed and located to avoid impacts (i.e., sediment, temperature) to the feature.</li> </ul>				
Conservation (Valued Functions)	<ul> <li>Maintain, relocate and/or enhance drainage feature and its riparian corridor;</li> <li>If catchment drainage has been previously removed or will be removed due to diversion of stormwater flows, restore lost functions through enhanced lot level controls (i.e., restore original catchment using clean roof drainage), as feasible;</li> <li>Maintain or replace on-site flows using mitigation measures and/or wetland creation, if necessary;</li> <li>Maintain or replace external flows;</li> <li>Use natural channel design techniques to maintain or enhance overall productivity of the reach; and</li> <li>Drainage feature must connect to downstream.</li> </ul>				
Mitigation (Contributing Functions)	<ul> <li>Replicate or enhance functions through enhanced lot level conveyance measures, such as well-vegetated swales (herbaceous, shrub and tree material) to mimic online wet vegetation pockets, or replicate through constructed wetland features connected to downstream;</li> <li>Replicate on-site flow and outlet flow at the top end of the system to maintain feature functions with vegetated swales, bioswales, etc. If catchment drainage has been previously removed, due to diversion of stormwater flows, restore lost functions through enhanced lot level controls (i.e., restore original catchment using clean roof drainage); and</li> <li>Replicate functions by lot level conveyance measures (e.g., vegetated swales) connected to the natural heritage system, as feasible and/or Low Impact Development (LID) stormwater options (refer to Conservation Authority Water Management Guidelines for details).</li> </ul>				
Mitigation (Recharge Functions)	<ul> <li>Maintain overall water balance by providing mitigation measures to infiltrate clean stormwater, unless the area qualifies as an Area of High Aquifer Vulnerability under the Oak Ridges Moraine Conservation Plan (ORMCP) or Significant Recharge Areas under the Source Water Protection Act. These areas will be subject to specific policies under their respective legislation.</li> <li>Terrestrial features may need to be assessed separately through an Environmental Impact Study to determine whether there are other terrestrial functions associated with them.</li> </ul>				
Mitigation (Terrestrial Functions)	<ul> <li>Maintain the corridor between the other features through in-situ protection or if the other features require protection, replicate, and enhance the corridor elsewhere.</li> </ul>				



**HDF** Management **Definition** Recommendation • If the feature is wider than 20 m, it may need to be assessed separately through an Environmental Impact Study to determine whether there are other terrestrial functions associated with it. • The feature that was identified during desktop pre-screening has been field No Management verified to confirm that no feature and/or functions associated with HDFs are Required present on the ground and/or there is no connection downstream. These (Limited features are generally characterized by lack of flow, evidence of cultivation, **Functions**) furrowing, the presence of a seasonal crop, and lack of natural vegetation. No management recommendations required.

TABLE 2: DEFINITIONS OF MANAGEMENT RECOMMENDATIONS (CVC & TRCA, 2014)

### 2.8 WILDLIFE AND WILDLIFE HABITAT

Wildlife surveys and habitat quality assessments were completed throughout the study area. These surveys were chosen based on consultation with regulatory agencies, a thorough background review of available data and a visual assessment of potential ecological communities from photo interpretation.

### 2.8.1 Incidental Wildlife Surveys

A wildlife assessment within the study area was completed through incidental observations while on site. Any incidental observations of wildlife were noted, as well as other wildlife evidence such as direct observation, vocalizations, dens, tracks, browse and scat. Random searches of natural objects that provide cover (large branches, logs, rocks) were conducted to search for reptiles and amphibians. Aquatic features were scanned using binoculars to identify any basking turtle species. Special focus was placed upon searching for Species at Risk individuals (SAR), habitat and habitat features such as vernal pools, dens, burrows (small and large), snake thermoregulation areas, tree cavities and basking sites.

### 2.8.2 Visual Area Surveys for Reptiles

Visual Encounter Surveys for reptiles were conducted throughout the property in accordance with the Survey Protocol for Ontario's Species at Risk (SAR) Reptiles. Transects were used to search the property for SAR snakes and binoculars were used to scan habitat features (logs, rocks, basking objects) for reptile species along adjacent drain and shallow marsh habitats. Cover objects were opportunistically lifted or turned over in search of individuals underneath the object when on site. Suitable turtle habitat was considered to be natural areas with standing water and land, including wetlands, lakes, streams and rivers. Basking turtle surveys were completed in the morning searching for turtles on logs, rocks and along the banks of the water features.

### 2.9 SPECIES AT RISK SURVEY (SAR) METHODS

Field surveys were carried out to determine the potential population and distribution of SAR individuals and to delineate the habitat and habitat features within the study area. The survey was carried out to



provide detailed and reliable information on SAR presence or absence, suitable habitat, habitat features, location, distance from the proposed development, population size, management concerns and to ensure that the proposed development does not contravene the Endangered Species Act, 2007.

The search efforts were focused on inspecting sites and features with a high probability of supporting SAR. When documenting each SAR specimen/population, habitat or habitat feature the following data was recorded on paper and on a Global Positioning System (GPS):

- 1. Species (Scientific name)
- 2. Habitat or habitat feature
- 3. Location (Universal Transverse Mercator (UTM) co-ordinates)
- 4. Relative abundance

Points were used to delineate the location. UTM coordinates were recorded on hand-held GPS units, downloaded to a computer, and mapped on an ortho-rectified digital air photo using a Geographic Information System (GIS).

### 3.0 EXISTING CONDITIONS

### 3.1 FIELD SURVEY DATES AND WEATHER CONDITIONS

Details on the local temperatures and weather conditions at the Subject Property during field investigations can be seen in **Table 3**.

TABLE 3: SURVEY FIELD DATES AND WEATHER CONDITIONS

Date	Type of Surveys	Temperature (°C)	Cloud Cover (%)	Beaufort Wind Scale <sup>1</sup>	Precipitation Code <sup>2</sup>	Surveyor Names
October 3, 2024	Vegetation Inventory, Ecological Land Classification, Visual Area Survey, SAR Survey, and Incidental Wildlife Survey.	19	10	2 - 3	0	Nicole Wajmer
Vegetation Inventory, Ecological Land Classification, Aquatic Assessment, Headwater Drainage Feature Assessment and Dripline Staking.		2	100	2 - 3	0	Nicole Wajmer and Jennifer Neill

<sup>&</sup>lt;sup>1</sup>Beaufort Wind Scale: 0 (Calm); 1 (Light Air); 2 (Light Breeze); 3 (Gentle Breeze); 4 (Moderate Breeze); 5 (Fresh Breeze); 6 (Strong Breeze).



<sup>&</sup>lt;sup>2</sup>Precipitation Codes: 0 (Clear); 1 (Fog); 2 (Light Drizzle); 3 (Light Rain); 4 (Moderate Rain); 5 (Heavy Rain); 6 (Thunder or Lighting).

### 3.2 NATURAL HERITAGE FEATURES

The Ministry of Natural Resources and Forestry (MNRF) recommends that natural heritage features within 120m of a proposed development and/or site alteration be examined for potential impacts (Natural Heritage Reference Manual, 2010).

According to the Ministry of Natural Resources and Forestry Make-A-Map: Natural Heritage Areas online tool the Subject Property contains a small strip of woodland. Small patches of woodland also exist to the west and east of the property (**Figure 3**).

### 3.3 Physiography and Soils

According to the Ontario Ministry of Agriculture, Food and Rural Affairs (OMAFRA) on-line interactive 'Ag Maps' Application the property is within a "Built Up Area" and the mapping application does not provide any soil data.

### 3.4 HYDROLOGY

The OMAFRA online interactive map indicates that the Subject Property is adjacent to an agricultural drain called Hawkins Drain, which runs parallel to the railway corridor along the northern edge of the property. The Department of Fisheries and Oceans (DFO) classifies Hawkins Drain as a Class F Drain, meaning it is an intermittent watercourse that is dry for at least three months each year and does not support sensitive fish species. During the field investigations, Hawkins Drain was observed to have deep flowing water. Additionally, there is a ditch or drain along the eastern edge of the property between agricultural fields, which was dry during the investigations. It's important to note that the northern edge of the property near Hawkins Drain is within the Regulated Area of the Essex Region Conservation Authority (ERCA; see Figure 4).

### 3.5 TOPOGRAPHY

The topography associated with the legal parcel is tableland. According to Lee et al. (1998): tableland is a "Site on a more or less level plain, not associated with any marked topographic feature."



## Ontario Ministry of Natural Resources Make-a-Map: Natural Heritage Areas

### Figure 3 - Natural Heritage Features

Map created:9/18/2024

# Enter map notes

Legend

Assessment Parc

ANS

Earth Science Provincially Significant/sciences de la terre d'importance provinciale

Earth Science Regionally Significant/sciences de la terre d'importance régionale

Life Science Provincially Significant/sciences de la vie d'importance provinciale

Life Science Regionally Significant/sciences de la vie d'importance régionale

Evaluated Wetland

Provincially Significant/considérée d'importance provinciale

Non-Provincially Significant/non considérée d'importance provinciale

Unevaluated Wetland

Woodland

Conservation Reserve

Provincial Park

Natural Heritage System

0.3 Nilometres Absence of a feature in the map does not mean they do not exist in this area.

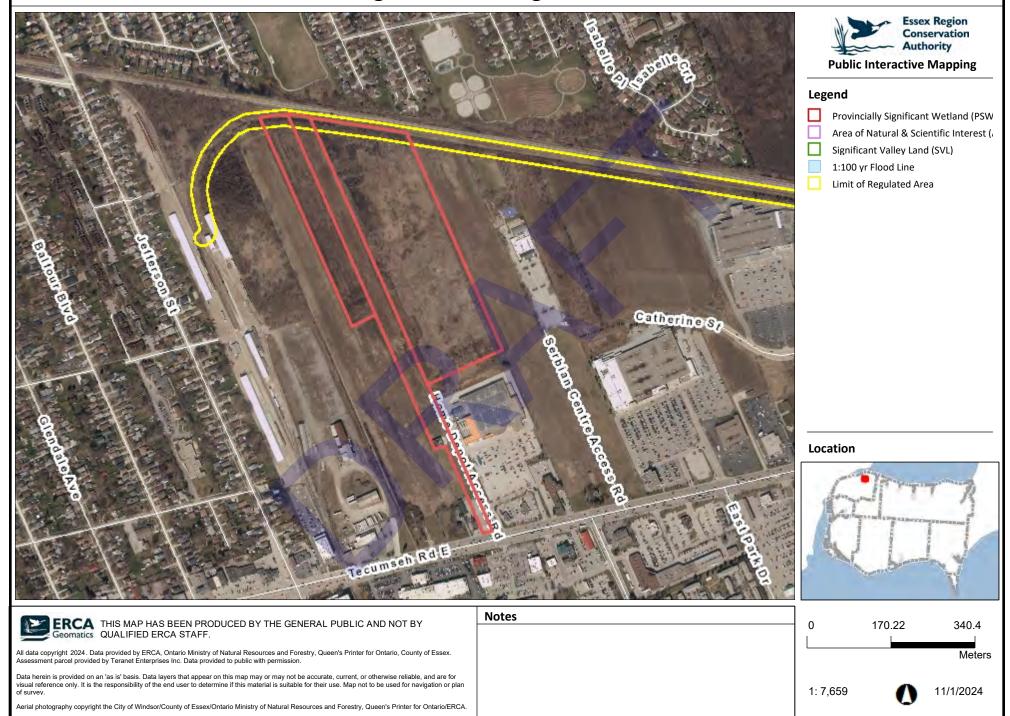
This map should not be relied on as a precise indicator of routes or locations, nor as a guide to navigation. The Ontario Ministry of Natural Resources(OMNR) shall not be liable in any way for the use of, or reliance upon, this map or any information on this map.

© Copyright for Ontario Parcel data is held by King's Printer for Ontario and its licensors and may not be reproduced without permission. THIS IS NOT A PLAN OF SURVEY.

Imagery Copyright Notices: DRAPE © Aéro-Photo (1961) Inc., 2008 - 2009 GTA 2005 / SWOOP 2006 / Simcoe-Muskoka-Dufferin © FirstBase Solutions, 2005 / 2006 / 2008 © King's Printer for Ontario, 2024



### Figure 4: ERCA Regulated Area



### 3.6 FLORA AND VEGETATION COMMUNITIES

### 3.6.1 Ecological Land Classification Vegetation Communities

The Study Area (Subject Property and adjacent lands) contains two anthropogenic areas and three natural vegetation communities (**Figure 5**). These areas are described briefly below.

The <u>Open Disturbed Area</u> occurs along the southern and part of the western property boundaries. European Reed (*Phragmites australis ssp. australis*) has established along the edges and fencerows in varying densities, from mature dense stands to sparse, linear formations. This area has been colonized by a mix of common, non-native invasive species, which are most concentrated along margins inaccessible to equipment and spread more sparsely toward the north. Evidence of recent grading and skid tracks were also observed in this area. **Photo 1** shows an example of this anthropogenic area during field investigations.

The Open Agriculture (OAG) occupies the remaining portions of the Subject Property and includes two distinct sections, a large OAG and a small OAG, differentiated by crop type. The small OAG field appeared to be more recently tilled with a heavier level of recent disturbance shown through the presence of brush piles and upturned roots within the field. There was also a large section of pooling present in the small OAG field. This pooled area did not contain any vegetation. In 2024, the OAG fields were planted with soy. Soy is also planned for the 2025 growing season. At the time of site investigations, both fields had been harvested and tilled, allowing some time for non-native invasive plants to establish in scattered and patchy patterns across each field, with higher plant densities observed in the small OAG. **Photo 2** shows an example of this anthropogenic area during field investigations.

The Fresh - Moist Deciduous Woodland Ecosite (WODM5) extends along the northern property boundary and is distributed across several small polygons. These polygons are predominantly composed of young trees interspersed with occasional canopy veterans. The WODM5 exhibits a semi-closed canopy observing 35% < tree cover < 60% with a cultural legacy. One WODM5 polygon, on the eastern property boundary contains a prominent standing pool of water, bordered by Eastern Cottonwood (Populus deltoides). Several central polygons exhibit vertical cuts along their southern edges, with exposed tree roots visible. These cuts measure approximately 1 to 1.5 meters in height. The remaining polygons exhibit a heterogeneous composition of tree species lacking typical associations. The canopy is primarily dominated by Manitoba Maple (Acer negundo), with occasional to rare occurrences of Eastern Cottonwood, Silver Maple (Acer saccharinum), and Bur Oak (Quercus macrocarpa). The tall shrub layer (2-10 m) is characterized by regenerating young trees, predominantly Green Ash (Fraxinus pennsylvanica), with occasional to rare occurrences of White Elm (Ulmus americana), Hackberry (Celtis occidentalis), and Common Apple (Malus pumila). A total of 26 species were observed in this community, 17 (65%) native species exist, while nine (35%) are classified as non-native. The mean Coefficient of Wetness (CW) for this community is 1.08. This number indicates that there is a slight predominance of upland species present. The mean Coefficient of Conservatism (CC) for this community is 2.08. This number indicates the floristic quality is not sufficient to identify a community of remnant natural quality. The Floristic Quality Index



(FQI) for this community is 10.59 indicating low significance from a natural quality perspective. Disturbance history includes light browse, gaps in the canopy, flooding, tracks and trails, cutting, dumping and invasive species. **Photo 3** shows an example of site conditions as they were during field investigations.

The Fresh - Moist Deciduous Thicket Ecosite (THDM5) surrounds the WODM5 polygons and extends down to the southern edge of the Hawkins Drain. The THDM5 is dominated by a mix of common native and exotic shrub species with shrub cover > 25%; tree cover < 25%; varying from scattered and patchy to continuous. A total of 41 species were observed in this community, 22 (54%) native species exist, while 19 (46%) are classified as non-native. The mean CW for this community is 0.73. This number indicates that there is a slight predominance of upland species present. This number is slightly lower than expected due to the presence of several facultative and obligate wetland species occurring at the interface of this community and the Hawkins Drain (some within the drain bed itself). The mean CC for this community is 1.22. This number indicates the floristic quality is not sufficient to identify a community of remnant natural quality. The FQI for this community is 7.81 indicating low significance from a natural quality perspective. Disturbance history includes light browse, anthropogenic disturbance (CSP Culverts), steep banks and invasive species. **Photo 4** shows an example of site conditions as they were during field investigations.

The Fresh - Moist Mixed Meadow Ecosite (MEMM4) is located on the adjacent lands to the west and along the northern bank of the Hawkins Drain. The MEMM4 is an open herbaceous community with tree and shrub cover < 25%, ranging from scattered and patchy to continuous meadow. The MEMM4 ecosite located on the adjacent lands is a higher-quality mixed meadow characterized by greater native species diversity and the presence of several provincially significant plants. Portions of this MEMM4 polygon exhibit areas of standing, pooled water, with facultative wetland species present; however, their coverage does not exceed 50%. The MEMM4 located along the northern bank of the drain is dominated by invasive species and demonstrates relatively low species diversity in comparison. A total of 48 species were observed in this community, 23 (48%) native species exist, while 25 (52%) are classified as non-native. The mean CW for this community is 1.33. This number indicates that there is a slight predominance of upland species present. The mean CC for this community is 1.04. This number indicates the floristic quality is not sufficient to identify a community of remnant natural quality. The FQI for this community is 10.43 indicating low significance from a natural quality perspective. Disturbance history includes light browse, flooding and invasive species. Photo 5 shows an example of site conditions as they were during field investigations.

All vegetation communities within the Study Area are considered widespread and common in Ontario and are secure globally. **Table 4** presents the vascular plant taxa found on and adjacent to the Subject Property.





Photo 1: Open Disturbed Area, looking southeast.



Photo 2: Large OAG, looking north.





**Photo 3:** Fresh - Moist Deciduous Woodland Ecosite (WODM5), looking northeast.



Photo 4: Fresh - Moist Deciduous Thicket Ecosite (THDM5), looking north.





Photo 5: Fresh - Moist Mixed Meadow Ecosite (MEMM4), looking north.

### 3.6.2 Flora

A total of 115 vascular plant taxa were recorded within the study area (**Table 4**). Of the 115 species identified to a species level, 59 species (51%) are considered native to Ontario while 56 species (49%) are classified as non-native. No plant SAR were observed however, field investigations confirmed the presence of three provincially significant plant species; Missouri Ironweed (*Eupatorium altissimum*) and Stiff Goldenrod (*Solidago rigida*) both with a provincial S-Rank of Vulnerable (S3) and Tall Boneset (*Eupatorium altissimum*) with a provincial S-rank of (S1) Critically Imperiled.

A single individual of Missouri Ironweed was observed along the western edge of the small OAG community, while a single individual of Stiff Goldenrod was identified within the MEMM4 community on the adjacent lands. Additionally, a small patch of Tall Boneset was documented along the western margin of the Open Disturbed Area, with several additional individuals observed within the MEMM4 community on adjacent lands. As the proposed development will not encroach upon the adjacent lands, and protective measures will be implemented for their margins, the Missouri Ironweed, Stiff Goldenrod, and Tall Boneset populations in these areas will remain undisturbed and safeguarded. However, the small patch of Tall Boneset located along the western margin of the Open Disturbed Area will require removal to accommodate the proposed road construction. To mitigate the impact of removing this S1-ranked plant species, seed collection was conducted on December 17<sup>th</sup>, 2024, as agreed upon by City of Windsor staff and Jennifer Neill. These seeds will be utilized to augment plantings within the SWM pond, ensuring the preservation and propagation of this species in the local landscape.



TABLE 4: OBSERVED VASCULAR PLANT LIST

				Status	5
Scientific Name	Common Name	CW1	SARA (SCH. 1) STATUS <sup>2</sup>	SRANK <sup>4</sup>	
Abutilon theophrasti	Velvetleaf	3			SE5
Acalypha rhomboidea	Common Three-seeded Mercury	3			S5
Acer negundo	Manitoba Maple	0			S5
Acer saccharinum	Silver Maple	-3			S5
Acer saccharum	Sugar Maple	3			S5
Alisma subcordatum	Southern Water-plantain	-5			S4?
Alliaria petiolata	Garlic Mustard	0			SE5
Ambrosia artemisiifolia	Common Ragweed	3			S5
Apocynum androsaemifolium	Spreading Dogbane	5			S5
Apocynum cannabinum	Hemp Dogbane	0			S5
Arctium minus	Common Burdock	3			SE5
Asclepias syriaca	Common Milkweed	5			S5
Barbarea vulgaris	Bitter Wintercress	0			SE5
Brassica nigra	Black Mustard	5			SE5
Brassica rapa	Field Mustard	5			SE5
Bromus arvensis	Field Brome	3			SE1
Bromus inermis	Smooth Brome	5			SE5
Butomus umbellatus	Flowering-rush	-5			SE5
Carex crinita	Fringed Sedge	-5			S5
Carex plantaginea	Plantain-leaved Sedge	5			S5
Carex vulpinoidea	Fox Sedge	-5			S5
Celtis occidentalis	Common Hackberry	0			S4
Chenopodium album	Common Lamb's-quarters	3			SE5
Cichorium intybus	Wild Chicory	3			SE5
Cirsium arvense	Canada Thistle	3			SE5
Cornus drummondii	Rough-leaved Dogwood	0			S4
Cornus racemosa	Grey Dogwood	0			S5
Cornus sericea	Red-osier Dogwood	-3			S5
Cyperus esculentus	Perennial Yellow Flatsedge	-3			S5
Dactylis glomerata	Orchard Grass	3			SE5
Daucus carota	Wild Carrot	5			SE5
Dipsacus fullonum	Common Teasel	3	ļ		SE5
Echinochloa crus-galli	Large Barnyard Grass	-3	ļ		SE5
Epilobium hirsutum	Hairy Willowherb	-3			SE5
Epilobium parviflorum	Small-flowered Hairy Willowherb	3	ļ		SE4
Erigeron canadensis	Canada Horseweed	3			S5



TABLE 4: OBSERVED VASCULAR PLANT LIST

1701	E 4: OBSERVED VASCULAR PLANT LIST	-			
				Status	5
Scientific Name	Common Name	CW1	SARA (SCH. 1) STATUS <sup>2</sup> SARO STATUS <sup>3</sup>		
Eupatorium altissimum	Tall Boneset	5			S1
Eupatorium serotinum	Late Boneset	0			SE1
Euthamia graminifolia	Grass-leaved Goldenrod	0			S5
Festuca rubra	Red Fescue	3			S5
Fragaria virginiana	Wild Strawberry	3			S5
Fraxinus americana	White Ash	3			S4
Fraxinus pennsylvanica	Red Ash	-3			S4
Geum aleppicum	Yellow Avens	0			S5
Geum canadense	Canada Avens	0			S5
Geum macrophyllum	Large-leaved Avens	-3			S5
Glechoma hederacea	Ground-ivy	3			SE5
Hibiscus trionum	Flower-of-an-hour	5			SE4
Hypericum perforatum	Common St. John's-wort	5			SE5
Impatiens capensis	Spotted Jewelweed	-3			S5
Juncus compressus	Compressed Rush	-3			SE5
Juncus tenuis	Path Rush	0			S5
Juncus torreyi	Torrey's Rush	-3			S5
Leonurus cardiaca	Common Motherwort	5			SE5
Lepidium densiflorum	Common Peppergrass	3			SE5
Lolium arundinaceum	Tall Ryegrass	3			SE5
Lonicera japonica	Japanese Honeysuckle	3			SE2
Lonicera maackii	Maack's Honeysuckle	5			SE2
Lonicera tatarica	Tatarian Honeysuckle	3			SE5
Lythrum salicaria	Purple Loosestrife	-5			SE5
Malus pumila	Common Apple	5			SE4
Medicago lupulina	Black Medick	3			SE5
Melilotus albus	White Sweet-clover	3			SE5
Mentha spicata	Spearmint	-3			SE4
Oenothera biennis	Common Evening-primrose	3			S5
Panicum dichotomiflorum	Fall Panicgrass	-3			SE5
Parthenocissus quinquefolia	Virginia Creeper	3			S4?
Parthenocissus vitacea	Thicket Creeper	3			S5
Persicaria maculosa	Spotted Lady's-thumb	-3			SE5
Phalaris arundinacea	Reed Canarygrass	-3			S5
Phleum pratense	Common Timothy	3			SE5
Phragmites australis ssp. australis	European Reed	-3			SE5



TABLE 4: OBSERVED VASCULAR PLANT LIST

				Status	5
Scientific Name	Common Name	CW <sup>1</sup>	SARA (SCH. 1) STATUS <sup>2</sup>	SRANK <sup>4</sup>	
Pilosella aurantiaca	Orange Hawkweed	5			SE5
Plantago lanceolata	English Plantain	3			SE5
Populus balsamifera	Balsam Poplar	-3			S5
Populus deltoides	Eastern Cottonwood	0			S5
Prunella vulgaris	Common Self-heal	0			S5
Quercus alba	White Oak	3			S5
Quercus bicolor	Swamp White Oak	-3			S4
Quercus macrocarpa	Bur Oak	3			S5
Ranunculus acris	Common Buttercup	0			SE5
Rhamnus cathartica	European Buckthorn	0			SE5
Rhus typhina	Staghorn Sumac	3			S5
Rosa multiflora	Multiflora Rose	3			SE5
Rosa rubiginosa	Sweetbriar Rose	3			SE4
Rubus idaeus ssp. idaeus	European Red Raspberry	3			SE1
Rubus occidentalis	Black Raspberry	5			S5
Rumex crispus	Curled Dock	0			SE5
Salix euxina	Crack Willow	0			SE
Scirpus atrovirens	Dark-green Bulrush	-5			S5
Scirpus cyperinus	Common Woolly Bulrush	-5			S5
Setaria faberi	Giant Foxtail	3			SE4
Setaria pumila	Yellow Foxtail	0			SE5
Setaria viridis	Green Foxtail	5			SE5
Solanum dulcamara	Bittersweet Nightshade	0			SE5
Solidago altissima	Tall Goldenrod	3			S5
Solidago canadensis	Canada Goldenrod	3			S5
Solidago rigida	Stiff Goldenrod	3			S3
Solidago rugosa	Rough-stemmed Goldenrod	0			S5
Sonchus arvensis	Field Sow-thistle	3			SE5
Symphyotrichum lanceolatum	Panicled Aster	-3			S5
Symphyotrichum lateriflorum	Calico Aster	0			S5
Symphyotrichum novae-angliae	New England Aster	-3			S5
Symphyotrichum pilosum	Old Field Aster	3			S5
Taraxacum officinale	Common Dandelion	3			SE5
Toxicodendron radicans	Poison Ivy	0			S5
Trifolium repens	White Clover	3			SE5
Typha latifolia	Broad-leaved Cattail	-5			S5




**TABLE 4: OBSERVED VASCULAR PLANT LIST** 

				Status	5
Scientific Name	Common Name		SARA (SCH. 1) STATUS <sup>2</sup>	SARO STATUS <sup>3</sup>	SRANK⁴
Ulmus americana	White Elm	-3			S5
Verbascum thapsus	Common Mullein	5			SE5
Verbena hastata	Blue Vervain	-3			S5
Vernonia missurica	Missouri Ironweed				S3?
Vicia cracca	Tufted Vetch	5			SE5
Vitis riparia	Riverbank Grape	0			S5
Xanthium strumarium	Rough Cockleburr	0			S5

<sup>&</sup>lt;sup>1</sup>Coefficient of Wetness (CW): Refer to Section 2.4 for definitions.

<sup>&</sup>lt;sup>4</sup> <u>S-Rank (Provincial)</u>: S1 (Critically Imperiled), S2 (Imperiled), S3 (Vulnerable), S4 (Apparently Secure), S5 (Secure), S#B (Breeding), SNA (Species Not Suitable Target for Conservation Activities)



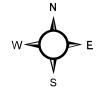
<sup>&</sup>lt;sup>2</sup>Species at Risk Act (SARA) Schedule 1 Status: END (Endangered); THR (Threatened); SC (Special Concern); NAR (Not at Risk)

<sup>&</sup>lt;sup>3</sup> Species at Risk in Ontario (SARO) Status: END (Endangered); THR (Threatened); SC (Special Concern); NAR (Not at Risk)



# Existing Conditions

0 Catherine Street, Windsor



0 0.05 0.1 0.15 0.2

### Legend

Legal Parcel

Tall Boneset (Eupatorium altissimum) - S1

Missouri Ironweed (Vernonia missurica) - S3

Stiff Goldenrod (Solidago rigida) - S3

Chimneystack Crayfish (Fallicambarus fodiens) Burrow - S3

Brushpile, Rock Pile or Uprooted Tree

Hawkins Drain (Class F)

Agricultural Drainage Ditch

Agricultural Drainage Ditt

Pooling/Standng Water

### **CSP Culverts**

Buried (Potential Snake Hibernaculum)

Fuctioning

### ELC

WODM5: Fresh - Moist Deciduous Woodland Ecosite

THDM5: Fresh - Moist Deciduous Thicket Ecosite

MEMM4: Fresh - Moist Mixed Meadow Ecosite

Large OAG: Open Agriculture

Small OAG: Open Agriculture

Open Disturbed Area

Figure No.: 5
Project No.: IES24-211
Scale: 1:3,200
Date: January 8, 2025
Creator: Nicole Wajmer



### 3.7 AQUATIC HABITAT ASSESSMENT

An Aquatic Assessment was conducted along Hawkins Drain to evaluate the current aquatic and ecological conditions in the area. Despite being classified as a Class F Drain, indicative of an intermittent watercourse, significant amounts of slowly flowing water were observed during the December field investigations. The banks of the drain were found to be relatively steep and densely vegetated. Notably, a CN railway runs along the top of the northern bank, while the southern banks are characterized by woodland and thicket features present on the Subject Property. Evidence of erosion at the toe of the slope and riparian areas suggests that the drain is capable of supporting higher flow in different seasons. Additionally, several small headwater drainage features originating from the Subject Property discharge into Hawkins Drain, further contributing to its hydrology. Based on these observations, it is likely that Hawkins Drain can sustain warm water fish species, enhancing its ecological value. **Table 5** summarizes the results of the aquatic assessment and **Figure 6** shows survey points within them.

### 3.7.1 Summary of Outlets on Property and Adjacent Lands

The northern edge of the Subject Property and adjacent land features contain seven existing outlets (Outlets A to G) that are intended to facilitate the flow of water from the Subject Property/adjacent lands into Hawkins Drain (Figure 6). These outlets are described below:

- 1. **Outlet A:** Located west of the property, this outlet consists of a drainage ditch about 0.55m wide, with water flowing northward into Hawkins Drain. The water depth is approximately 5-10cm, and the banks are highly vegetated with woody debris, contributing to high feature roughness. The water flows through rip rap armoring around a pumphouse.
- 2. **Outlet B:** Situated in the middle of the northern edge, this outlet features a 50cm diameter Corrugated Steel Pipe (CSP) culvert. The inlet to the culvert is buried and is non-functional. The outlet is perched about 2m above Hawkins Drain and covered in filter fabric. The area surrounding the culvert outlet is armoured by rip rap. This feature could now function as a potential hibernaculum habitat for snakes.
- 3. **Outlet C:** Located approximately 50m to the east of Outlet B, this outlet is in similar condition to Outlet B, featuring a crushed CSP culvert that is also non-functional. This feature could now function as a potential hibernaculum habitat for snakes.
- 4. **Outlet D:** Approximately 50m east of Outlet C, this outlet shares the same conditions as Outlets B and C—a non-functional CSP culvert. This feature could now function as a potential hibernaculum habitat for snakes.
- 5. **Outlet E:** Approximately 50m east of Outlet D, this outlet shares the same conditions as Outlets B, C and D —a non-functional CSP culvert. This feature could now function as a potential hibernaculum habitat for snakes. A small headwater drainage feature is present at this location that flows around the buried culvert, emptying into Hawkins Drain.
- 6. **Outlet F:** This outlet has a functional CSP culvert about 12m long. A defined headwater drainage feature flows through it, with rip rap armoring at the outlet, which is also perched about 2m above Hawkins Drain.



7. **Outlet G:** Is a manmade agricultural ditch located along the eastern property border. This outlet actively drains water between two agricultural fields into Hawkins Drain, with rip rap lining its outlet. This feature is discussed further in **Section 3.8**.



Picture 6: Hawkins drain, looking east, during December 2024 field investigations.



Picture 7: Hawkins Drain, looking east, during December 2024 field investigations.



TABLE 5: HEADWATER DRAINAGE FEATURE REACH CHARACTERISTICS AND FIELD NOTES

Aquatic Survey Point Name	Type of Waterbody	Mean Depth at Crossover Point (cm)/Wetted Stream Width (m)	Hydraulic Head <sup>1</sup>	Instream Cover <sup>2</sup>	Substrate Type³	Bank Stability <sup>4</sup>	Riparian Vegetation <sup>5</sup>	Notes
1	Stream / Class F Agricultural Drain	18.3 / 2.5	Pools	Dead woody material, macrophytes and garbage	100% Fines	North: Eroding South: Eroding	1.5 – 10m: Meadow (north) Meadow (south) 10 – 30m: Meadow (north) Scrubland (south) 30 – 100m: Lawn (north) Cropped Land (south)	Some erosion on toe of slope and lower bank with some exposed roots. Banks are relatively steep and highly vegetated with >60% cover.
2	Stream / Class F Agricultural Drain	15.8 / 1.6	Pools	Round Rock, living or dead woody material, macrophytes and bank material.	100% Fines	North: Eroding South: Eroding	1.5 – 10m: Meadow (north) Meadow (south) 10 – 30m: Meadow (north) Scrubland (south) 30 – 100m: Lawn (north) Cropped Land (south)	Steep eroding banks that are highly vegetated with >60% cover.
3	Stream / Class F Agricultural Drain	9.7 / 1.7	Pools	Living or dead woody material, macrophytes and bank material.	100% Fines	North: Eroding South: Eroding	1.5 – 10m: Meadow (north) Meadow (south) 10 – 30m: Meadow (north) Scrubland (south) 30 – 100m: Lawn (north) Cropped Land (south)	Large chunks of bank have eroded into stream. Banks are showing less evidence of erosion. Banks are highly vegetated with >60% cover. Garbage in stream includes large plastic debris.
4	Stream / Class F	12.6 / 1.7	Pools	Round Rock, living or dead woody material,	100% Fines	North: Eroding South: Protected	1.5 – 10m: Meadow (north) Meadow (south)	Steep, highly vegetated banks with >60% cover. A buried CSP culvert



TABLE 5: HEADWATER DRAINAGE FEATURE REACH CHARACTERISTICS AND FIELD NOTES

Aquatic Survey Point Name	Type of Waterbody	Mean Depth at Crossover Point (cm)/Wetted Stream Width (m)	Hydraulic Head <sup>1</sup>	Instream Cover <sup>2</sup>	Substrate Type <sup>3</sup>	Bank Stability <sup>4</sup>	Riparian Vegetation <sup>5</sup>	Notes
	Agricultural Drain			macrophytes, bank material and garbage.			10 – 30m: Meadow (north) Scrubland (south) 30 – 100m: Lawn (north) Cropped Land (south)	exits the woodland feature at this point.
5	Stream / Class F Agricultural Drain	14/ 2	Pools	Living or dead woody material, macrophytes, bank material and garbage.	100% Fines	North: Eroding South: Eroding	1.5 – 10m: Meadow (north) Meadow (south) 10 – 30m: Meadow (north) Scrubland (south) 30 – 100m: Lawn (north) Cropped Land (south)	Stream contains many pieces of woody debris and bank material, restricting flow at this point. Steep highly vegetated banks with >60% cover. Garbage along the north bank includes old 2x4 lumber and wooden fence posts. A film on the water surface is present from low flow conditions.
6	Stream / Class F Agricultural Drain	13 / 2.1	Pools	Living or dead woody material, macrophytes, bank material and garbage.	100% Fines	North: Eroding South: Eroding	1.5 – 10m: Meadow (north) Meadow (south) 10 – 30m: Meadow (north) Scrubland (south) 30 – 100m: Lawn (north) Cropped Land (south)	Instream macrophytes are abundant with large patches of flowering rush. Steep, highly vegetated banks with >60% cover. Garbage includes plastic water bottles and other debris.
7	Stream / Class F	15 / 2.2	Pools	Living or dead woody material,	100% Fines	North: Eroding South: Eroding	1.5 – 10m: Meadow (north) Meadow (south)	Instream macrophytes are abundant with large patches of



TABLE 5: HEADWATER DRAINAGE FEATURE REACH CHARACTERISTICS AND FIELD NOTES

Aquatic Survey Point Name	Type of Waterbody	Mean Depth at Crossover Point (cm)/Wetted Stream Width (m)	Hydraulic Head¹	Instream Cover <sup>2</sup>	Substrate Type³	Bank Stability <sup>4</sup>	Riparian Vegetation <sup>5</sup>	Notes
	Agricultural Drain			macrophytes, bank material and garbage.			10 – 30m: Meadow (north) Scrubland (south) 30 – 100m: Lawn (north) Cropped Land (south)	Flowering-rush and Broad-leaved Cattail. Steep, highly vegetated banks with >60% cover. Garbage includes plastic water bottles. North bank is steeper than southern bank.
8	Stream / Class F Agricultural Drain	14 / 2.1	Pools	Living or dead woody material, macrophytes and bank material.	100% Fines	North: Eroding South: Protected	1.5 – 10m: Meadow (north) Meadow (south) 10 – 30m: Meadow (north) Scrubland (south) 30 – 100m: Lawn (north) Cropped Land (south)	Steep, highly vegetated banks with >60% cover. Banks steeper at this location compared to rest of stream (almost 90 degrees). A functioning CSP culvert is located at this point and drains water from a small HDF found on the Subject Property. Macrophytes include Flowering-rush, Southern Waterplantain and Broad-leaved Cattail.
9	Stream / Class F Agricultural Drain	14.2 / 2.1	Pools	Living or dead woody material, macrophytes, and bank material.	100% Fines	North: Eroding South: Protected	1.5 – 10m: Meadow (north) Meadow (south) 10 – 30m: Meadow (north) Scrubland (south) 30 – 100m: Lawn (north)	Steep, highly vegetated banks with >60% cover. A drainage ditch between two agricultural fields actively drains into the stream at



TABLE 5: HEADWATER DRAINAGE FEATURE REACH CHARACTERISTICS AND FIELD NOTES

Aquatic Survey Point Name	e of	Mean Depth at Crossover Point (cm)/Wetted Stream Width (m)	Hydraulic Head¹	Instream Cover <sup>2</sup>	Substrate Type³	Bank Stability <sup>4</sup>	Riparian Vegetation <sup>5</sup>	Notes
							Cropped Land (south)	this point. The outlet of the ditch is armoured by gabion stone.

<sup>&</sup>lt;sup>1</sup> Pools: 0 – 3mm HH; Glides: 4 – 7mm HH, evidence of little turbulence and moderate velocities; Slow Riffles: 8 – 17mm HH, fast velocities; Fast Riffles: >17mm HH, very fast velocities.



<sup>&</sup>lt;sup>2</sup> Flat Rock – longitudinal axis is at least twice as long as the shortest axis; Round Rock – Longitudinal axis is less that twice as long as the shortest axis; Living or Dead Woody Materials - including mats of twigs and shrubs; Macrophytes – Living aquatic and terrestrial non-woody plants; Bank Material - which contain soils (i.e. undercuts and slumped banks or parts of banks which have become dislodged and are now laying in the main channel; Other – Any other type of material not covered by above categories such as tires, refrigerators, cars, etc.

<sup>&</sup>lt;sup>3</sup> Gavia feces – Dense mat of detritus found in deposition areas; Fines (Sand, Silt, Clay) - < 2mm; Gravel – 2 to 100mm; Cobble- 101 to 1000mm; Bedrock - >1000mm

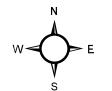
<sup>&</sup>lt;sup>4</sup> **Eroding Bank** – (Steep >45°), erodible materials, undercut by at least 5cm or shows signs of recent slumping and no/little vegetation present; **Vulnerable Bank** – (Steep >45°), erodible materials, shows no recent signs of erosion (e.g undercuts or slumping) and protected by a mat or live vegetation; **Protected Bank** – (Steep>45°), non-erodible materials such as rock boulders or hardened clay, vegetation may or may not be present, includes banks armoured by humans; **Deposition Zone** – (Gentle <45°), generally materials which have been deposited by the river during its flood condition.

<sup>&</sup>lt;sup>5</sup> None – Over 75% of the soil has no vegetation; Lawn – Grasses that are not allowed to reach a mature state due to mowing; Cropped Land – Planted in agricultural crops in most years, plants typically arranged in rows and may be subject to periodic tillage; **Meadow** - < 25% tree/shrub cover and characterized by grasses and forbs; **Scrubland** >25% and <60% trees or shrubs interspersed with grasses and sedges (a transitional area between meadow and forest, with trees generally less than 10cm in diameter at breast height; **Wetland** – Areas that are seasonally or permanently flooded and support vegetation adapted to wet conditions; **Forest** – 60% of the canopy is covered by the crowns of trees.



# Aquatic Assessment

0 Catherine Street, Windsor



### Legend

Legal Parcel

Outlet Locations

Aquatic Survey Point Locations Hawkins Drain (Class F)

Agricultural Drainage Ditch

Headwater Drainage Features (HDF) (Not Assessed)

Pooling/Standng Water

### **CSP Culverts**

Buried (Potential Snake Hibernaculum)



ELC

WODM5: Fresh - Moist Deciduous Woodland Ecosite

THDM5: Fresh - Moist Deciduous Thicket Ecosite

MEMM4: Fresh - Moist Mixed Meadow Ecosite Large OAG: Open Agriculture

Small OAG: Open Agriculture

Open Disturbed Area

Figure No.: 6 Project No.: IES24-211 Scale: 1:3,200 Date: January 9, 2025 Creator: Nicole Wajmer



### 3.8 Headwater Drainage Feature Assessment and Characterization

Reach delineation is a method in which a channel is spatially grouped by characteristics and processes. Consequently, within a specific reach, the attributes, functions, and processes of the channel tend to remain relatively consistent. These reaches can serve as valuable tools for identifying management goals and opportunities for restoration. The determination of reaches is influenced by various factors, such as hydrology, gradient, environmental context, meandering patterns, and the composition of riparian vegetation.

To conduct the assessment the HDF was separated into two main reaches. While smaller HDFs that flowed northward ultimately emptying into Hawkins Drain were observed within the THDM5 and WODM5 communities, they were not formally evaluated as they will be retained and protected through mitigation measures as part of the proposed development. The reach delineation, data point locations, and culverts can be seen in **Figure 6.** Results from the HDF Assessment are summarized in **Table 6**.

### 3.8.1 Reach 1 – Hawkins Drain

Hawkins Drain is a channelized watercourse, classified as a Class F intermittent drain by DFO, typically remains dry for at least three months each year; however, during December 2024 field investigations, it was observed to contain relatively deep flowing water. Multiple outlets along the northern property border facilitate water flow from the THDM5 and WODM5 communities into the drain, yet only the eastern CSP culvert (Outlet F) and Reach B (Agricultural Ditch) are operating effectively, as the inlets to the other drainage culverts have become buried. Although there is some evidence of bank erosion, the area is predominantly covered with dense vegetation, indicating a relatively healthy ecosystem. This drain likely acts as a movement corridor for local wildlife.

### 3.8.2 Reach 2 – Agricultural Ditch

The man-made channelized HDF is a constructed ditch situated between two agricultural fields, designed to facilitate the movement of water and sediment northward into Hawkins Drain. Evidence of past disturbances, including the removal of trees and the clearing of stumps and logs, suggests that the area was actively modified to create this drainage system. At its northern outlet, the drain passes through a THDM5 community and is reinforced with rip rap to prevent erosion. During the December 2024 field investigations, water was observed actively flowing through the feature, following a heavy rain event that had occurred the previous day. This channel not only serves its drainage purpose but also likely transports agricultural chemicals from the adjacent fields into Hawkins Drain.

Vegetation at the end of ditch is dominated by European Reed, Sweetbriar, Panicled Aster, Tall Goldenrod, Reed Canarygrass, Yellow Avens, Grass-Oleaved Goldenrod and Rough-leaved Dogwood.





Photo 8: Hawkins Drain during December 17<sup>th</sup>, 2024, site visit.



**Photo 9:** Agricultural Ditch during October 3<sup>rd</sup>, 2024, site visit.



TABLE 6: HEADWATER DRAINAGE FEATURE REACH CHARACTERISTICS AND FIELD NOTES

Date(s)	Date(s)		)	(u			t4	n <sup>5</sup>	9.		Riparian Vegetation <sup>7</sup>						
and	Nun	(m)	h (m	mm)	)e <sup>2</sup>	ons³	spor	sitio	ness	0 – 1	L.5m	1.5 -	10m	10 – 3	30m		
Assessment Period <sup>1</sup> and Date(s)	Reach ID and Point Number(s)	Reach Length (m)	Bankfull Width (m)	Bankfull Depth (mm)	Feature Type <sup>2</sup>	Flow Conditions <sup>3</sup>	Sediment Transport <sup>4</sup>	Sediment Deposition <sup>5</sup>	Feature Roughness <sup>6</sup>	Left	Right	IJЭT	Right	ц	Right	Field Notes	
17/12/24	Reach A (Hawkins Drain)	1650	12	330	2	4	6	5	2	4	4	4	5	3	2	<ul> <li>While Classified as a Class F, intermittent drain that is dry for at least three months of the year by DFO, the feature contained deep flowing water at the time of field investigations.</li> <li>While several outlets exist along the northern property border to aid the flow of water from the THDM5 and WODM5 communities into the drain, only the most eastern CSP culvert (Outlet F) and Reach B (Agricultural Ditch) are functioning as intended. The inlets to all other drainage culverts have become buried.</li> <li>Banks show some evidence of erosion but are highly vegetated.</li> </ul>	
17/12/24	Reach B (Agricultural Ditch)	495	4.5	100	2	2/4	6	5	4	3	3	3	3	3	3	<ul> <li>Channelized ditch between two agricultural fields</li> <li>Moves water and sediment northward, emptying into Hawkins Drain.</li> <li>Evidence of past cutting and disturbance to remove trees likely to create drain through stumps and logs.</li> <li>Drain passes through THDM5 community at northern outlet.</li> <li>Outlet G into Hawkins Drain is armoured with rip rap.</li> <li>Water actively flowing through feature into Hawkins Drain at the time of field investigations. While spate conditions, a heavy rain event had occurred the previous day.</li> </ul>	

<sup>&</sup>lt;sup>1</sup>Assessment Period and Date(s): Spring Freshet (Late March – mid-April), Late April – May and July – August. More than one field assessment is required in order to assess hydrology.



<sup>2</sup>Feature Type: (1) Defined Natural Channel, (2) Channelized or Constrained, (3) Multi-thread, (4) No Defined Feature, (5) Tiled, (6) Wetland, (7) Swale, (8) Roadside Ditch, (9) Pond Outlet.

<sup>3</sup>Flow Conditions: (1) No Surface Water, (2) Standing Water, (3) Interstitial Flow, (4) Surface Flow Minimal, (5) Surface Flow Substantial. \*If Class 5 is selected provide Flow Measures.

<sup>4</sup>Sediment Transport (Adjacent Lands and/or Valley Feature): (1) None, (2) Rill, (3) Rills/Gulley, (4) Gulley, (5) Tile Outlet Scour, (6) Sheet Erosion, (7) Instream Bank Erosion, (8) Other.

<sup>5</sup>Sediment Deposition: (1) None, (2) Minimal, (3) Moderate, (4) Substantial, (5) Extensive.

<sup>6</sup>Feature Roughness: (1) Minimal, (2) Moderate, (4) High, (4) Extreme.

<sup>7</sup>Riparian Vegetation: (1) None, (2) Lawn, (3) Cropped Land, (4) Meadow, (5) Scrubland, (6) Wetland, (7) Forest



#### 3.8.3 Headwater Drainage Functional Classifications and Management Assessment

It is important to note that the headwaters contained within the Subject Property and adjacent lands were assessed on December 17<sup>th</sup>, 2024, outside of all the recommended assessment periods as identified in the Guidelines. The HDF assessment protocol is limited to field observations and is inherently biased, limiting the scope of observations to a number of external factors such as weather, timing, resources, and land access among other factors. As such, if the headwaters were evaluated within the specified assessment period(s) the feature characteristics and assigned functional classifications have the potential to change and therefore result in different management requirements. The results to date, for the HDFs are presented below in Table 7 and Figure 7.

TABLE 7: SUMMARY OF FOUR STEP FUNCTIONAL CLASSIFICATION AND MANAGEMENT RECOMMENDATIONS

Drainage	STEP 1	STEP 2	STEP 3	STEP 4	Management Recommendation	
Feature Segment	Hydrology	Riparian	Fish Habitat	Terrestrial Habitat		
Reach 1 (Hawkins Drain)	Important Functions	Important Functions	Valued Functions	Contributing Functions	Protection	
Reach 2 (Agricultural Ditch)	Contributing Functions	Limited Functions	Contributing Functions	Limited Functions	Mitigation	

Reach 1 (Hawkins Drain) has important functions for hydrology and riparian habitat. The water is likely present throughout most of the year whether it be flowing or standing surface water. Additionally, the southern bank between 1.5 – 10m is dominated by thicket/scrubland communities. Reach 1 contains a minimum of valued habitat for fish, providing seasonal areas for feeding, cover, refuge and migration. It contains a minimum of contributing functions for terrestrial habitat as it supports a movement corridor that connects upstream and downstream features. As such, the management recommendation for Reach 1 is Protection.

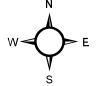
Reach 2 (Agricultural Drain) has contributing functions for hydrology and fish habitat as ephemeral water flow in the spring or after large events transports allochthonous materials downstream to fish-bearing reaches and provides sources of food. Reach 2 has limited functions for riparian and terrestrial habitats as adjacent riparian and terrestrial habitats consist of cropped land. As such, the management recommendation is Mitigation. Refer to **Section 5.3** for mitigation recommendations for the HDFs.





# Headwater Drainage Feature Assessment

0 Catherine Street, Windsor



0.04 0 0.04 0.08 0.12 0.16 Kms

# Legend

Legal Parcel

 $\stackrel{\bigstar}{}$ 

Outlet Locations

**\** 

Aquatic Survey Point Locations

Pooling/Standng Water

Reach 1 Hawkins Drain (Class F) - Protection

Peach 2 - Agricultural Drainage Ditch - Mitigation

Headwater Drainage Features (HDF) (Not Assessed)

### **CSP Culverts**

Buried (Potential Snake Hibernaculum)



Fuctioning

ELC

WODM5: Fresh - Moist Deciduous Woodland Ecosite

THDM5: Fresh - Moist Deciduous Thicket Ecosite

MEMM4: Fresh - Moist Mixed Meadow Ecosite

Large OAG: Open Agriculture

Small OAG: Open Agriculture

Open Disturbed Area

Figure No.: 7
Project No.: IES24-211
Scale: 1:3,200
Date: January 9, 2025
Creator: Nicole Wajmer



#### 3.9 FAUNA AND WILDLIFE HABITAT

A total of eleven wildlife species were identified within the study area or in the adjacent lands field investigations (**Table 8**). These species were identified either through auditory and visual observations or through evidence of occurrence. Of the eleven species identified, there were nine bird species, one mammal species, and one crustacean species.

#### 3.9.1 **Birds**

A total of nine bird species were visually observed or identified through calls during field investigations (**Table 8**). Of the nine species of birds that were observed in the Study Area, five species are protected under the *Migratory Birds Convention Act* (MBCA), which protects and conserves migratory birds and their nests during the breeding bird season.

No SAR birds were detected during field investigations. The proposed development is occurring entirely within the agricultural or disturbed lands within the Subject Property. As such, no tree or shrub removal is required to accommodate the proposed development, and no impacts are expected to breeding birds. The fields will be planted with soy in the 2025 growing season which will not provide suitable nesting habitat for rare grassland birds.

#### 3.9.2 Herpetofauna

#### 3.9.2.1 Amphibians

The Ontario Reptile and Amphibian Atlas (ORAA) provides records of the following amphibian species within the 10 Km X 10 Km survey square that encompasses the proposed study area (square 17LG38):

- American Bullfrog (Lithobates catesbeianus)
- Green Frog (Lithobates Clamitans)
- Northern Leopard Frog (Lithobates Pipiens)
- Spring Peeper (*Pseudacris crucifer*)
- Western Chorus Frog (Pseudacris maculata)
- American Toad (Anaxyrus Americanus)
- Mudpuppy (Necturus maculosus)

No amphibians were observed during field investigations. An intermittent Class F Drain exists along the northern property border. This feature may provide amphibian breeding habitat in the spring as water was present during the December site visit. A large pool of water existed within the recently tilled field on the western side of the property resulting from heavy rainfall events prior to field investigations. This pool of water will likely not provide breeding habitat for amphibians next spring as the field will be planted with crop and actively farmed.



#### *3.9.2.2 Reptiles*

The Ontario Reptile and Amphibian Atlas (ORAA) provides records of the following amphibian species within the 10 Km X 10 Km survey square that encompasses the proposed study area (square 17LG38):

- Blanding's Turtle (*Emydoidea blandingii*)
- Midland Painted Turtle (*Chrysemys picta marginate*)
- Northern Map Turtle (*Graptemys geographica*)
- Red-eared Slider (*Trachemys scripta elegans*)
- Snapping Turtle (Chelydra serpentina)
- Butler's Gartersnake (*Thamnophis butleri*)
- Eastern Foxsnake (Pantherophis vulpinus)
- Eastern Gartersnake (Thamnophis sirtalis sirtalis)
- Dekay's Brownsnake (Storeria dekayi)
- Northern Watersnake (Nerodia sipedon)
- Red-bellied Snake (Storeria occipitomaculata)
- Five-lined Skink (*Plestiodon fasciatus pop. 1*)

Most of the property consisted of agricultural or disturbed lands and do not provide suitable habitat for the reptiles listed by the ORAA. The agricultural drain located along the northern property border contained flowing water at the time of field investigations, which could potentially support the life processes of turtles during certain times of the year.

The railway corridor and meadow located on adjacent lands to the east of the property provide suitable foraging, movement and thermoregulation habitat for SAR snakes. Brush piles that could be used for cover were noted at the northern property limit as well. Additionally, several Digger Crayfish burrows were noted along the margins of the adjacent meadow community. Butler's Gartersnake (END) are known to utilize these burrows for overwintering hibernaculum habitat. Mitigation measures to protect SAR reptiles can be found in **Section 6.1.** 

#### 3.9.3 Mammals

One mammal species was detected during field investigations (**Table 8**). White-tailed Deer is tolerant of anthropogenically disturbed habitats and is considered secure (S5) in the province of Ontario.

#### 3.9.4 Crustaceans

Chimneystack (or digger) Crayfish (*Fallicambarus fodiens*) holes were observed along the western property border adjacent to the meadow (**Table 8; Figure 5**). Chimney crayfish construct burrows which are marked by a chimney of mud pellets left over from construction. Chimney crayfish have a provincial s-rank of Vulnerable (S3).



Statu Protection Location S COSEWIC STATUS<sup>2</sup> SARA SCHEDULE<sup>3</sup> **Subject Property** SARO STATUS<sup>4</sup> Outside Of **Scientific Name Common Name** S-RANK<sup>1</sup> **STATUS BIRDS** Columba livia **Rock Pigeon SNA** Λ Zenaida macroura Mourning Dove **S5** Λ Charadrius vociferus Killdeer S4B Buteo jamaicensis Red-tailed Hawk S5 NAR NAR Yes Λ Colaptes auratus Northern Flicker **S5** Yes Cyanocitta cristata Blue Jay **S5** Corvus brachyrhynchos **American Crow** S5 Sturnus vulgaris **European Starling** SNA Cardinalis cardinalis Northern Cardinal **S5** Λ **MAMMALS** Odocoileus virginianus White-tailed Deer S5 **CRUSTCEANS** Digger Crayfish S3 Creaserinus fodiens

**TABLE 8: OBSERVED WILDLIFE SPECIES** 

# 4.0 IMPACTS, POLICY & ENVIRONMENTAL DESIGNATIONS

# 4.1 ENDANGERED SPECIES ACT (2007)

Ontario's *Endangered Species Act*, 2007 (ESA) came into effect on June 30, 2008 and replaced the former 1971 Act. Under the ESA, species in Ontario are identified as Extirpated, Endangered, Threatened, or of



<sup>&</sup>lt;sup>1</sup>S-Rank (Provincial): **S1** (Critically Imperiled), **S2** (Imperiled), **S3** (Vulnerable), S4 (Apparently Secure), S5 (Secure), S#B (Breeding), SNA (Species Not Suitable Target for Conservation Activities)

<sup>&</sup>lt;sup>2</sup>Committee on the Status of Endangered Wildlife in Canada (COSEWIC): EXP (Extirpated), END (Endangered); THR (Threatened); SC (Special Concern); NAR (Not at Risk); NA (Not Active); DD (Data Deficient)

<sup>&</sup>lt;sup>3</sup> <u>Species at Risk Act (SARA) Schedule 1 Status:</u> E<mark>ND (Endangered); THR (Threatened); SC (Special Concern)</mark>; NAR (Not at Risk)

<sup>&</sup>lt;sup>4</sup> Species at Risk in Ontario (SARO) Status: END (Endangered); THR (Threatened); SC (Special Concern); NAR (Not at Risk)

<sup>&</sup>lt;sup>5</sup> Migratory Birds Convention Act

Special Concern and each species is afforded different levels of protection. The ESA protects species listed as Threatened or Endangered by the Committee on the Status of Species at Risk in Ontario (COSSARO).

Section 9 of the ESA generally prohibits the killing or harming of a Threatened or Endangered species, as well as the destruction of its habitat. Section 10 of the ESA prohibits the damage or destruction of the habitat of all Endangered and Threatened species. A permit from the Ministry of the Environmental Conservation and Parks (MECP) is required under Section 17(2) (c) of the ESA for any works proposed within habitat of a Threatened or Endangered species.

#### 4.1.1 NHIC Species At Risk Records

The NHIC Make-a-Map online application (Square 17LG4183) was investigated to search for records of SAR and species of Conservation Concern within 1 km of the legal parcel. The results of the NHIC Screening can be seen in **Table 9.** 

TABLE 9: SPECIES AT RISK NOTED BY NHIC

TABLE 5. SPECIES AT MISK NOTED BY NITIC										
Scientific Name	Common Name	S-Rank <sup>1</sup>	COSEWIC STATUS <sup>2</sup>	SARO STATUS <sup>3</sup>	Suitable Habitat or Feature	Key Habitats Used by Species <sup>4</sup>	Observed During 2024 Field Surveys			
NHIC 1 Km Search Species										
Midland Painted Turtle	Chrysemys picta marginata	84		SC	No	Fresh shallow waters, with slow moving currents, with soft bottoms, basking sites, and aquatic vegetation. Suitable habitat consists of creeks, marshes, ponds, and the shores of lakes (MNRF, 2014). ESA Protection: N/A.	No			
Snapping Turtle	Chelydra serpentina	84	SC	SC	No	Slow-moving water with a soft mud or sand bottom and abundant vegetation (MNRF, 2014). ESA Protection: N/A.	No			



TABLE 9: SPECIES AT RISK NOTED BY NHIC

Scientific Name	Common Name	S-Rank <sup>1</sup>	COSEWIC STATUS <sup>2</sup>	SARO STATUS <sup>3</sup>	Suitable Habitat or Feature	Key Habitats Used by Species <sup>4</sup>	Observed During 2024 Field Surveys
Climbing Prairie Rose	Rosa setigera	S2S3	ЭS	ЭS	Yes	Grows in early successional habitats around Lake Erie. It colonizes open and disturbed habitats open habitats with moist heavy clay to clay-loam soils such as old fields, abandoned agricultural land, as well as prairie remnants and shrub thickets (MNRF, 2014). ESA Protection: N/A.	No

<sup>&</sup>lt;sup>1</sup>S-Rank (Provincial): S1 (Critically Imperiled), S2 (Imperiled), S3 (Vulnerable), S4 (Apparently Secure), S5 (Secure), S#B (Breeding), SNA (Species Not Suitable Target for Conservation Activities)

# 4.2 CITY OF WINDSOR OFFICIAL PLAN (2023)

Schedule A: Planning Districts and Policy Areas	The property is designated as being within the "Forest Glade" planning district and is within the Forest Glade North Secondary Plan.
Schedule A1: Special Policy Areas	The property <u>is not</u> within a Special Policy Area.
Schedule B: Greenway System	The property is not part of a Greenway System.
Schedule C: Development Constraint Areas	This schedule refers the reader to the "Forest Glade North Secondary Plan."
Schedule C1: Development Constraint Areas Archaeological Potential	Small portion along the southern and northern property borders are within an area of "High Archaeological Potential."
Schedule D: Land Use	The property is designated as a "Business Park" land use.



<sup>&</sup>lt;sup>2</sup>Committee on the Status of Endangered Wildlife in Canada (COSEWIC): EXP (Extirpated), END (Endangered); THR (Threatened); SC (Special Concern); NAR (Not at Risk); NA (Not Active); DD (Data Deficient)

<sup>&</sup>lt;sup>3</sup> Species at Risk in Ontario (SARO) Status: END (Endangered); THR (Threatened); SC (Special Concern); NAR (Not at Risk)

<sup>&</sup>lt;sup>4</sup> Habitat as outlined within MNRF's Species at Risk Website, SARA Registry, or referenced species specific COSEWIC Reports.

Schedule E: City Centre Planning

District

This schedule does not apply to the Subject Property.

**Schedule F: Roads and Bikeways** This schedule <u>does not</u> apply to the Subject Property.

**Schedule F1: Railways**The northern boundary of the Subject Properties abuts a "Rail Corridors"

& Rail Yards."

**Schedule G: Civic Image**This schedule <u>does not</u> apply to the Subject Property.

Schedule H: Baseplan Development

**Phasing** 

This schedule <u>does not</u> apply to the <u>Subject Property</u>.

Schedule J: Urban Structure Plan

This schedule does not apply to the Subject Property.

## 4.3 Forest Glade North Planning Area (2004)

The Forest Grade Northing Planning Area Secondary Plan was added by OPA#40 on 07/12/2004. It provides direction for the development of the Forest Glade North Planning Area, as designated on Schedule A: Planning Districts & Policy Areas in Volume I: The Primary Plan.

Schedule FGN-1: Study Area

The property is within the "Study Area" of the Forest Glade North Planning Area. The Study Area is generally described as the area bound by Tecumseh Road East to the south, Lauzon Parkway to the east, the CN rail line to the north and the rear

Schedule FGN-2: Land Use

property line of the lands fronting Jefferson Boulevard to the west. The property is designated as "Business Park." An extension of Catherine Street is proposed to access the property, which would be a "Class 1 Collector Road." Business Park uses are proposed within the northwestern portion of the Planning Area and are envisioned to consist of office development, light industrial uses and ancillary commercial uses, including restaurants, retail and personal services that serve the needs of the Business Park employees.

Schedule FGN-3: Development Constraints

The property does not contain any Developmental Constraints, but it is within the "300m Zone of Influence" from a rail corridor and rail line. The policies of Volume 1: The Primary Plan shall apply with respect to rail corridor and rail yards. Schedule FGN-3: Development Constraints identifies a 75 metre zone of influence abutting the rail yard, within which proponents of development are required to submit a vibration study. Furthermore, Schedule FGN-3: Development Constraints identifies a 300 metre zone of influence within which proponents of development may be required to submit a noise study.



#### 4.4 THE CITY OF WINDSOR COMPREHENSIVE ZONING BY-LAW 8600

The Subject Property is zoned as Holding Business Park (HMD1.4). In the context of the City of Windsor's Zoning By-Law, a holding symbol (often indicated as "H" or similar) is used to indicate that a particular parcel of land is subject to specific conditions before certain uses or developments can occur. The holding symbol allows the city to withhold the development of the land until those conditions are met. Permitted uses within the Manufacturing District (MD1.4) includes:

- Ambulance Service
- Bakery
- Business Office
- Commercial School
- Food Catering Service
- Food Packaging Facility
- Manufacturing Facility
- Medical Appliance
- Facility Medical Office
- Micro-Brewery
- Professional Studio
- Research and Development Facility
- Any of the following Ancillary Uses:
- Child Care Centre Club
- Convenience Store
- Food Convenience Store

- Food Outlet Drive-through
- Food Outlet Take-out
- Gas Bar
- Health Studio
- Personal Service Shop
- Restaurant
- Restaurant with Drive-through
- Veterinary Office
- Warehouse
- Wholesale Store
- Any of the following Existing Uses:
- Motor Vehicle Dealership
- Sports Facility
- Transport Terminal
- Any use accessory to any of the above uses, including a Retail Store

# 4.5 Provincial Policy Statement (2024)

The Provincial Planning Statement (PPS) is a policy statement issued under the authority of section 3 of the *Planning Act* and came into effect on October 20, 2024. The Provincial Planning Statement applies to all decisions in respect of the exercise of any authority that affects a planning matter made on or after October 20, 2024. In respect of the exercise of any authority that affects a planning matter, section 3 of the *Planning Act* requires that decisions affecting planning matters shall be consistent with policy statements issued under the Act

The provincial policy-led planning system recognizes and addresses the complex inter-relationships among environmental, economic, and social factors in land use planning. The PPS supports a comprehensive, integrated, and long-term approach to planning, and recognizes linkages among policy areas.



Section 4.1 in the PPS (2024) deals with natural heritage resources. These policies are further expanded and described in the Natural Heritage Reference Manual (Sections 5-11) (Ontario Ministry of Natural Resources, 2010).

Section 4.1.1 (Natural Heritage) of the PPS states that natural features and areas be protected for the long term. To achieve this goal Sections 4.1.4, 4.1.5, 4.1.6 and 4.1.7 indicate where development and site alteration shall not be permitted. Specifically, these include Significant Wetlands/Coastal Wetlands, Significant Woodlands, Significant Valleylands, Significant Wildlife Habitat, Significant Areas of Natural and Scientific Interest (ANSI), Fish Habitat, Habitats of Endangered and Threatened Species; except in accordance with provincial and federal requirements. Section 4.1.8 goes onto state: "Development and site alteration shall not be permitted on adjacent lands to the natural heritage features and areas identified in policies 4.1.4, 4.1.5, and 4.1.6 unless the ecological function of the adjacent lands has been evaluated and it has been demonstrated that there will be no negative impacts on the natural features or on their ecological functions."

The following Sections discuss the protected natural features within the Subject Property, in the 120m adjacent lands, as well as any impacts presented by the development proposal. The property does not contain any wetlands, valleylands or ANSIs.

#### 4.5.1 **Significant Woodland**

Woodlands are defined by the PPS as treed areas, woodlots or forested areas and vary in their level of significance at the local, regional and provincial levels. The PPS does not permit development or site alteration in "significant woodlands south and east of the Canadian Shield; ...unless it has been demonstrated that there will be no negative impacts on the natural features or their ecological functions."

According to the Natural Heritage Reference Manual (Section 7.3.1: Recommended Evaluation Criteria for Determining Significant Woodlands):

"Woodlands should be considered significant if:

• Woodlands 2ha in size or larger in a sub-watershed with woodland cover less than 5% of the land.

The watershed in which the property is located has a forest condition grade of "Very Poor" according to the Essex Region Conservation Authority Watershed Report Card 2023 (ERCA, 2023). According to Conservation Ontario's 2011 Guide to Developing Conservation Authority Watershed Report Cards, a grade of "Very Poor" equates to less than 5% forest cover. As such, woodlands 2 ha in size or larger would be considered Significant Woodland.

The Subject Property contains a Fresh - Moist Deciduous Woodland Ecosite (WODM5) that extends along the northern property boundary and is distributed across several small polygons. A total of five WODM5



polygons exist that measure approximately 0.4 ha. As such, the WODM5 would not be considered Significant under the PPS. Additionally, the woodland feature does not contain any interior habitat. While the majority of the proposed development will be outside of the woodland feature, a small encroachment may be required to accommodate the outlet for the SWM pond.

#### 4.5.2 **Significant Wildlife Habitat**

Wildlife habitat is defined by the PPS as areas where plants, animals and other organisms live, and find adequate amounts of food, water, shelter, and space needed to sustain their populations. Specific wildlife habitats of concern may include areas where species concentrate at a vulnerable point in their annual or life cycle; and areas which are important to migratory or non-migratory species. The PPS does not permit development or site alteration in "Significant Wildlife Habitat; unless it has been demonstrated that there will be no negative impacts on the natural features or their ecological functions."

#### 4.5.2.1 Special Concern and Rare Species

Four provincially rare species were noted on the Subject Property including Tall Boneset (S1), Missouri Ironweed (S3), Stiff Goldenrod (S3) and Chimney Crayfish (S3). As per the Significant Wildlife Habitat Criteria Schedules for Ecoregion 7E, all Significant Wildlife Habitat (SWH) is triggered for "All Special Concern and Provincially Rare (S1-S3, SH) plant and animal species." The area of the habitat to the finest ELC scale that protects the habitat form and function is the SWH is protected under SWH. Mitigation measures to protect Chimney Crayfish and Missouri Ironweed can be seen in **Section 5.2.2.** Mitigation measures for Tall Boneset can be seen in **Section 6.1**. Stiff Goldenrod will not be impacted by the proposed development.

#### 4.5.2.2 Terrestrial Crayfish

The habitat of Terrestrial Crayfish including Chimney/Digger Crayfish are only found in southwest Ontario is considered SWH as their habitats are rare. The presence of 1 of more individuals or their chimneys (burrow) in a suitable moist terrestrial site triggers SWH. The proposed development will avoid the burrow of Chimney Crayfish and additional mitigation measures to protect this species can be seen in **Section 6.1**.

#### 4.5.3 **Fish Habitat**

Supporting healthy fish communities positively contributes to the social and economic interests of the province and local communities. Fish Habitat, as per PPS policy 2.1.5, is defined by the Fisheries Act (2013) and means "spawning grounds and nursery, rearing, food supply, and migration areas on which fish depend directly or indirectly in order to carry out their life processes". These habitats are afforded protection, via the policies in sections 2.1.5 and 2.1.6 of the PPS, from development and site alteration except in accordance with other applicable legislations. Adjacent lands are protected from development and site alteration unless they are evaluated to avoid disruption to ecological functions.



The Subject Property does not contain any Fish Habitat as defined by the PPS. Hawkins Drain, a Class F agricultural drain abuts the northern property border. This drain contained a significant amount of water during field investigations and could provide habitat to fish. Mitigation measures to protect Fish Habitat are further discussed in **Section 5.2.1.** 

#### 4.5.4 Significant Habitat of Endangered and Threatened Species

An Endangered or Threatened species is defined by the PPS as a species that is listed or categorized as an "Endangered or Threatened species" on the Ontario Ministry of Natural Resources' Official Species at Risk List, as updated and amended from time to time. The PPS does not permit development and site alteration in "significant habitat of Endangered species and Threatened species."

The Subject Property and adjacent MEMM4 community contain suitable habitat features to support Butler's Gartersnake (END) and Eastern Foxsnake (END). The woodland and thicket communities could function as foraging and movement habitat for SAR snakes. Additionally, the buried CSP culverts found throughout these communities provide potential hibernaculum habitat for snakes. Suitable basking and cover objects were noted within this feature including woody debris and brush piles. Additionally, the edge of the MEMM4 community contained several Chimney Crayfish burrows, a known hibernaculum site for Butler's Garternsnake (Figure 5).

The proposed development will involve the clearing of brush piles and impacts to the WODM5 community to facilitate an outlet of the proposed SWM pond into Hawkins Drain. While snake exclusion fencing is recommended to ensure that SAR snakes do not enter the worksite, consultation with the Ministry of the Environment, Conservation and Parks (MECP) is required to ensure that the project will not contravene the Endangered Species Act. Next steps for SAR reptiles can be seen in **Section 6.2.** 

# 4.6 Conservation Authorities Act (1990)

The Conservation Authorities Act provides the framework to prevent, eliminate and minimize risk to life and property from flood and erosion hazards and encourage the conservation and restoration of natural resources. It empowers Conservation Authorities (CA) to regulate development activities in or adjacent to watercourses and wetlands, which may interfere with their functions.

#### 4.6.1 Ontario Regulation 41/24: Prohibited Activities, Exemptions and Permits (2024)

Section 2(1), (2) and (3) of Ontario Regulation 41/24 states that:

"2. (1) For the purposes of subparagraph 2 iii of subsection 28 (1) of the Act, river or stream valleys include river or stream valleys that have depressional features associated with a river or stream, whether or not they contain a watercourse, the limits of which are determined as follows:



- 1. Where the river or stream valley is apparent and has stable slopes, the valley extends from the stable top of the bank, plus 15 metres, to a similar point on the opposite side.
- 2. Where the river or stream valley is apparent and has unstable slopes, the valley extends from the predicted long term stable slope projected from the existing stable slope or, if the toe of the slope is unstable, from the predicted location of the toe of the slope as a result of stream erosion over a projected 100-year period, plus 15 metres, to a similar point on the opposite side.
- 3. Where the river or stream valley is not apparent, the valley extends,
  - (i) to the furthest of the following distances:
- A. the distance from a point outside the edge of the maximum extent of the flood plain under the applicable flood event standard to a similar point on the opposite side, and
- B. the distance from the predicted meander belt of a watercourse, expanded as required to convey the flood flows under the applicable flood event standard to a similar point on the opposite side, and
  - (ii) an additional 15-metre allowance on each side, except in areas within the jurisdiction of the Niagara Peninsula Conservation Authority.
  - (2) For the purposes of subparagraph 2 iv of subsection 28 (1) of the Act, areas adjacent or close to the shoreline of the Great Lakes-St. Lawrence River System or to inland lakes that may be affected by flooding, erosion or dynamic beach hazards include,
    - (a) the area starting from the furthest offshore extent of the authority's boundary to the furthest of the following distances:
      - (i) the 100-year flood level, plus the appropriate allowance for wave uprush, and, if necessary, for other water-related hazards, including ship-generated waves, ice piling and ice jamming, except in respect of Wanapitei Lake in the Nickel District Conservation Authority, the applicable flood event standard for that lake being the one set out in item 1 of Table 16 of Schedule 1,
      - (ii) the predicted long-term stable slope projected from the existing stable toe of the slope or from the predicted location of the toe of the slope as that location may have shifted as a result of shoreline erosion over a 100-year period, and
      - (iii) where a dynamic beach is associated with the waterfront lands, an allowance of 30 metres inland to accommodate dynamic beach movement, except in the areas within the jurisdictions of the Mattagami Region Conservation Authority, the Nickle District



Conservation Authority and the North Bay-Mattawa Conservation Authority where the allowance is 15 metres inland; and

- (b) the area that is an additional 15 metres allowance inland from the area described in clause (a).
- (3) For the purposes of subparagraph 2 v of subsection 28 (1) of the Act, other areas in which development activities are prohibited are the areas within an authority's area of jurisdiction that are within 30 metres of a wetland."

O. Reg, 41/24 defines and establishes regulated areas where development could be subject to flooding or erosion, or where interference with wetlands and alterations to shorelines and watercourses might have an adverse effect on environmental features. The northern property boundary is within the regulated area of ERCA (**Figure 4**). Under O. Reg. 41/24, any proposed development, interference or alteration to watercourses or wetlands within a regulated area requires a permit from ERCA.

## 4.7 MIGRATORY BIRDS CONVENTION ACT (1994)

According to the Minister of Justice (2017) the Migratory Birds Convention Act (MBCA, 1994) is intended to "implement a convention for the protection and conservation of migratory birds in Canada and the United States" ... "The purpose of this act is to implement the convention by protecting and conserving migratory birds — as populations and individual birds — and their nests" a "migratory bird means a migratory bird referred to in the convention, and includes the sperm, eggs, embryos, tissue cultures and parts of the bird." According to the regulations in subsection 12 (1)(h): 12(1) "the governor in council may make any regulations that the governor in council considers necessary to carry out the purposes and provisions of this act and the convention, including regulations" ... "(h) for prohibiting the killing, capturing, injuring, taking, or disturbing of migratory birds or the damaging, destroying, removing or disturbing of nests" (Minister of Justice 1994, 2017).

Environment and Climate Change Canada administers the requirements under the MBCA. As such, dates and protocol have been recommended below to ensure vegetation removal is undertaken outside of the breeding bird season. Refer to **Section 5.0** of this EIS for more information regarding mitigation measures to avoid impacts breeding birds.

# 5.0 MITIGATION TO AVOID IMPACTS TO NATURAL HERITAGE FEATURES

Mitigation refers to the avoidance or reduction of impacts associated with the proposed works through best practices. When applied correctly, mitigation is intended to reduce the potential for impacts to ensure that the natural heritage features and functions will continue uninhibited by the proposed development. Thus, mitigation would be required to ensure that there is no negative impact, and the development can proceed in conformity with the relevant planning documents and in compliance with



environmental law. The suggested mitigation measures include construction timing, site selection, contaminant and spill management, operation of machinery, buffers for natural features and rare species, and best management practices for construction. The various mitigation measures are further discussed below.

#### **5.1** PROJECT PLANNING

#### **5.1.1 Timing**

Future construction activities for residential development should be timed to respect windows for breeding seasons of birds, wildlife, and the spawning season for fish to protect the individual the lifecycles of animals and the organisms upon which they feed. Schedule work to avoid wet, windy, and rainy periods that may increase erosion and sedimentation. The duration of construction activities should be minimized to reduce potential disturbances to local wildlife.

The proposed development is occurring within the agricultural lands and disturbed area and will not require tree or shrub clearing. However, there is one Balsam Popular tree located behind the existing Home Depot. If removal of this tree is required to accommodate the extension of Catherine Street, it should be removed outside of the breeding bird window (April 1st – August 30th) to avoid destruction of active bird nests protected by the *Migratory Birds Convention Act* (1994).

#### 5.1.2 **Site Selection**

The development envelope has been designed to utilize agricultural lands and lower quality disturbed habitats on the Subject Property. One provincially significant plant, Tall Boneset may require transplanting to ensure that is not impacted by the proposed road extension for Catherine Street (**Section 6.1**).

All other natural habitats and sensitive species/habitat features as shown on **Figure 5** will be retained as part of the proposed development. The removal of natural woody debris, rocks, sand, or other materials from the Subject Property should be kept to a minimum when possible.

#### 5.1.3 Contaminant and Spill Management

Plan activities such that materials such as paint, primers, blasting abrasives, rust solvents, degreasers, grout, poured concrete or other chemicals do not leach into the ground or enter the watercourse. A "spill response plan" should be developed and implemented immediately in the event of a sediment release or spill of a deleterious substance. An emergency spill kit should be kept onsite as well as the appropriate contingency materials to absorb or contain any petroleum products, major/minor spills, and landscaping chemicals and fertilizers that may be accidentally discharged, should be on the site at all times.



#### 5.1.4 **Operation of Machinery**

All machinery should arrive onsite in a clean condition. Wash, refuel and service machinery, and store fuel and other materials for the machinery, in such a way as to prevent any deleterious substances from leaching into the ground or entering the watercourse. Remove all construction materials from site upon project completion.

#### **5.2** Protection Buffers

#### 5.2.1 Fish Habitat Buffer

The PPS recommends that a 30m buffer be provided to Fish Habitat. Maintaining vegetated buffers around Fish Habitat is essential to control erosion, maintain bank stabilization, to provide shade and decrease water temperatures and provide organic deposition for benthic and fish communities. As such a 30m buffer has been applied to Hawkins Drain (Figure 6). The majority of the 30m buffer is naturally vegetated by the woodland (WODM5) and thicket (THDM5) communities. Vegetated buffers comprised of thicket possess intricate root systems that play a fundamental role in stabilizing the banks of nearby water bodies. Additionally, woodlands provide essential shade to aquatic ecosystems, thereby moderating water temperatures. Such shade helps mitigate the adverse effects of excessive solar heating, which can be detrimental to aquatic organisms.

Establishing a 30-meter buffer around this feature is an important protective measure for various reasons. This buffer helps safeguard the WODM5 and THDM5 communities, which is likely to serve as a vital movement corridor for wildlife and provide SAR snake habitat, particularly along the rail line adjoining naturalized areas. Movement corridors are crucial for many species, including snakes, as they provide safe passage between habitats, allowing for the migration, foraging, and mating necessary for genetic diversity and population stability. These corridors not only facilitate movement but also help mitigate the risks of mortality from roadways and other barriers. By protecting and enhancing these ecological pathways, we contribute to the resilience of snake populations and the overall health of the ecosystem.

An encroachment into this buffer will be required to facilitate the proposed outlet of the SWM pond which will utilize the existing agricultural ditch/outlet.

#### 5.2.2 Significant Wildlife Habitat (SWH) Buffer

The establishment of a 5-meter buffer along the adjacent meadow edge is crucial for the conservation of provincially rare species such as the Chimney Crayfish (*Creaserinus fodiens*) and Missouri Ironweed (*Vernonia missurica*), as well as the protection of their associated habitats. Chimney Crayfish burrows serve as essential hibernation sites for the Butler's Gartersnake (*Thamnophis butleri*), a provincially endangered species that relies on this microhabitat for survival during colder months. The buffer zone will not only safeguard these critical ecological features from anthropogenic disturbances but also support the overall biodiversity of the adjacent MEMM3 community. Maintaining this protective strip enhances



habitat connectivity, mitigates edge effects, and safeguards the integrity of the ecological processes necessary for the survival of these rare species, thus contributing to regional conservation efforts.

#### 5.3 HEADWATER DRAINAGE FEATURE MANAGEMENT

#### 5.3.1 Reach 1 – Hawkins Drain

The recommended management for Reach 1 – Hawkins Drain is Protection. As per the CVC and TRCA regulations, the following management activities should be considered:

- Protect and/or enhance the existing feature and its riparian zone corridor, and groundwater discharge or wetland in-situ;
- Maintain hydroperiod;
- Incorporate shallow groundwater and base flow protection techniques such as infiltration treatment;
- Use natural channel design techniques or wetland design to restore and enhance existing habitat features, if necessary; realignment not generally permitted;
- Design and locate the stormwater management system (e.g. extended detention outfalls) are to be designed and located to avoid impacts (i.e. sediment, temperature) to the feature.

While the proposed development will maintain Hawkins Drain, the project proposes to outlet the water from the SWM pond into this feature. It is recommended that SWM design a system that maintains the current thermal and hydrological regime of Hawkins Drain. Mitigation measures to consider in SWM pond design could include:

#### 1. Wetland Creation

- a. Constructed Wetlands: Create a constructed wetland downstream of the pond to further treat stormwater, allowing for sediment settling, nutrient uptake, and pollutant removal.
- b. Buffer Zones: Establish a wetland buffer around the pond to filter runoff before it enters the stream, enhancing water quality and providing habitat.

#### 2. Native Vegetative Plantings

- a. Riparian Buffers: Plant native vegetation along the banks of the pond and the stream to increase bank stability, reduce erosion, and provide shade.
- b. Diverse Plant Species: Use a mix of grasses, shrubs, and trees that are native to the region, as they can provide habitat, improve biodiversity, and enhance soil stability.

#### 3. Erosion Control Practices

- a. Geotextiles and Erosion Control Matting: Use these materials to stabilize soil on the banks until vegetation is established.
- b. Silt Fences and Sediment Basins: Implement silt fences or sediment basins to capture sediment before it can enter the stream.
- 4. Temperature Control Measures



- a. Shade Trees: Plant trees along the pond edges to provide shade, thereby reducing water temperatures and maintaining cooler conditions in the stream.
- b. Floating Vegetation: Introduce floating aquatic plants like water lilies or duckweed to provide shade and reduce water temperatures through evapotranspiration.

#### 5. Water Quality Improvement Techniques

- a. Bioretention Areas: Design bioretention areas near the pond to filter pollutants through soil and vegetation.
- b. Infiltration Trenches: Construct infiltration trenches to allow stormwater to percolate into the ground, reducing runoff and increasing groundwater recharge.

#### 6. Hydrologic Modifications

- a. Controlled Outflow Structures: Implement controlled outflow structures to manage the rate and volume of water leaving the pond, reducing the potential for erosion downstream.
- b. Detention Time: Increase the detention time within the pond to allow for sedimentation and pollutant breakdown.

#### 7. Maintenance Practices

- a. Regular Inspections: Conduct regular inspections of the pond and its surrounding vegetation to identify and address erosion, sediment buildup, or invasive species.
- b. Sediment Removal: Periodically remove accumulated sediment from the pond to maintain its capacity and effectiveness in treating stormwater.

#### 8. Monitoring and Adaptive Management

- a. Water Quality Monitoring: Regularly monitor water quality to assess the effectiveness of the mitigation measures and adjust as necessary.
- b. Adaptive Management Strategies: Be prepared to adapt strategies based on monitoring results and changing conditions.

#### 5.3.2 Reach 2 – Agricultural Ditch

The recommended management for Reach 2 – Agricultural Ditch is Mitigation. As per the CVC and TRCA regulations, the following management activities should be considered:

- Replicate or enhance functions through enhanced lot level conveyance measures, such as well-vegetated swales (herbaceous, shrub and tree material) to mimic online wet vegetation pockets, or replicate through constructed wetland features connected to downstream;
- Replicate on-site flow and outlet flows at the top end of system to maintain feature functions with vegetated swales, bioswales, etc. If catchment drainage has been previously removed due to diversion of stormwater flows, restore lost functions through enhanced lot level controls (i.e. restore original catchment using clean roof drainage);



Replicate functions by lot level conveyance measures (e.g. vegetated swales) connected to the
natural heritage system, as feasible and/or Low Impact Development (LID) stormwater options
(refer to Conservation Authority Water Management Guidelines for details).

The proposed development plans to retain Hawkins Drain. This feature would discharge stormwater from the proposed SWM pond easterly along a riprap lined channel to dissipate energy and reduce erosion. It is recommended that LID stormwater options be included within the design.

#### 5.4 RECOMMENDATIONS TO ENHANCE THE PROPOSED SWM POND

The establishment of the storm water management (SWM) pond in the northern section of the property presents a significant opportunity to enhance the adjacent natural communities, including the WODM5 and THDM5 communities. IES recommends the strategic planting of native trees and shrubs around the SWM pond to promote biodiversity and improve habitat quality for local fauna. Furthermore, relocating the existing brush piles from the Development Area to this newly created habitat would provide essential thermoregulation and cover for snake species. In addition to the brush piles, the incorporation of other snake habitat features are proposed, including strategically placed rocks and nesting boxes, to further enrich this area's ecological complexity. By optimizing the SWM pond and its surroundings in this manner, the project could achieve a net ecological gain, fostering a more resilient and vibrant local ecosystem.

#### 5.5 GOOD HOUSEKEEPING AND CONSTRUCTION PRACTICES

The most critical time for the protection of natural heritage features is during the construction phase. Best management practices should be used to minimize erosion potential before, during and after construction.

- A construction barrier fence and/or a sediment and erosion control fence must be installed before any construction activity is to occur to ensure no harm to the natural system. No work should be completed on the property until consultation with MECP has occurred and mitigation measures including snake exclusion fencing has been approved.
- Soil stockpiles should be established in locations 30m or greater from the hedgerow/agricultural drain and within the silt fencing protecting the natural system. If the stockpiles must be within 30m of the features, they should be protected with sediment fence on the down gradient side of the pile.
- An erosion and sediment control plan should be reviewed by construction crews to ensure protection of the natural heritage and hazard features during construction.
- The grading of the lot should ensure any overland flow is infiltrated to the soil and not directed toward the agricultural drain or hedgerow features on the property by overland flow paths.
- The size of the disturbed area (development envelope) must be limited by minimizing nonessential grading.



- Construction should commence only when all materials required for construction are at hand to minimize the duration of work.
- All equipment maintenance and refueling should be controlled to prevent any discharge of petroleum products.
- Include emergency contacts for a Wildlife Biologist in case of conflict with wildlife during construction: Nicole Wajmer (519) 829-9463 nicole.wajmer@insightenvironmental.ca

#### 6.0 MITIGATION TO AVOID IMPACTS TO SPECIES AT RISK

## 6.1 MITIGATION FOR TALL BONESET (S1)

Tall Boneset (*Eupatorium altissimum*) was observed in the Disturbed Area that is being considered for the extension of Catherine Street. This plant has a provincial S-rank of S1, indicating that it is Critically Imperiled in Ontario. Additionally, the vicinity surrounding the plant is classified as Significant Wildlife Habitat (SWH) under the Provincial Policy Statement (PPS). To mitigate the impact of removing this S1-ranked plant species, seed collection was conducted on December 17<sup>th</sup>, 2024, as agreed upon by City of Windsor staff and Jennifer Neill. These seeds will be utilized to augment plantings within the proposed SWM pond, ensuring the preservation and propagation of this species in the local landscape.

#### 6.2 CONSULTATION WITH MECP FOR SAR SNAKES

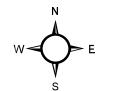
The proposed project entails impact to the WODM5 community on the northeast section of the property to accommodate the proposed SWM pond and outlet into Hawkins Drain. The woodland feature contains habitat features that could support Eastern Foxsnake including foraging, thermoregulation, movement and hibernaculum habitat. Old buried CSP culverts could also be functioning as possible hibernation habitat for snakes. Additionally, Chimney Crayfish burrows were observed along the margins of the western property boundary and are known to provide hibernaculum habitat to Butler's Gartersnake (END). The adjacent MEMM4 community also provides suitable habitat to support the foraging, mating, movement and thermoregulation of Butler's Garter snake. As such, consultation is required with MECP to determine if a permit under the Endangered Species Act is required. Next steps are presented in **Section 7.0** 





# Mitigation and **Buffers**

0 Catherine Street, Windsor



# Legend

Legal Parcel

ELC

- Hawkins Drain (Class F)

Fish Habitat Bufer (30m)

Agricultural Drainage Ditch

Headwater Drainage Feature (HDF)

Pooling/Standng Water

Brushpile, Rock Pile or Uprooted Tree

Tall Boneset (Eupatorium altissimum) - S1

Stiff Goldenrod (Solidago rigida) - S3

Missouri Ironweed (Vernonia missurica) - S3

Chimneystack Crayfish (Fallicambarus fodiens) Burrow - S3

Chimney Crayfish Burrow Buffer (5m)

Snake Exclusion Fencing

**CSP Culverts** 

Buried (Potential Snake Hibernaculum)

Fuctioning

Figure No.: 8
Project No.: IES24-211
Scale: 1:15,000
Date: January 9, 2025
Creator: Nicole Wajmer



# 7.0 NEXT STEPS/REQUIRED CONSULTATION

Before proceeding with the proposed development, it is necessary to consult with Regulatory Authorities to determine if any additional permits are needed. Engaging with these authorities will help ensure that the development complies with all relevant provincial and federal laws and policies. The following documentation will be submitted for review:

- 1. A Request for Review (RFR) Form will be submitted to the Department of Fisheries and Oceans (DFO) for impacts of outletting the stormwater management pond into Hawkins Drains (Fish Habitat).
- 2. An Information Gathering Form (IGF) and an Avoidance Alternative Form (AAF) to the Ministry of Environment, Conservation and Parks to discuss potential impacts to SAR snakes including Butler's Gartersnake (END) and Eastern Foxsnake (END).
- 3. Permit Application to be submitted to the Essex Region Conservation Authority (ERCA) to complete work within the Regulated Area.

#### 8.0 CONCLUDING STATEMENT

Based on the results of this Environmental Evaluation Report the following conclusion and recommendations are presented:

- 1. Insight Environmental Solutions Inc., (IES) was retained by Rock Developments East Windsor Inc., to undertake a Species at Risk (SAR) Impact Assessment for the development of a Costco at the property identified as 0 Catherine Street, Windsor, Essex County, Ontario
- 2. The project proposes to build a Costco and associated parking lot on the southern half of the property. The northern portion of the property measuring 2.6ha will be used for stormwater management (SWM) pond. The remaining 3.1ha located between the proposed Costco and SWM pond will be retained for future commercial use.
- 3. The property contains Significant Wildlife Habitat (SWH) as defined by the Provincial Policy Statement (2024). The property is also adjacent to Hawkins Drain which is considered Fish Habitat.
- 4. The northern property boundary is within a Regulated Area under Ontario Regulation 41/24 administered by the Essex Region Conservation Authority (ERCA).
- 5. Four provincially significant species were detected during field investigations including Tall Boneset (S1), Missouri Ironweed (S3), Stiff Goldenrod (S3) and Chimney Crayfish (S3). These species trigger Significant Wildlife Habitat under the Provincial Policy Statement.
- 6. No provincially or federally listed Species at Risk (SAR) were identified during field investigations. However, the property contains suitable habitat features to support Eastern Foxsnake (END) and Butler's Gartersnake (END).



- 7. The property is designated as Business Park in the City of Windsor Official Plan (OP). There is a Holding designation on the Manufacturing District (MD1.4) under the City of Windsor Comprehensive Zoning By-Law 8600.
- 8. The suggested mitigation measures include construction timing, site selection, contaminant and spill management, operation of machinery, buffers for natural features and rare species, and best management practices for construction. Mitigation/permits for SAR is also required.
- 9. Next steps include consulting with DFO, MECP and ERCA to attain any necessary permits to support the proposed development.
- 10. Development or Site Alteration should not occur until all proper environmental consultation has been completed and required permits are in place.

#### 9.0 CLOSURE

Insight Environmental Solutions Inc. trusts that the material presented in this report will satisfy the requirements to move forward with the proposed activities. The data and conclusions contained in this letter are based upon work performed by qualified professionals in accordance with accepted scientific methods and protocols. The information should be interpreted and implemented only in relation to the specific project as identified. This report was prepared for Rock Developments East Windsor Inc., and the undersigned accepts no responsibility for future use by other parties.

We thank you for the opportunity to be part of this project and should you have any questions, please do not hesitate to contact us.

**Insight Environmental Solutions Inc.** 

Nicole Wajmer
Insight Environmental Solutions Inc.

Principal Wildlife Biologist

https://www.insightenvironmental.ca/
nicole.wajmer@insightenvironmental.ca
(519) 829-9463

Jennifer Neill Insight Environmental Solutions Inc.

Principal Ecologist

ISA Certified Arborist (ON-2752A)

https://www.insightenvironmental.ca/
jennifer.neill@insightenvironmental.ca

(647) 962-9225



#### **10.0 REFERENCES**

- Bird Studies Canada. 2001. Ontario Breeding Bird Atlas: Guide for Participants. 45 pp.
- Canada Justice Laws Website. 2015. *Migratory Birds Convention Act, 1994. S.C. 1994, c.22.* From: http://laws-lois.justice.gc.ca/eng/acts/M-7.01/
- Conservation Ontario. 2011. *Guide to Developing Conservation Authority Watershed Report Cards.* From: <a href="https://conservationsudbury.ca/images/pdfs/guide\_to\_developing\_conservation\_authority\_waters-hed\_report\_card.pdf">https://conservationsudbury.ca/images/pdfs/guide\_to\_developing\_conservation\_authority\_waters-hed\_report\_card.pdf</a>
- Council of Tree and Landscape Appraisers. 2000. *Guide for plant appraisal (9th ed.) International Society of Arboriculture.* Champaign, IL: Council of Tree and Landscape Appraisers.
- Committee on the status of Endangered Wildlife in Canada (COSEWIC). COSEWIC Assessment and Status Report on the Kentucky Coffee-tree (Gymnocladus dioicus) in Canada. From: https://www.canada.ca/en/environment-climate-change/services/species-risk-public-registry/cosewic-assessments-status-reports/kentucky-coffee-tree-2021.html
- Essex Region Conservation Authority. 2018. Essex Region Watershed Report Card 2018. From: <a href="https://essexregionconservation.ca/wp-content/uploads/2022/05/ERCA Watershed Report Card 2018-REM.pdf">https://essexregionconservation.ca/wp-content/uploads/2022/05/ERCA Watershed Report Card 2018-REM.pdf</a>
- Hoffman, D.W, Matthews, B.C., Ontario Agricultural Collage, Wicklund, R. E., and Canada Department of Agriculture. 1964. *Soil Associations of Southern Ontario*. Guelph, ON.
- Lebedyk, D. 2021. *Southern Ontario Floral Inventory Analysis* (SOFIA). Version 3.56. Essex Region Conservation Authority. Essex, ON.
- Lee, H. Ontario Ministry of Natural Resources. 2008. Southern Ontario Ecological Land Classification Vegetation Type List.
- Lee, H.T., W.D. Bakowsky, J. Riley, J. Bowles, M. Puddister, P. Uhlig and S. McMurray. 1998. *Ecological Land Classification for Southern Ontario: First Approximation and Its Application*. Ontario Ministry of Natural Resources, Southcentral Science Section, Science Development and Transfer Branch. SCSS Field Guide FG-02. North Bay, Ontario. 225 pp.



- Ministry of Natural Resources. 2010. *Natural Heritage Reference Manual for Natural Heritage Policies of the Provincial Policy Statement, 2005.* Second Edition.
- Ministry of the Environment, Conservation and Parks. 2018. *Ontario Government Response Statement for Kentucky Coffee-tree*. From: https://www.ontario.ca/page/kentucky-coffee-tree-government-response
  - statement#:~:text=Kentucky%20Coffee%2Dtree%20is%20listed,of%20its%20habitat%20without%2 Oauthorization.

Newmaster, S.G., A. Lehela, P.W.C. Uhlig, S. McMurray and M.J. Oldham. 1998. *Ontario Plant List*. Ontario Ministry of Natural Resources, Ontario Forest Research Institute, Sault St. Marie, Ontario, Forest Research Information Paper No. 123, 550 pp. + appendices.

- Ontario. 2007. *Endangered Species Act, 2007*. S.O. 2007, c. 6 e-Laws.
- Ontario. 2018. *Natural Heritage Information Centre*. From: <a href="https://www.ontario.ca/page/natural-heritage-information-centre">https://www.ontario.ca/page/natural-heritage-information-centre</a>
- Ontario Ministry of Natural Resources and Forestry. 2015. *Make-a-Map: Natural Heritage Areas*. From: <a href="http://www.giscoeapp.lrc.gov.on.ca/web/MNR/NHLUPS/NaturalHeritage/Viewer/Viewer.html/">http://www.giscoeapp.lrc.gov.on.ca/web/MNR/NHLUPS/NaturalHeritage/Viewer/Viewer.html/</a>
- Ontario Ministry of Natural Resources and Forestry. 2013. *Species at Risk Branch Best Practices Technical Note: Reptile and Amphibian Exclusion Fencing*. From: <a href="https://www.ontario.ca/page/reptile-and-amphibian-exclusion-fencing">https://www.ontario.ca/page/reptile-and-amphibian-exclusion-fencing</a>
- Ontario Ministry of Agriculture, Food and Rural Affairs. 2018. *AgMaps*. From: <a href="https://www.gisapplication.lrc.gov.on.ca/AIA/Index.html?viewer=AIA.AIA&locale=en-US">https://www.gisapplication.lrc.gov.on.ca/AIA/Index.html?viewer=AIA.AIA&locale=en-US</a>
- Ontario Ministry of Municipal Affairs and Housing. 1990. *Planning Act*. From: http://www.mah.gov.on.ca/Page1760.aspx
- Ontario Ministry of Municipal Affairs and Housing. 2020. *Provincial Policy Statement*. From: <a href="http://www.mah.gov.on.ca/Page10679.aspx">http://www.mah.gov.on.ca/Page10679.aspx</a>
- Ontario Ministry of Natural Resources. 2000. Significant Wildlife Habitat Technical Guide. From: <a href="https://docs.ontario.ca/documents/3620/significant-wildlife-habitat-technical-guide.pdf">https://docs.ontario.ca/documents/3620/significant-wildlife-habitat-technical-guide.pdf</a>
- Ontario Nature. 2017. *Ontario Reptile and Amphibian Atlas: Reptiles and Amphibians of Ontario*. <u>From:</u> <a href="http://www.ontarionature.org/protect/species/herpetofaunal\_atlas">http://www.ontarionature.org/protect/species/herpetofaunal\_atlas</a>







# APPENDIX A: NAME AND QUALIFICATIONS OF RETAINED CONSULTANT



#### Wildlife Biologist – Nicole Wajmer, Hon. B.Sc., M.Sc.

Nicole is a wildlife biologist, GIS technician and managing partner of Insight Environmental Solutions Inc. She completed the Wildlife Biology undergraduate and Integrative Biology graduate program at the University of Guelph and learned Geomatic Information Systems at Fanshaw Collage. Nicole has a wide range of aquatic and terrestrial experiences from her time working in various sectors of biology including industry, government, and academia. She has strong interests in conservation biology and has been involved in recovery programs for the Endangered Northern Spotted Owl and Eastern Loggerhead Shrike. She has successfully completed certifications for First Aid and CPR, ACUC Dive Master, Ontario Benthos Biomonitoring, Backpack 2 Electrofishing, Ontario Stream Assessment Protocol, Ontario Fish Identification, the Department of Fisheries and Oceans Freshwater Mussel Identification Course, Instream Fish Habitat Restoration Techniques, Butternut Health Expert Workshop and the Ontario Reptile and Amphibian Survey Course. She has completed the Combined Field Survey Training Workshop with Bat Survey Solutions to learn contact and non-contact survey techniques for studying bats, including capture methods, bat removal and handling skills, in-field species identification metrics, and non-contact survey methods, using various tools such as photo, video, and audio recordings, and full-spectrum bat detectors, conducted at prime field locations with ongoing long-term bat surveys. Nicole has contributed to a wide range of environmental and restoration projects throughout Ontario including Species at Risk (SAR) Assessments, Environmental Impact Studies (EIS), Natural Heritage Evaluations (NHE), Environmental Impact Assessments (EIA) as well as Land Management and Aquatic Restoration Plans.

#### Ecologist – Jennifer Neill, BFA, Dip. Env. Technician, ISA Certified Arborist

Jennifer is a senior ecologist and managing partner of Insight Environmental Solutions Inc. She holds an honours graduate from the Environmental Technician - Sampling and Monitoring program at Seneca College, a Bachelor of Fine Arts from the Ontario College of Art and Design (OCAD U) and is currently pursuing a Diploma in Ecological Land Design at Gaia College. Jennifer has managed numerous large and small-scale environmental projects throughout Ontario. Her contributions include, detailed terrestrial and aquatic botanical inventories (native, cultivated, and exotic species), ecological land classification, invasive species management plans, incidental wildlife surveys, benthic macro-invertebrate identification, Ontario plant Species at Risk (SAR) individual identification, SAR habitat evaluation, Environmental Impact Studies (EIS), Natural Heritage Evaluations (NHE), Environmental Impact Assessments (EIA), Oak Ridges Moraine (ORM) Conformity Statements, Arborist Reports, Land Management, Aquatic and Terrestrial Ecological Restoration and/or Compensation Planting Plans. Jen is a certified Arborist under the International Society of Arboriculture (ISA) and is a Butternut Health Expert (BHE). She is also certified under the Ontario Stream Assessment Protocol, Ontario Fish Identification, the Ontario Benthos Biomonitoring Network, RX100 Low Complexity Prescribed Burn Worker, Firesmart 101, the Ontario Wetland Evaluation System, Ecological Land Classification and is an Organic Master Gardener. Jennifer has a strong interest in Botany and the native flora of Ontario and holds a seven-year position on the Board of Directors for Tallgrass Ontario (TgO).

