

Public Information Centre Engagement Summary

April 19, 2023

East Riverside, South Neighbourhood, Windsor, Ontario Banwell & McHugh Mixed Use Developments

Table of Contents

1.0	The Pul	olic Information Centre	1
	1.1	Format	2
	1.2	Attendance	3
2.0	Comments Received		
3.0	Next St	eps	10

Appendices

- A Figure 1.0 Location Map
- B Figure 4.0 Conceptual Development Plan
- C Notice of Resident's Meeting
- D PIC Presentation Boards
- E Resident's Comments
- F Record of Attendance and Location Map



The Public Information Centre

The Public Information Centre (PIC) was held on April 19, 2023 on behalf of our client 1027458 Ontario Inc., by Dillon Consulting Limited in support of proposed mixed use developments located within the South Neighbourhood of the East Riverside Planning Area in the City of Windsor Ontario. The proposed mixed use developments include nine (9) multiple dwelling buildings with a total of 744 units, an office building, and a residential care facility (refer to Appendix A – Figure 1.0 – Location Map).

The proposed mixed use development is broken into three sites (refer to Appendix B – Figure 4.0 – Conceptual Development Plan) which includes the following:

North 'A' Site

1.0

- o Two (2), six (6)-storey multiple dwelling buildings;
- o 156 units proposed; and,
- 227 parking spaces provided.
- North 'B' Site
 - Three (3), six (6)-storey multiple dwelling buildings;
 - o 180 units proposed; and,
 - o 270 parking spaces provided.
- South Site
 - One (1), six (6)- storey multiple dwelling building;
 - One (1), eight (8)-storey multiple dwelling building;
 - Two (2), ten-storey multiple dwellings;
 - o 408 units proposed;
 - o 531 residential parking spaces provided;
 - One (1), two (2)-storey Office Building;
 - o 60 office parking spaces provided;
 - o One (1) Residential Care Facility; and,
 - o 12 Residential Care Facility parking spaces provided.

The proposed mixed use developments require the following development applications:

- Official Plan Amendment to the City of Windsor's Official Plan;
- Official Plan Amendment to the East Riverside Planning Area Secondary Plan; and,
- Zoning By-law Amendment to the City of Windsor Zoning By-law 8600.



The purpose of the Public Information Centre was to provide additional information to residents on the proposed developments, provide information about the planning process, and discuss/collect comments and questions relating to the proposed development.

A copy of the Notice of PIC is provided in Appendix C.

1.1 Format

The Public Information Centre (PIC) was held in-person at the Windsor Family Credit Union (WFCU Centre) in the City of Windsor on April 19th, 2023 from 6:00pm – 8:00pm. The Public Information Centre was conducted in a drop-in format, with presentation boards displaying the following information (refer to Appendix D):

- Introduction Board;
- Welcome Board;
- Figure 1.0 Location Map;
- Figure 2.0 City of Windsor: Official Plan Designations;
- Figure 3.1 City of Windsor: Zoning By-law 8600; North Site 'A' & 'B'
- Figure 3.1 City of Windsor: Zoning By-law 8600; South Site
- Figure 4.0 Conceptual Development Plan Master Plan;
- Figure 5.0 Conceptual Development Plan North Site 'A' & 'B';
- Figure 6.0 Conceptual Development Plan South Site
- Figure 7.0 City of Windsor: East Riverside Major Roads;
- Figure 8.1 Shadow Impact Study March 21, 7:00 AM-10:00 AM;
- Figure 8.2 Shadow Impact Study March 21, 3:00 PM-5:00 PM;
- Figure 9.1 Shadow Impact Study June 21, 6:00 AM-10:00 AM;
- Figure 9.2 Shadow Impact Study June 21, 12:00 PM-6:00 PM;
- Figure 10.1 Shadow Impact Study September 21, 7:00 AM-10:00 AM;
- Figure 10.2 Shadow Impact Study September 21, 12:00 PM-5:00 PM;
- Figure 11.1 Shadow Impact Study December 21, 8:30 AM-11:00 AM;
- Figure 12.2 Shadow Impact Study December 21, 2:00 PM-3:30 PM;

Resident feedback was obtained in the following ways:

- Visiting location map residents were asked to identify with a sticker where they were visiting from in relation to the site;
- Individual discussions conducted throughout the evening between residents and the representatives from Dillon Consulting Limited;
- Comment forms collected in-person at the Public Information Centre, with the option for comments to be mailed or emailed to Dillon Consulting Limited at a later date and accepted up until 11:59pm on May 3, 2023; and



A project specific email address was provided.

Attendance 1.2

There were approximately 150 residents in attendance for the PIC on April 19th, 2023. While a total of approximate 150 residents was observed by Dillon Consulting Limited, it is noted that only one (1) member per household was asked to provide information for sign-in. As such, the total number of residents reflected on the record of attendance is seventy-five (75).

The following table provides locational information of the attendees at the Public Information Centre, based on proximity to the proposed developments.

Attendance	Within 120 Meters	Within 121 Meters – 500 Meters	Beyond 500 metres
Number of Attendees	35	33	7
Percentage of Attendees	47%	44%	9%

A copy of the comments received has been included in Appendix E. A copy of the redacted record of attendance along with the location map identifying where residents were visiting from has been included in this summary as Appendix F.



Comments Received

2.0

A total of seventy-nine (79) comment forms were collected by receipt through in-person drop-box, approximately twenty-two (22) emails, and approximately ten (10) of phone calls were received. Tenants and land owners who responded provided valuable feedback to project staff.

Questions and concerns received during the meeting, through email, and through phone calls have been noted. Responses to the comments received are provided in this engagement summary.

The following table provides an overview of the comments received based on location:

Type of Comment	Within 120 Meters	Within 121 Meters – 500 Meters	No Address Provided
Comment Form	6	3	70
Email	6	3	2
Phone Call	9	1	0
TOTALS	21	7	72

The following table provides an approximate overview of the content of the comments received, broken down by category:

Category	Response Rates
Transportation & Traffic	30 %
Stormwater & Flooding	26 %
Lighting	14 %
Safety & Privacy	13 %
Concept Plan Design	6 %
Land Use Concerns	6 %
Wildlife & Vegetation	3 %
Noise	1 %
Air Quality	1 %

As indicated by the above table, comments received were about transportation / traffic and stormwater and flooding, followed by comments about lighting as well as safety and privacy.



The table below outlines the frequent topics observed through the comments received and the development team's response to each. Land Use planning matters have been considered below. Other comments not related to land use planning principles have been noted.

COMMENTS RECEIVED RESPONSES Wildlife and Vegetation: Wildlife and Vegetation: 1. What about the animals that are A Tree Inventory and Preservation Study (TIPS), reviewing the back there? natural site features present on the subject sites, has been 2. Concern that the natural habits completed as part of the background studies required for the of rabbits, deer, turkey, falcons development. A preliminary screening for Species at Risk (SAR) and pheasants will be destroyed was also carried out as part of the process. and that they will go away; To the north of the proposed developments is the Elizabeth 3. The kids will not be able to enjoy Kishkon Park and east of Banwell Road, along Blue Heron Drive, nature: is the East Riverside Park. These parks are part of the Greenway 4. Green space will be permanently System for future residents (OP 4.2.1.2; OP, Vol. II, Schedule ERremoved; and, 3), providing a network of pedestrian and cycling routes. The 5. Where is the environmental area is well supported by existing open space areas and study on increased housing? greenway infrastructure. Safety and Privacy: Safety and Privacy: 6. Request for a Vinyl Fence to be At present, a 1.8 m (5.9 ft) high, board-on-board fence is the proposed to stop the light and industry standard to provide privacy for existing residential people from cutting through; dwellings that are adjacent to the west lot line of the proposed 7. Wood fence will break down in a developments. few years; The proposed fence is in keeping with the municipal 8. A 10ft vinyl fence is requested to requirements. be proposed instead of wood The proposed fence would limit the light (i.e. from cars entering along the properties east of or existing the proposed parking spaces) on the properties Questa Drive: adjacent to the west lot line of the proposed developments. 9. Concerns about neighborhood Full cut-off lighting is a requirement of Site Plan Control to limit security; site trespass onto adjacent property. 10. Concerns six (6)-storey building Appropriate setbacks and landscaping will be provided to create would infringe on privacy; barriers. 11. A lot of natural trees will be destroyed and will no more provide privacy and enjoyment; and. 12. More people will mean more criminals in the area and increased crimes. Concept Plan Design: Concept Plan Design: 13. Resident concerns over limited Through additional required Approvals processes (i.e. Site Plan proximity of the buildings that Control), options will be considered for optimizing building may affect 'Site Lines'; placement, ensuring an appropriate balance between the 14. A wider buffer is needed proposed density and the existing community.

access to the road network.



Vehicular site lines at intersections will be reviewed to ensure safe

between the homes and the

proposed building;

- 15. Want the building further away from the backyards;
- Concern over limited sunlight into backyards in the summer months;
- 17. Shadows from high-rise buildings are a major concern;
- The lack of sunlight due to the tall buildings in our back yard will impact the heating and cooling bills;
- Concerns over garbage and rat infestation backing into our backyard; and,
- 20. What is the purpose of a 10' clearance from our lot line to the fence (referring to North 'A' Site)?

- The proposed locations of the buildings adhere to the minimum setback requirements of the City of Windsor and provide adequate separation between the properties.
- The proposed conceptual development has been designed to reduce shadow impacts on the existing neighbourhood. A Shadow Impact Study has been completed as part of the background studies required for the development.
- Site Plan Control approval will address the location of garbage storage and disposal.
- A fence is proposed to be located along the property line between the proposed development and existing residential dwellings.

Land Use Concerns:

- 21. How is it possible to build these buildings now because for 20 years one couldn't?
- 22. When we move into this neighborhood, we were told only a commercial plaza is allowed to be built here. How is this changing now?
- 23. North Site 'A' should be a park site, or building of a new retirement home as there is an aging population in the area;
- 24. Concerns over the density proposed;
- 25. Prefer single detached houses or townhouses;
- Prefer a 3 storey building that would help keep property value;
- 27. Prefer 1-storey commercial or park property.
- 28. There are a lot of empty land around Windsor, why not move there?
- 29. This project is zoned for commercial not residential. How is it possible?
- 30. The development seems an oversaturation of the area; and.
- 31. The character of the neighborhood will be changed because of the high density.

Land Use Concerns:

- The proposed development is consistent with the Provincial Policy Statement 2020 (PPS) policies, providing for an appropriate range and mix of housing types and densities in order to meet projected needs of current and future resident (PPS 1.4.1). As well, the proposed development demonstrates a land use pattern which efficiently uses land and resources, and supports active transportation (PPS 1.8.1).
- The proposed development promotes a land use pattern with increased density, introducing a range and mix of residential and commercial uses to the area and encouraging transit-supportive development that minimizes land consumption and servicing costs, as intended by the PPS (1.1.1 (b, e)).
- Both Banwell Road and McHugh Street are classified as a Class II Arterial Roads in the City of Windsor Official Plan (OP) (OP), Vol. II, 2.7.9.12 (e)), where medium and high-density residential developments, as well as mixed use developments are encouraged to be located by the City of Windsor OP (OP, 6.9.2.3 and 7.2.6.18 (c)). The proposed developments are located along Banwell Road which is considered a City Corridor, as per Schedule J Urban Structure Plan in the City of Windsor Official Plan. Higher density land uses, such as the proposed development, are encouraged along City Corridors (OP, 3.3.2.1).
- In July 2022, the City of Windsor adopted Official Plan Amendment No. 159 to provide direction and implement policies regarding intensification within the City. Through this Amendment, changes to land uses and land use policies came into effect that designates the Banwell Road and McHugh Street intersection as a Mixed Use Node.
- A site-specific Official Plan Amendment to the City of Windsor Official Plan is proposed for the Mixed Use Node land use designation to add High Profile residential dwelling units as a



- permitted use. In addition, a site-specific Official Plan Amendment to the East Riverside Planning Area Secondary Plan will also be required to change the Subject Area to the Banwell Road Mixed Use Corridor land use designation with the added permitted use of Community Institutions.
- A Zoning By-law Amendment is proposed to rezone the Subject Area from General Commercial (East Riverside) (CD2.7) with S.20(1)218, General Commercial (East Riverside) (CD2.7), and Manufacturing District 1.4 (MD1.4) with S.20(1)112 to a site specific General Commercial (East Riverside) (CD2.7) with the Addition of "Multiple Dwelling" and "Residential Care Facility" as permitted uses, following site-specific Residential District 3.2 (RD3.2) zone standards, with an increased Main Building Height of 35.0m meters and Landscaped Open Space Yard of 24.5%.
- This application(s) are specific to these properties, other vacant lands in the immediate area are not part of the analysis.
- Site Plan Control approval, which will occur after these approvals, will confirm design elements, landscaping, and architectural features that harmonize with the neighborhood character will be considered.

Transportation & Traffic:

- 32. Concerns about traffic problems already existing in the area and adding many more cars;
- 33. Concerns that there won't be enough parking for 2 cars per unit so people will park on the streets and no room left for resident visitors:
- 34. Concerns over driver and pedestrian's safety;
- 35. Where will people park? Questa drive and Chateau drive is already full of street parking due to newly built residential buildings and raise concerns over street parking;
- 36. Exists onto Banwell is very dangerous now with limited site lines due to fencing and bushes.
- 37. How will traffic safety be maintained as the neighborhoods have a lot of kids playing on the streets?
- 38. What will be the school bus routes?
- 39. Will there be electric vehicle charging stations?

Transportation & Traffic:

- The City is responsible for traffic calming measures. Residents concerned about dangerous driving conditions or pedestrian safety should submit a formal submission to the City through 311
- At present, the City of Windsor's minimum zoning requirement for parking spaces for a Multiple Dwelling (i.e. multi-unit residential building) is 1.25 parking spaces per dwelling unit. A parking rate is provided for each site that is above the required minimum. The proposed parking rates are 1.45 parking spaces per dwelling unit (North 'A' Site), 1.50 parking spaces per dwelling unit (North 'B' Site), and 1.30 parking spaces per dwelling unit (South Site). A total of 1,028 parking spaces are proposed to support the 744 residential units, with an additional 72 parking spaces provided to support the business office and respite home.
- A Traffic Impact Study (TIS) was completed to determine the transportation related impacts of the proposed development, including the determination for potential modifications to infrastructure to accommodate traffic generated by the proposed development.
- Construction Routes are prescribed by the City to ensure there is no undue negative impacts on the surrounding residential areas.
- School bus routes are determined by the local School Boards.
- Through additional required Approvals processes (i.e. Site Plan Control), the inclusion of electric vehicle charging stations to accommodate future residents with electric vehicles will be considered.



- 40. How are trucks allowed on these roads? Delivery vehicles are parking in front of our houses which is unacceptable.
- 41. Where is the pedestrian crosswalk at Firgrove and Banwell?
- 42. Residents strongly suggest a new traffic light at Banwell & Firgrove be installed for pedestrian safety;
- 43. Need stop lights to get our onto Banwell from Leathorne & Firgrove; and,
- 44. Residents suggest a parking permit be required for people to park in front of our houses; and,
- 45. What will happen with the construction traffic?

- A request for a neighbourhood parking permit system should be submitted to 311.
- Specific design details such as: loading spaces, drive aisles, adequate turning radii for fire trucks, delivery and other vehicles are considered during Site Plan Control.
- Specific parking questions / issues about existing residential dwellings / buildings in the area should be forwarded to 311.

Lighting:

46. Concern that lights will be in the backyard and bedrooms of residents.

Lighting:

• Site Plan Control approval requires "full cut-off lighting" ensuring lighting stays within the subject property.

Stormwater / Flooding:

- 47. General concerns about Flooding in the residential homes.
- 48. Can the infrastructure in the area accommodate all these new residents?
- 49. Can the sewer system accommodate these new residents? There are a lot of sewer back-up and flooding, which will in turn increase insurance due to excess claims. The increased residents will increase sewer output;
- 50. The retention pond at Blue Heron has actually overflowed in 2016, along with numerous houses on Kirkland. So, the existing retention pond will definitely not be enough for the proposed development and additional residents. Explain;
- 51. The Site has water pooling and flooding happens every storm.

Stormwater / Flooding:

- A Stormwater Management Report was completed to ensure that the development can be accommodated within the existing system.
- A Functional Servicing Report was completed, evaluating the capacity of existing infrastructure to support the proposed development.
- Parking lots act as retention areas for stormwater. This is a requirement in all multi-residential and commercial developments in Windsor.



How is that being addressed?; and, 52. We would like the berm to stay as it helps with flooding. Noise: 53. The noise in the area will increase due to added cars and people.	 Noise: A Noise and Vibration Assessment was completed regarding the impact of the rail line on the proposed land uses. Noise assessments related to existing residential and proposed residential uses and increase in road noise are not completed.
Air Quality: 54. Air quality will go down with all the new cars and added traffic.	 Air Quality: Air quality related to the increase in vehicular traffic is not studied.
Other: 55. General concern that the value of properties will decrease; 56. The property value of the condos will be higher than the residential houses. 57. Who will maintain the properties and the surrounding areas? 58. Are there adequate schools associated with the new developments? Are the City and schools engaged? 59. Property taxes will go up; 60. Will these be condos or apartment for rent?; and, 61. What income group is coming here?	Other: All concerns related the proposed development have been noted. The purpose of the Public Information Centre was to obtain feedback to determine the best possible use for the site. As the development proceeds, consideration will be taken regarding comments and concerns provided by residents. There are a number of concerns raised that are not land use questions: Tenure (ownership vs rental); Taxes / mill rate; Income level of the existing or future residents; and Property values are not salient in the discussion around land use.
Project Information Concerns: 62. The PIC was unsuccessful and a group discussion is demanded. 63. Preference for more than only the people within 120 m to be notified for future meetings.	 Project Information Concerns: Future public meetings and information about this proposed development will be communicated in the future. In our experience, an Open House Drop-In format is appropriat for this type of approval. The 120m area for notification of the meeting is a requirement

of the Planning Act.

A copy of the provided comments has been included in Appendix E.



3.0 Next Steps

As the project progresses there will be additional opportunities for the surrounding land owners to provide comments and concerns, which is a statutory requirement under the Planning Act. These meetings will offer the public, local residents and interested stakeholders the opportunity to review the project and continue to offer feedback.

May 2023 – 22-5144

Appendix A

Figure 1.0 – Location Map





BANWELL AND McHUGH -MIXED USE DEVELOPMENTS PUBLIC INFORMATION CENTRE

LOCATION MAP FIGURE 1.0



BANWELL AND McHUGH -NORTH 'A' SITE (±1.43ha / 3.54ac)





PROJECT: STATUS: DRAFT DATE: 12/04/2023

File Location: c:\user\s1rr\desktop\1. dillon projects\22-5144 pic figures\addresses\22-5144 & 22-5266 - banwell sites - addresses.dwg
April, 12, 2023 10:00 AM

SOURCE: MAPPMYCITY WINDSOR AERIAL (2021)

MAP/DRAWING INFORMATION
THIS DRAWING IS FOR INFORMATION PURPOSES ONLY. ALL
DIMENSIONS AND BOUNDARY INFORMATION SHOULD BE
VERIFIED BY AN O.L.S PRIOR TO CONSTRUCTION. CREATED BY: RR CHECKED BY: TJO DESIGNED BY: RR

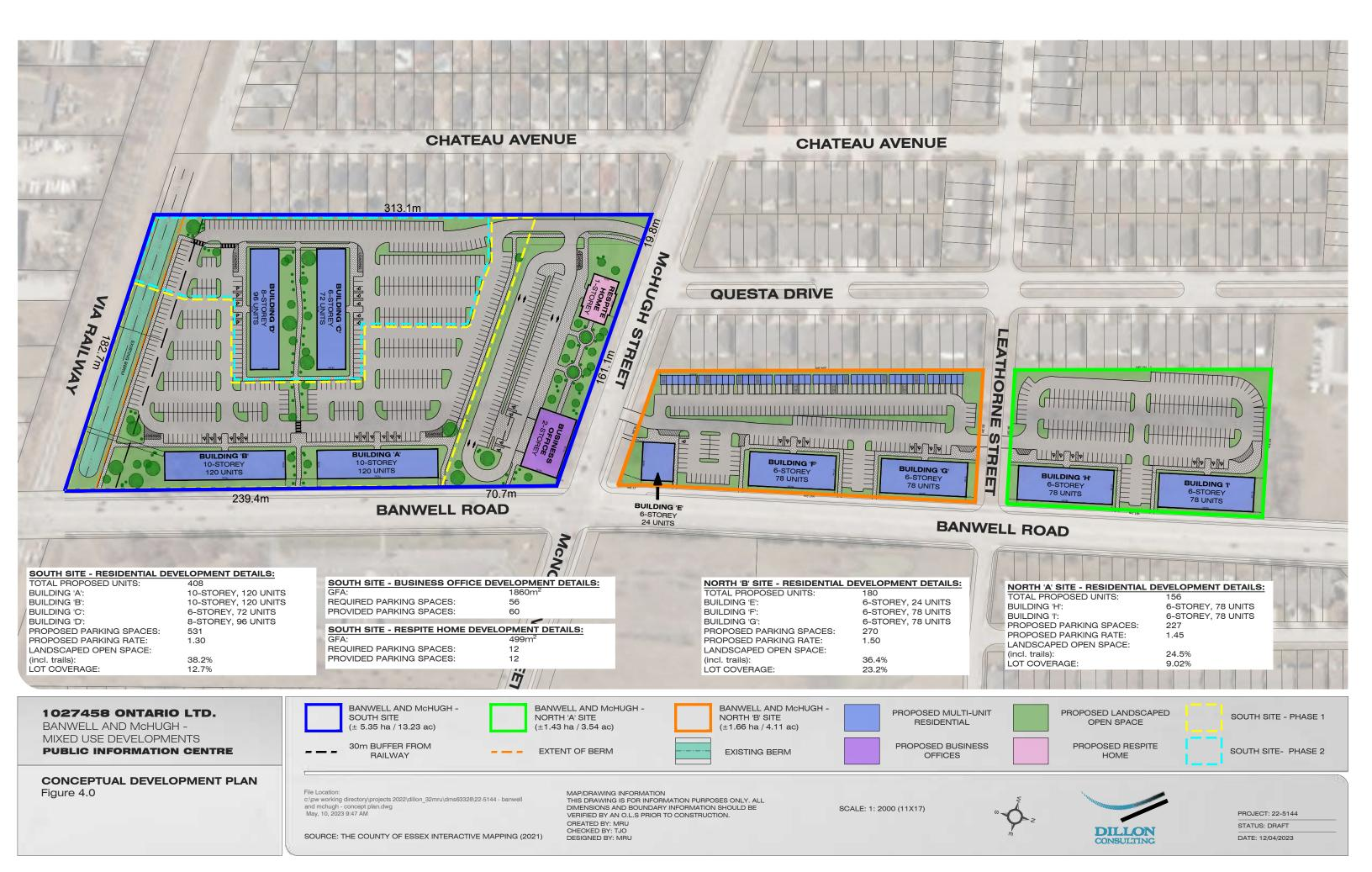
SCALE: N.T.S.



Appendix B

Figure 4.0 – Conceptual Development Plan





Appendix C

Notice of Resident's Meeting



Public Information Centre

Proposed Mixed Use Development Banwell Road and McHugh Street

On behalf of our client, 1027458 Ontario Inc., Dillon Consulting Limited is hosting a Public Information Centre to introduce three (3) proposed mixed use developments located in the South Neighbourhood area of the East Riverside Planning Area in the City of Windsor. During this session, guests will be able to:

- Meet the project team;
- Become informed about the planning process; and
- Discuss comments and questions relating to the proposed developments.

This meeting is the next step in the planning process to permit development of these lands for the proposed:

- **North 'A' Site** Two (2), six (6)-storey multiple dwelling buildings with 156 dwelling units and 227 parking spaces total;
- North 'B' Site Three (3), six (6)-storey multiple dwelling buildings with 180 dwelling units and 270 parking spaces total;
- South Site One (1), six (6)-storey multiple dwelling, one (1), eight (8)-storey multiple dwelling, and two (2), 10-storey multiple dwellings with 408 units and 531 parking spaces total, one (1) two (2)-storey Office Building with associated parking; and one (1) Residential Care Facility with associated parking.

This meeting is being held in advance of a statutory public meeting required under the *Planning Act* to obtain approvals. The City of Windsor will be inviting all residents and landowners within 120 metres of the property limits to additional meetings in the near future.

The Public Information Centre will be a drop-in format with project materials available for viewing and representatives available to chat.

We are looking for your input and comment. Written comments, via mail or email, will be accepted until May 3, 2023.



Public Information Centre Date:

Wednesday, April 19, 2023 *Time:*6:00 pm to 8:00 pm

WFCU Centre – Reception Hall 8787 McHugh Street, N8S 0A1

Location:

Contact:

Theresa O'Neill, Planner
Dillon Consulting Limited
3200 Deziel Drive, Suite 608, Windsor, N8W 5K8
T – 519.438.1288 ext.1286
southneighbourhood@dillon.ca

Application to City of Windsor

Public Information Centre

WE ARE HERE

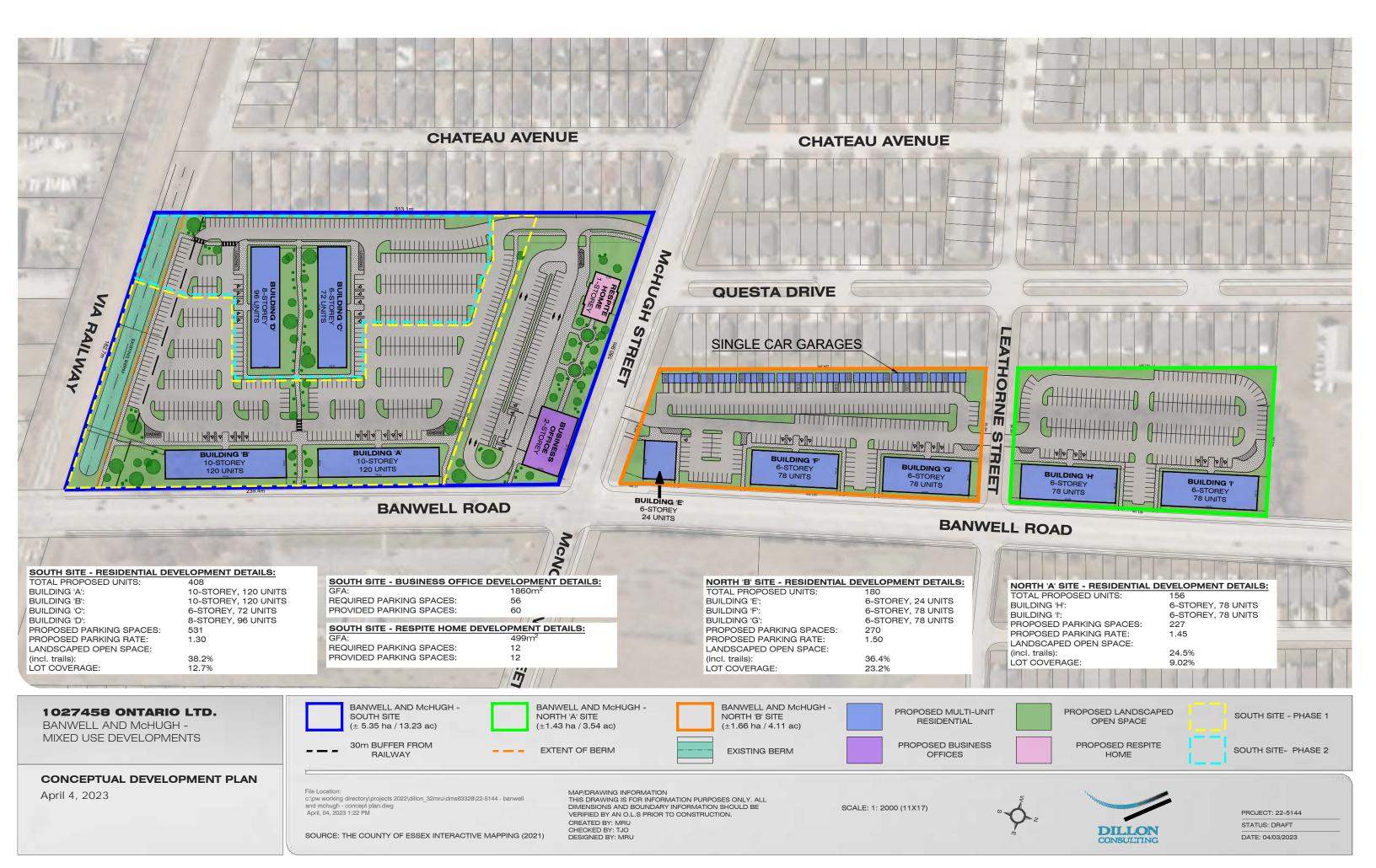
Summary of Resident Comments

Application Review by City of Windsor

Development & Heritage Standing Committee

Council Meeting





Appendix D

PIC Presentation Boards



PUBLIC INFORMATION CENTRE

EAST RIVERSIDE
SOUTH NEIGHBOURHOOD
MIXED USE DEVELOPMENTS

The Public Information Centre is being hosted to introduce and provide information on three (3) proposed mixed-use developments.

The Public Information Centre is being hosted in a "drop-in" format with representatives available to take comments and answer questions.

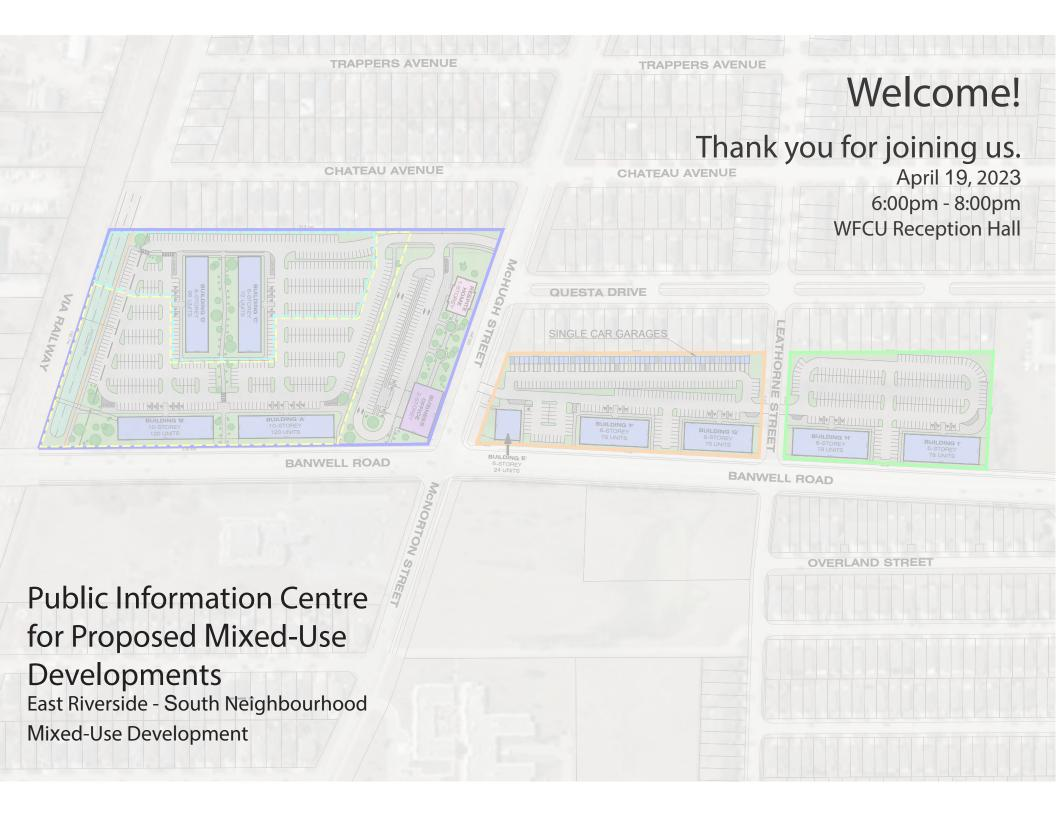
The goals of the Public Information Centre are as follows:

- Provide information on the planning process and development approvals process;
- 2. Provide information on the proposed mixed-use developments;
- 3. Provide details on anticipated timelines;
- 4. Collect comments and feedback from attendees to help guide the proposed developments as they continue through the development process.

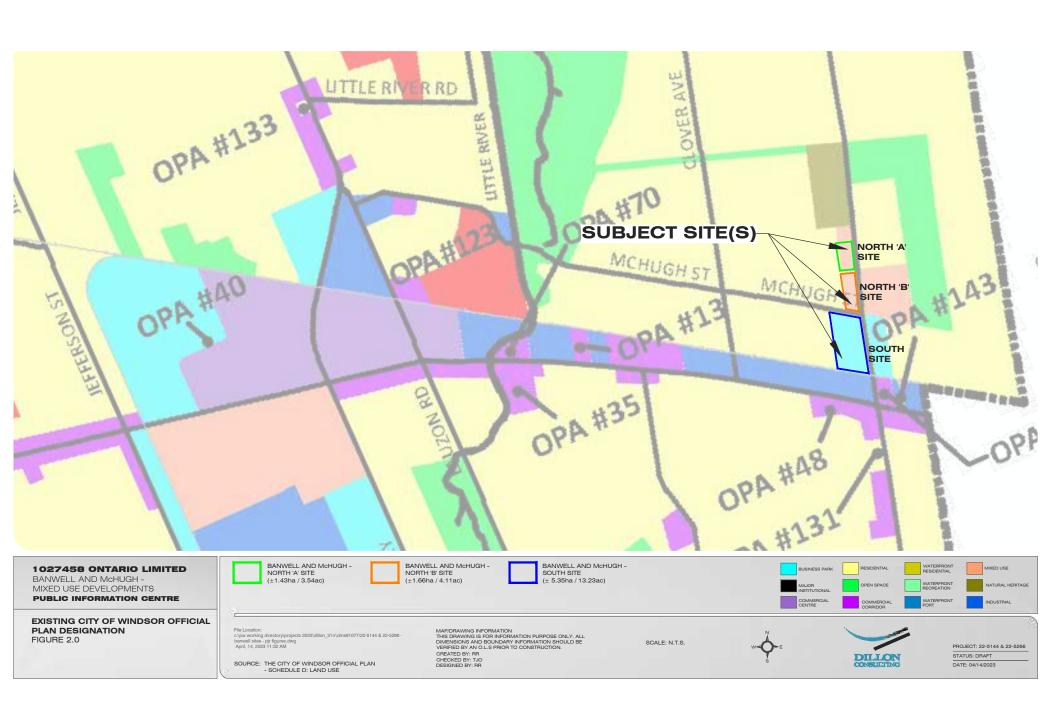
Collecting Feeback:

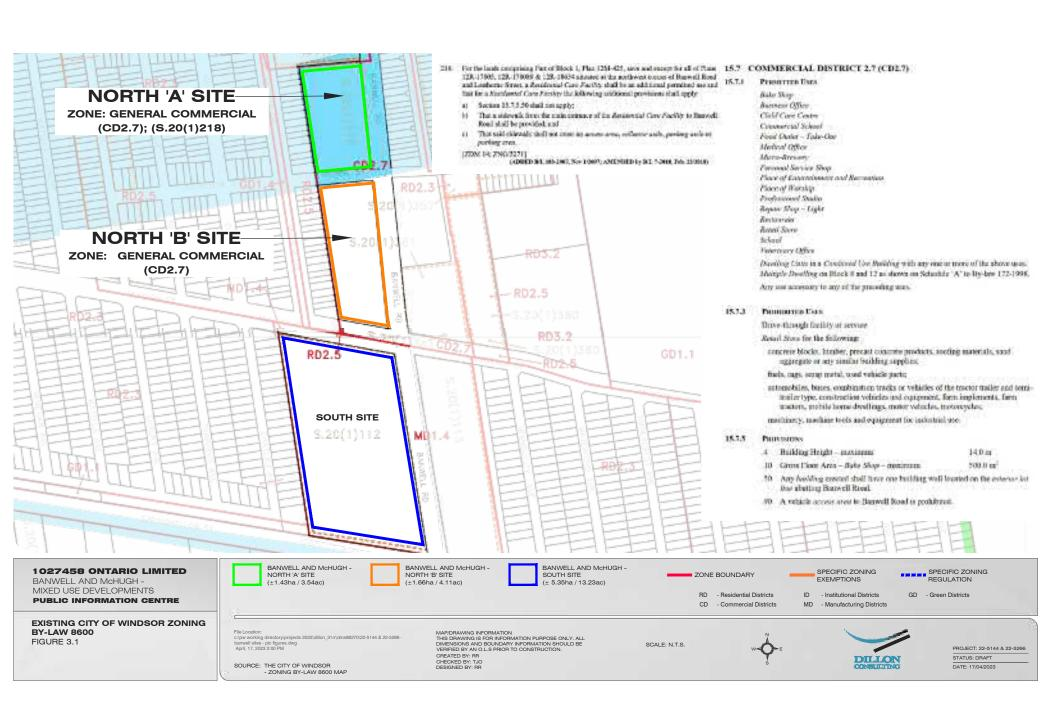
- Comment forms are available for attendees to complete;
- 2. Comments may also be emailed to **southneighbourhoodedillon.ca**;
- 3. All comments will be compiled at the end of the meeting and will be included in a report summarizing the meeting;
- 4. All comments will be accepted until May 3, 2023.

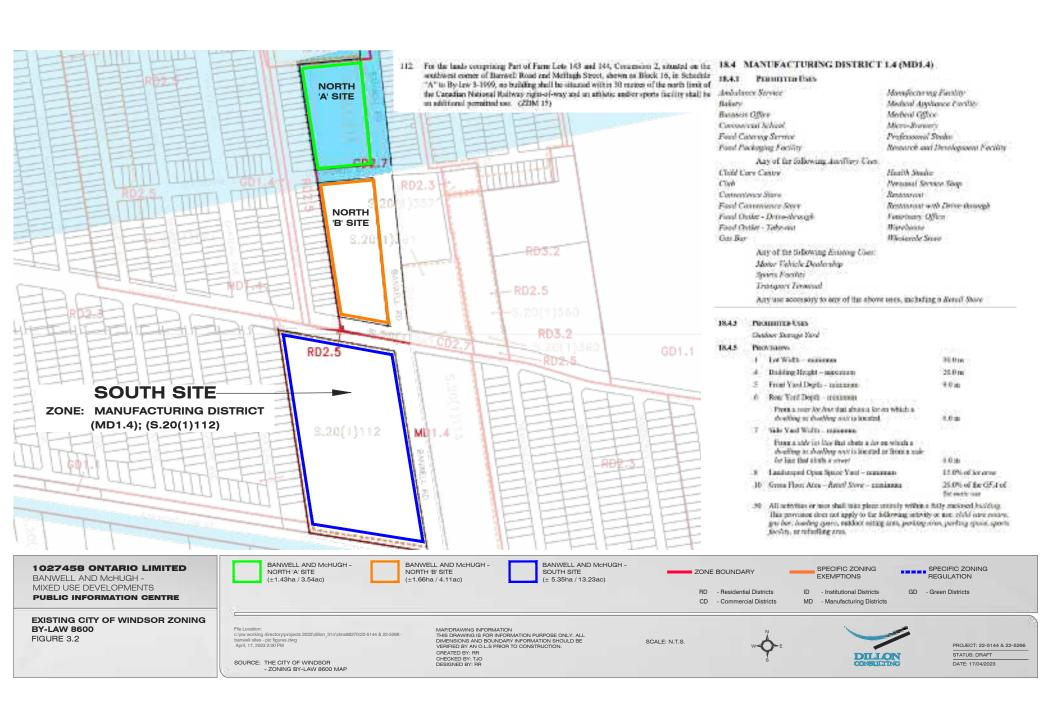


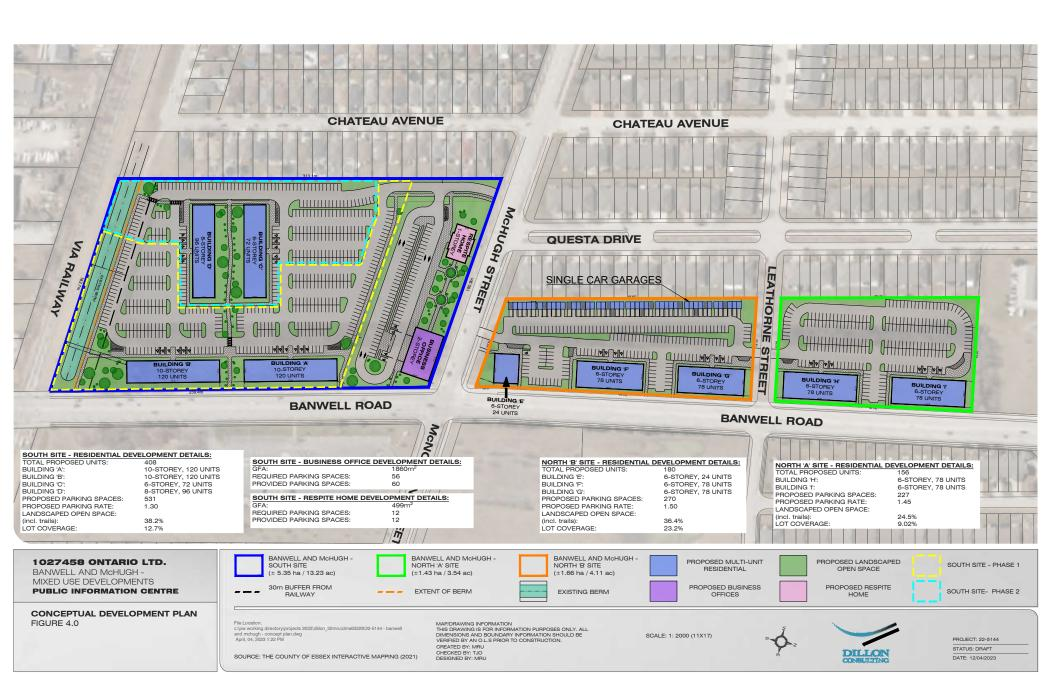


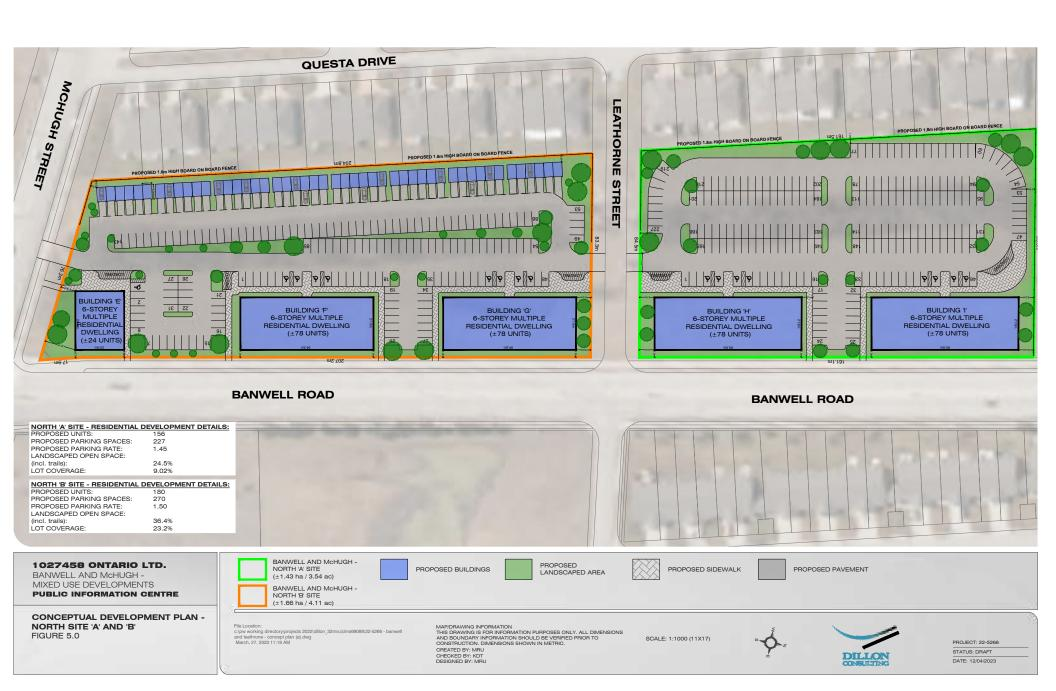


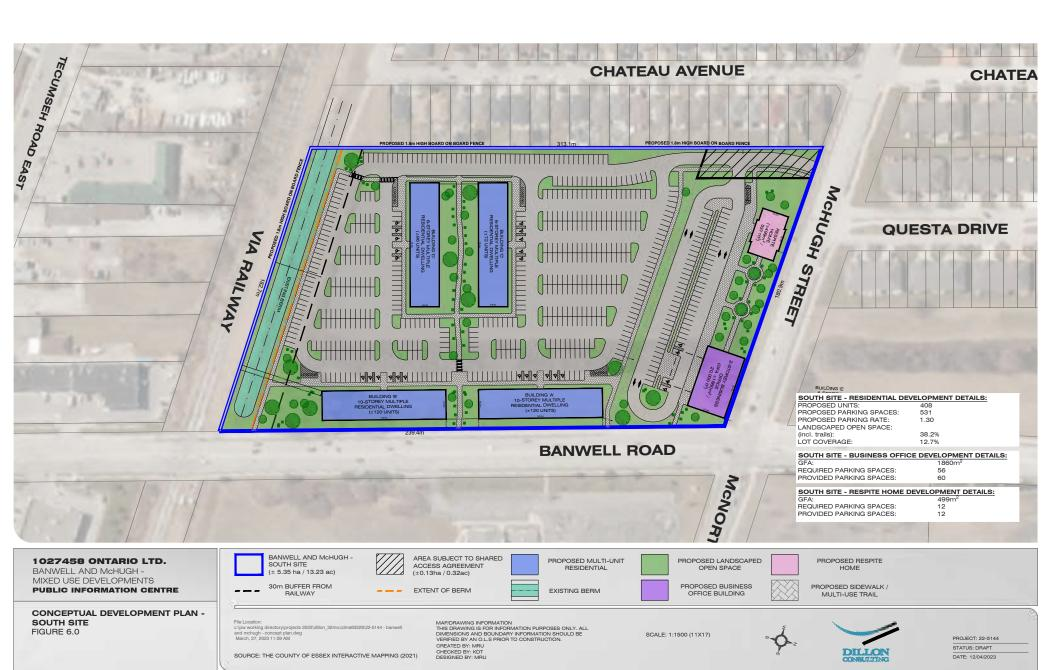


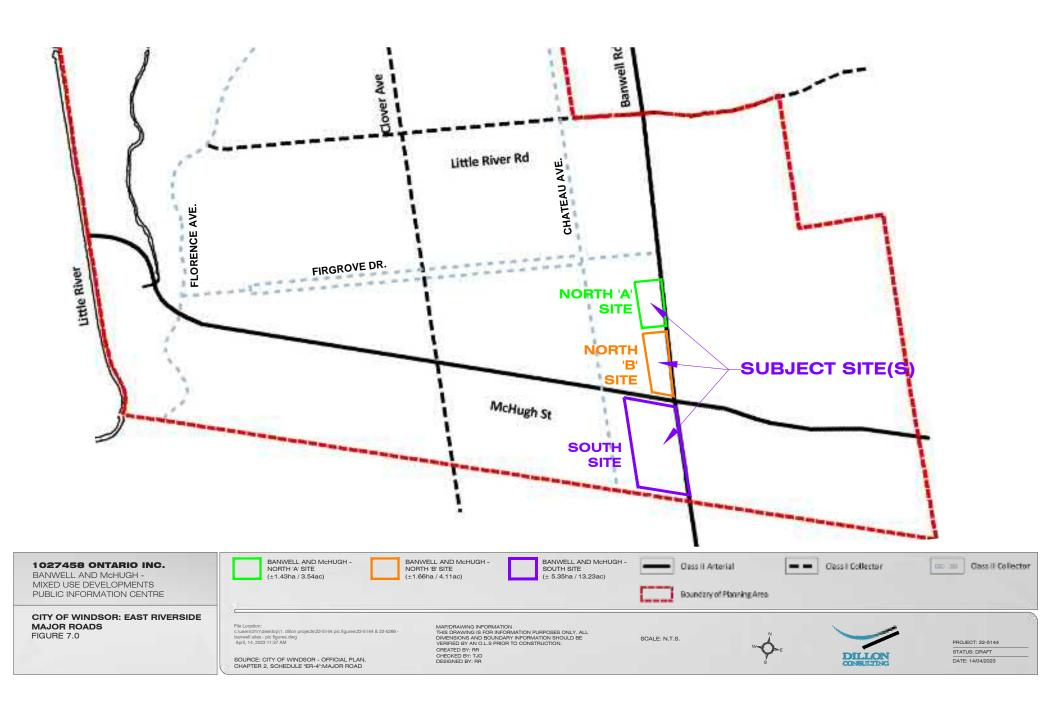


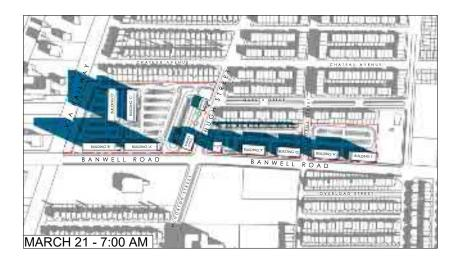




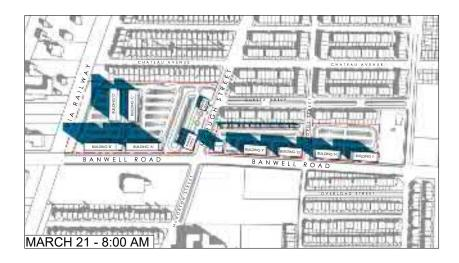














Banwell and McHugh Mixed Used Development PUBLIC INFORMATION CENTRE

SHADOW IMPACT STUDYMARCH 21ST - 7:00 AM - 10:00 AM
FIGURE 8.1

BANWE SOUTH (+ 5.35

BANWELL AND McHUGH -SOUTH SITE (± 5.35 ha / 13.23 ac)



BANWELL AND McHUGH -NORTH 'A' SITE (±1.43 ha / 3.54 ac)



BANWELL AND McHUGH -NORTH 'B' SITE (±1.66 ha / 4.11 ac)



PROPOSED SHADOW



EXISTING SHADOW

ile Location:

"ille Dodator." c(users/31rr/desktop\1. dillon projects\22-5144 shadow studies\22-5144 banwell mchugh -shadow study - figures with titleblock.dwg April. 17, 2023 9:06 AM MAP/DRAWING INFORMATION
THIS DRAWING IS FOR INFORMATION PURPOSES ONLY. ALL DIMENSIONS
AND BOUNDARY INFORMATION SHOULD BE VERIFIED PRIOR TO
CONSTRUCTION. DIMENSIONS SHOWN IN METRIC.
CREATED BY:
RR
CHECKED BY: TRP
BESIGNED BY: RR

SCALE: N.T.S











Banwell and McHugh Mixed Used Development PUBLIC INFORMATION CENTRE

annulanulan tengant

MARCH 21 - 5:00 PM

SHADOW IMPACT STUDY MARCH 21ST - 3:00 PM - 5:00 PM FIGURE 8.2

BANWELL AND McHUGH -SOUTH SITE (± 5.35 ha / 13.23 ac)







PROPOSED SHADOW



EXISTING SHADOW

Tile Location.

Cilusers(311r)/desktop\1. dillon projects\22-5144 shadow studies\22-5144 banwell mchugh -shadow study - figures with titleblock.dwg
April 17. 2023 9:06 AM

MAP/DRAWING INFORMATION
THIS DRAWING IS FOR INFORMATION PURPOSES ONLY, ALL DIMENSIONS
AND BOUNDAY INFORMATION SHOULD SE VERIFIED PRIOR TO
CONSTRUCTION, DIMENSIONS SHOWN IN METRIC.
CREATED BY, RR CHECKED BY: TJO DESIGNED BY: RR

SCALE: N.T.S













Banwell and McHugh Mixed Used Development PUBLIC INFORMATION CENTRE

SHADOW IMPACT STUDYJUNE 21ST - 6:00 AM - 10:00 AM
FIGURE 9.1

BANWELL AND McHUGH -SOUTH SITE (± 5.35 ha / 13.23 ac)

BANWELL AND McHUGH -NORTH 'A' SITE (±1.43 ha / 3.54 ac) BANWELL AND McHUGH -NORTH 'B' SITE (±1.66 ha / 4.11 ac)

PROPOSED SHADOW



EXISTING SHADOW

File Location:

"ille Dodator." c(users/31rr/desktop\1. dillon projects\22-5144 shadow studies\22-5144 banwell mchugh -shadow study - figures with titleblock.dwg April. 17, 2023 9:06 AM MAP/DRAWING INFORMATION
THIS DRAWING IS FOR INFORMATION PURPOSES ONLY, ALL DIMENSIONS
AND BOUNDAY INFORMATION SHOULD BE VERIFIED PRIOR TO
CONSTRUCTION, DIMENSIONS SHOWN IN METRIC.
CREATED BY: RR
CHECKED BY: TAD
DESIGNED BY: RR

SCALE: N.T.S













Banwell and McHugh Mixed Used Development PUBLIC INFORMATION CENTRE

SHADOW IMPACT STUDY JUNE 21ST - 12:00 PM - 6:00 PM FIGURE 9.2

BANWELL AND McHUGH -SOUTH SITE (± 5.35 ha / 13.23 ac)

BANWELL AND McHUGH -NORTH 'A' SITE (±1.43 ha / 3.54 ac)

BANWELL AND McHUGH -NORTH 'B' SITE (±1.66 ha / 4.11 ac)



PROPOSED SHADOW



EXISTING SHADOW

Tile Location.

Cilusers(311r)/desktop\1. dillon projects\22-5144 shadow studies\22-5144 banwell mchugh -shadow study - figures with titleblock.dwg
April 17. 2023 9:06 AM

MAP/DRAWING INFORMATION
THIS DRAWING IS FOR INFORMATION PURPOSES ONLY. ALL DIMENSIONS
AND BOUNDAY INFORMATION SHOULD BE VERIFIED PRIOR TO
CONSTRUCTION, DIMENSIONS SHOWN IN METRIC.
CREATED BY: RIR CHECKED BY: TJO DESIGNED BY: RR

SCALE: N.T.S













Banwell and McHugh Mixed Used Development PUBLIC INFORMATION CENTRE

SHADOW IMPACT STUDY SEPTEMBER 21ST - 7:00 AM - 10:00 AM FIGURE 10.1

SOUTH SITE

BANWELL AND McHUGH -(± 5.35 ha / 13.23 ac)

BANWELL AND McHUGH -NORTH 'A' SITE (±1.43 ha / 3.54 ac)

BANWELL AND McHUGH -NORTH 'B' SITE (±1.66 ha / 4.11 ac)

PROPOSED SHADOW



EXISTING SHADOW

Clusers/31rr/desktop\1. dillon projects\22-5144 shadow studies\22-5144 banwell mchugh -shadow study - figures with titleblock.dwg
April 1.7. 2023 9:06 AM

MAP/DRAWING INFORMATION
THIS DRAWING IS FOR INFORMATION PURPOSES ONLY. ALL DIMENSIONS
AND BOUNDAY INFORMATION SHOULD BE VERIFIED PRIOR TO
CONSTRUCTION, DIMENSIONS SHOWN IN METRIC.
CREATED BY: RIR SCALE: N.T.S

CHECKED BY: TJO DESIGNED BY: RR

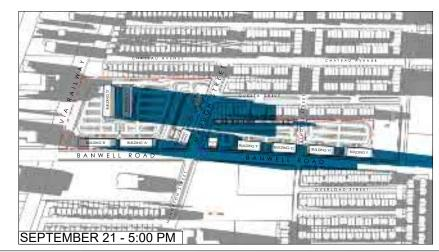












Banwell and McHugh Mixed Used Development PUBLIC INFORMATION CENTRE

FIGURE 10.2

SHADOW IMPACT STUDY SEPTEMBER 21ST - 12:00 PM - 5:00 PM Bi St (+

BANWELL AND McHUGH -SOUTH SITE (± 5.35 ha / 13.23 ac)



BANWELL AND McHUGH -NORTH 'A' SITE (±1.43 ha / 3.54 ac)



BANWELL AND McHUGH -NORTH 'B' SITE (±1.66 ha / 4.11 ac)



PROPOSED SHADOW



EXISTING SHADOW

File Location

Tile Location:

(:\users\31r\)/desktop\1. dillon projects\22-5144 shadow studies\22-5144 banwell mchugh -shadow study - figures with titleblock.dwg

April. 17. 2023 9:06 Abr.

MAP/DRAWING INFORMATION
THIS DRAWING IS FOR INFORMATION PURPOSES ONLY. ALL DIMENSIONS
AND BOUNDARY INFORMATION SHOULD BE VERIFIED PRIOR TO
CONSTRUCTION. DIMENSIONS SHOWN IN METRIC.
OREATED BY.
OREATED BY.
DEBIGNED BY. TRO
BESIGNED BY. FR

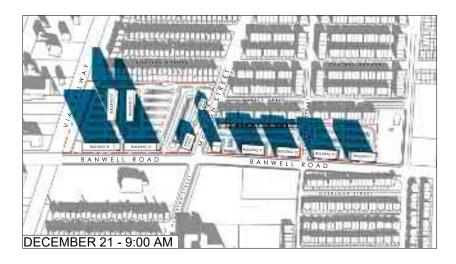
SCALE: N.T.S













1027458 ONTARIO INC.

Banwell and McHugh Mixed Used Development PUBLIC INFORMATION CENTRE

SHADOW IMPACT STUDY DECEMBER 21ST - 8:30 AM - 11:00 AM FIGURE 11.1

BANWELL AND McHUGH -SOUTH SITE (± 5.35 ha / 13.23 ac)

BANWELL AND McHUGH -NORTH 'A' SITE (±1.43 ha / 3.54 ac)

BANWELL AND McHUGH -NORTH 'B' SITE (±1.66 ha / 4.11 ac)



PROPOSED SHADOW



EXISTING SHADOW

Clusers/31rr/desktop\1. dillon projects\22-5144 shadow studies\22-5144 banwell mchugh -shadow study - figures with titleblock.dwg
April 1.7. 2023 9:06 AM

MAP/DRAWING INFORMATION
THIS DRAWING IS FOR INFORMATION PURPOSES ONLY. ALL DIMENSIONS
AND BOUNDAY INFORMATION SHOULD BE VERIFIED PRIOR TO
CONSTRUCTION, DIMENSIONS SHOWN IN METRIC.
CREATED BY: RIR CHECKED BY: TJO DESIGNED BY: RR

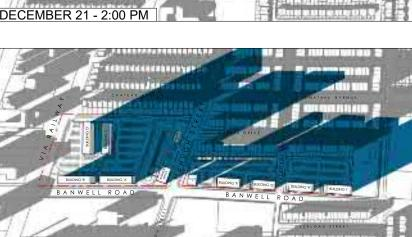
SCALE: N.T.S

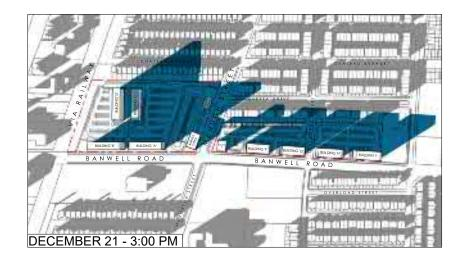




PROJECT: 22-5144 STATUS: FINAL DATE: 2023/04/14







1027458 ONTARIO INC.

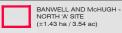
Banwell and McHugh Mixed Used Development PUBLIC INFORMATION CENTRE

SHADOW IMPACT STUDY DECEMBER 21ST - 2:00 PM - 3:30 PM FIGURE 11.2

GERMANUNING TRANSPORT

DECEMBER 21 - 3:30 PM

BANWELL AND McHUGH -SOUTH SITE (± 5.35 ha / 13.23 ac)







PROPOSED SHADOW



EXISTING SHADOW

Tile Location.

Cilusers(311r)/desktop\1. dillon projects\22-5144 shadow studies\22-5144 banwell mchugh -shadow study - figures with titleblock.dwg
April 17. 2023 9:06 AM

MAP/DRAWING INFORMATION
THIS DRAWING IS FOR INFORMATION PURPOSES ONLY, ALL DIMENSIONS
AND BOUNDAY INFORMATION SHOULD SE VERIFIED PRIOR TO
CONSTRUCTION, DIMENSIONS SHOWN IN METRIC.
CREATED BY, RR CHECKED BY: TJO DESIGNED BY: RR

SCALE: N.T.S





PROJECT: 22-5144 STATUS: FINAL DATE: 2023/04/14

Appendix E

Resident's Comments



Residents Meeting – April 19, 2023

Name:	Email:		
North 'A' Site:	North 'B' Site:		
South Site:			

Residents Meeting – April 19, 2023

General Comments and Feedback:
I dans liver in Presto for 22 years. I realize
that there is a need for vondos. I'm against that
the lights will come into my back. I would want a
luce (him) to sto, the lights a seaple cutting through
I am jubried about secuily and blooking. There
wom I be covered writing by 2 caust so reable will
and the street and no room
la la lou peux visitous.
The state of the s
Dillon Consulting Limited
3200 Deziel Drive, Suite 608 Windsor, ON N8W 5K8
Tel: 519-438-1288 Ext. 1286
Email:
Attention: Theresa O'Neill, Planner
Please deposit this form in the comment box or email comment responses.



Residents Meeting – April 19, 2023

Name:	Email:
North 'A' Site:	North 'B' Site:
South Site:	



Residents Meeting - April 19, 2023

General Comments and Feedback:

AS A NEIGHBOUR OF 1732 BANWELL RD, WE ARE CONCERNED ABOUT LIMITED APROXIMATELY OF THE BUILDINGS THAT MAY AFFECT SITE LINES' FOR DRIVER'S & PEDESTRIAN'S SAFETY. (WE WITNESSED' A FATALITY AT BANWELL & FIRGROVE, IN 2002, PROBABLY DUE TO THE CURRENT POOR "SITE LINES" FROM RECENTLY BUILT BENCING & HIGH RISE BUILDINGS QUILT BANWELL).

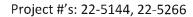
THIS COULD SAVE MANY LIVES."

Dillon Consulting Limited 3200 Deziel Drive, Suite 608 Windsor, ON N8W 5K8

Tel: 519-438-1288 Ext. 1286 Email: southneighbourhood@dillon.ca

Attention: Theresa O'Neill, Planner

Please deposit this form in the comment box or email comment responses.





Residents Meeting – April 19, 2023

Please complete this form and return it to Dillon Consulting Limited. Information will be collected in accordance with Ontario's Municipal Freedom of Information and Protection of Privacy Act. With the exception of personal information, all comments will become part of the public record.

North 'B' Site:		
.		

DILLON CONSULTING

Comment Form

Residents Meeting – April 19, 2023

General Comments and Feedback:

residential disappointed like a runway Dedrooms Intrastructure in this area Cannot possible

Dillon Consulting Limited 3200 Deziel Drive, Suite 608 Windsor, ON N8W 5K8

Tel: 519-438-1288 Ext. 1286 Email: southneighbourhood@dillon.ca

Attention: Theresa O'Neill, Planner

accompodate all these new residents no way to exit from the other than McHush already have expenenced multiple accidents Ban well Detween que properties, on and not wood! The east side of Questa and not wood! Wood Please deposit this form in the comment box or email comment responses.

All comments will be received until May 3, 2023

much maintenance

What about our sexier system? He've already experienced flooding! Project #'s: 22-5144, 22-5266

all the natural trees that will be destroyed. They provide as with privacy I'm not happy about

Residents Meeting – April 19, 2023

Please complete this form and return it to Dillon Consulting Limited. Information will be collected in accordance with Ontario's Municipal Freedom of Information and Protection of Privacy Act. With the exception of personal information, all comments will become part of the public record.

Name:	Email:		
North 'A' Site:	North 'B' Site:		
South Site:			

DILLON

Residents Meeting – April 19, 2023

General Comments and Feedback:

Sewerbackup - Floodney - Into our homes = Sewerbackup Claims, increasing Insurance parces.

- traffic - safety. - neighbourhood is fill of kicks. that play on streets.

Shadow from buildings

- miningh Ibanwell / since streets already homble to got out of

where will the traffic flow? hopefully not Through our streets that

are already tightly packed.

marking? where will people pack? Questa is already

Dillon Consulting Limited 3200 Deziel Drive, Suite 608 Windsor, ON N8W 5K8

Tel: 519-438-1288 Ext. 1286
Email:
southneighbourhood@dillon.ca

Attention: Theresa O'Neill, Planner

what about the armaes that are back

Please deposit this form in the comment box or email comment responses.

Project #'s: 22-5144, 22-5266

Coco councht build for 20t years now

You can? 甚



Residents Meeting – April 19, 2023

Name:	Email:
North 'A' Site:	North 'B' Site:
SHOULD BE A PARK SITE,	
OR BUILDING OF NEW	
RETIRENENT HOME.	
AGING POPULATION IN AREA.	
South Site:	



Residents Meeting – April 19, 2023

General Comments and Feedback:

INCREASED POPULATION - 744 UNITS X ANG. 2 PER UNIT 1488 PEOPLE, BETWEEN 744 AND 1488 + VEHICLES INCREASED SEWER OUTPUT, TRAFFIC NOISE. RETENTION POND AT BLUE HERON - IT ACTUALLY OVER FLOWED IN 2016, ALONG WITH NUMEROUS HOUSES ON KIRKLAND (WHERE I LIVE) SO OBVIOUSLY RETENTION POND COULD POSSIBLY NOT

Dillon Consulting Limited 3200 Deziel Drive, Suite 608 Windsor, ON N8W 5K8

Tel: 519-438-1288 Ext. 1286 Email: southneighbourhood@dillon.ca

Attention: Theresa O'Neill, Planner

SUFFICIENT FOR ALL OF THIS

ADDITIONAL PEOPLE IN A SMALL AREA.

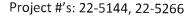
NEED STOP LIGHTS TO GET OUT ONTO

BANWELL FROM LEATHORNE + FIREROUT!

VERY DANGEROUS NOW WITH LIMITED

SITE LINES PUE TO FENCINE + BUSITES.

Please deposit this form in the comment box or email comment responses.





Residents Meeting – April 19, 2023

Name:	Email:
North 'A' Site:	North 'B' Site:
	z s ⁱⁿ
South Site:	
,	



Residents Meeting – April 19, 2023

General Comments and Feedback:

I am concern about the new project that its coming to our neighbourh our strent to giventy packed with both of traffic and building new project bround borry chow. More people means more crowd. We are concernabled to garbory that will be our kids will not be able to enjoy nature freely some past distroying nature and building growt appart much compley for the seek of money.

Dillon Consulting Limited 3200 Deziel Drive, Suite 608 Windsor, ON N8W 5K8

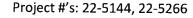
Tel: 519-438-1288 Ext. 1286 Email: southneighbourhood@dillon.ca

Attention: Theresa O'Neill, Planner

Sofery, environment, som freedom of 1673.

That to sung Pin Posed.

Please deposit this form in the comment box or email comment responses.





Residents Meeting - April 19, 2023

Name:	Email:	Email:		
North 'A' Site:	North 'B' Site:	North 'B' Site:		
South Site:				



Residents Meeting – April 19, 2023

General Comments and Feedback:

We are very concerned about the donsity of the proposed development, especially the inclusion of multiple 8 storey buildings. As local residents, we are very concerned that the development will exit anto M CHugh - as the asky exit. Concertion of traffic will be a huge problem on MC Hugh and Barwell.

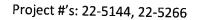
Dillon Consulting Limited 3200 Deziel Drive, Suite 608 Windsor, ON N8W 5K8

Tel: 519-438-1288 Ext. 1286 Email: southneighbourhood@dillon.ca

Attention: Theresa O'Neill, Planner

Dditional Concerns that Levelappres Wed With City and Schools to answer that are adoquate Schools associated with levery hew development.

Please deposit this form in the comment box or email comment responses.





Residents Meeting – April 19, 2023

Please complete this form and return it to Dillon Consulting Limited. Information will be collected in accordance with Ontario's Municipal Freedom of Information and Protection of Privacy Act. With the exception of personal information, all comments will become part of the public record.

Name:	Email:
North 'A' Site:	North 'B' Site:
South Site:	a laxual .
Property Volue Will 50 000	an on they have
Property value will go don 2628	¿ Chateau Ave.

DILLON CONSULTING

Residents Meeting – April 19, 2023

General Comments and Feedback:

Fhave been a original numer of my house. We local onto the field on Bonvell 2628 chateau Ave. We enjoy the deer turkeys, follows, processort all the two time. We have maintained a large area of gross attached to the field Sol the entire time we have lived there. I have a pool, and now a large condo will block the sun Figt in my back yord, and plys take away my privacy, question is the me will have parking issue while we already do in are area. What about garbage.

Dillon Consulting Limited 3200 Deziel Drive, Suite 608 Windsor, ON N8W 5K8

Tel: 519-438-1288 Ext. 1286 Email: southneighbourhood@dillon.ca

Attention: Theresa O'Neill, Planner

plan is for privacy. I would like a privacy

Fence placed at least 10 feet tell to viny! Also

Want the buildings farther away. Also what about

the lights? what takes I don't want street

light in my backyord. The noise the light Event

We do not support this I would rather have

house behind my house, then condo's this is greed. Howe

Please deposit this form in the comment box or email comment responses.

All comments will be received until May 3, 2023

No respect for the

here for Zot year

Project #'s: 22-5144, 22-5266

Residents Meeting – April 19, 2023

Name:	Email:
North 'A' Site:	North 'B' Site:
South Site:	



Residents Meeting – April 19, 2023

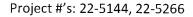
	STA	RESIDENT!	NoT	INTCRESTUD	IN THIS	Druguepnent
<i>Α</i> +	DLL.	KEFA	THY	UN GH BUURHOR	D SINGLE	FAMILLI
		USES OR				,

Dillon Consulting Limited 3200 Deziel Drive, Suite 608 Windsor, ON N8W 5K8

Tel: 519-438-1288 Ext. 1286 Email: southneighbourhood@dillon.ca

Attention: Theresa O'Neill, Planner

Please deposit this form in the comment box or email comment responses.





Residents Meeting - April 19, 2023

Name:	and playmen is	Email:		nals no
North 'A' Site:	Marie (1) to	North 'B' Site:	120 P.	Highest 1916
Concerns for construction 157 units across the	road!	ist at the military terms	site of their	that we know t
and return the present and the right section and				
and the proper of the first	in an and making	Friedrich Kan an-	THE PART OF STREET	the same of the same
The reserve that each arguest on	done w see-	ton the pack of		
South Site:	- better process	manifest the second		
tellerate to an entire at the street	Lack of Name	and the first		
and the second of the second of				
en de la	V			
		n series selver deposit		



	Maderial Miderial White is corr
General Comments and Feedback: PS	AT 88 TKS OLD THE ONLY GOOD SIDE IT
MIGHTNOT SEELT	ENDING TO (CONCETION) FILES BEWITHUS)
I Trans de	- 001
the rew to	AUSTUCTION TO CORNER OF
7, -, .,	
	in the sup Obelesses
	, then
To get	ing Zew Courd'S AFTS HomES TEIC
	Barbara de la companya della company
Dillon Consulting Live in A	the ABOVE enough is ENOUGH
Dillon Consulting Limited 3200 Deziel Drive, Suite 608	MODER TO CHATERY LIKE OGO
Windsor, ON N8W 5K8	WIFE +1- LOUE IT, UNTIL how
Tel: 519-438-1288 Ext. 1286 Email:	MI UNDERSTANDING 6 NEW AFTS
southneighbourhood@dillon.ca	on BANNELL - LIDICOULES OVERCHOUSING
Attention: Theresa O'Neill, Planner	(RAFFIC CONGECTION)
	Please deposit this form in the comment box or email comment responses.
	All comments will be received until May 3, 2023
	OUTSIDE MONET LINSIDE MONET
Project #'s: 22-5144, 22-5266 / M/G-IST A	5 WELL GO POURD MY
UEAN ACAL	Con Van mortald x 100 Billon of

Residents Meeting – April 19, 2023

Name:	Email:
North 'A' Site:	North 'B' Site:
South Site:	



Residents Meeting - April 19, 2023

General Comments and Feedback:

I understand the need for more housing soon but should it not be more family type dwellings instead of apartments? I am happy to see this empty land being developed - it has been discussed sound twice over the last few years - but this seems like over saturation!

I live on Arvilla and I usually have to wait for a significant time to be able to turn onto Banwell due to the traffic. This construction will definitely affect the traffic flow on Banwell both much a south. The present and than of Banwell Road surface is not ideal especially in the winter months with freezing on the surface as it buckles up. As a retried teacher I am concerned if there

of this construction.

Dillon Consulting Limited 3200 Deziel Drive, Suite 608 Windsor, ON N8W 5K8

Tel: 519-438-1288 Ext. 1286 Email: southneighbourhood@dillon.ca

Attention: Theresa O'Neill, Planner

is a significant increase in children living in these units where will they attend school? Tecumsch Vista Academy is already over capacity.

I taught Grade 2 in a portable at Eastwood School for 12 years. This is not an ideal situation. Has any thought been given to the added impact of water drawings + flood prevention? We endured that severe the in 2016 a little has been done since to prevent that again. Adding this was in units will definitely impact the problem. As an 80 year old this will not impact me as much as all they owner people living in the nearby housing Please deposit this form in the comment box or email comment responses. I understand those west of Bawell were not made aware All comments will be received until May 3, 2023

Project #'s: 22-5144, 22-5266



Residents Meeting - April 19, 2023

Please complete this form and return(it to Dillon Consulting Limited. Information will be collected in accordance with Ontario's Municipal Freedom of Information and Protection of Privacy Act. With the exception of personal information, all comments will become part of the public record.

Name:	Email:
North 'A' Site:	North 'B' Site:
1	
	i i
South Site:	

DILLON

Residents Meeting - April 19, 2023

deficing comments and reedback:
Safety of my husband and I who have health conditions and
sold our home in Riversede to leve in a SAFE! QUIET!
Mughbourhood without 100'5 of more truffic and
residents of BANWELL from train tracks to
FIRGROVE driving over speed limit on Chateaust

Dillon Consulting Limited 3200 Deziel Drive, Suite 608 Windsor, ON N8W 5K8

Tel: 519-438-1288 Ext. 1286 Email: southneighbourhood@dillon.ca

Attention: Theresa O'Neill, Planner

of overflow

Decause of Speed down

Please deposit this form in the comment box or email comment responses.

All comments will be received until May 3, 2023

Project #'s: 22-5144, 22-5266



Residents Meeting - April 19, 2023

Please complete this form and return it to Dillon Consulting Limited. Information will be collected in accordance with Ontario's Municipal Freedom of Information and Protection of Privacy Act. With the exception of personal information, all comments will become part of the public record.

	Email:
P E	North 'B' Site:) 7
% [
1	
4	er er
7	. "
r	
. 1	

DILLON

Residents Meeting - April 19, 2023

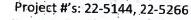
General Comments and Feedback; chi	
I LIVE ON A CORNER. I ALREADY HAVE PROBLAMS WITH PEOPLE FROM ACROSS the STREET PARKING TO	so chos
TO MY DRIVEWAY (SOMETIMES, 3 days) THEY OF IT TO EVERYONE ON this - NORTH SIDE OF MCHUGH	
MANY TIMES I HAVE A PROBLEM with TRAFIC because this is also A BUS LINE	_
MY CONCERN IS FLOODING. IS there going to bE A INFRASTURE IN PLACE to TAKE CARE OF this	
MY HEALTH IS POOR - I HATE the SMELL OF EXHANG RXHAUST FURES. I FLANE A BAD HEART AND TROUBLE	_
L REATHING	

Dillon Consulting Limited 3200 Deziel Drive, Suite 608 Windsor, ON N8W 5K8

Tel: 519-438-1288 Ext. 1286 Email: southneighbourhood@dillon.ca

Attention: Theresa O'Neill, Planner

Please deposit this form in the comment box or email comment responses.





Residents Meeting - April 19, 2023

Name:			Email:
North 'A' Site:		,1	North 'B' Site:
		20	
	2	×	725
		i	
æ			
South City		×	
South Site:			4
		9	
		,	
	17 17 19 19 19 19 19 19 19 19 19 19 19 19 19		



Residents Meeting - April 19, 2023

General Comments and Feedback:	
Make the road	as Beauch M. Humb Ann and numeralis
areas sale from soon	l'est proposition de la
address sarbina la	ure cars. Duild grade schools in area.
not an our strate	Jatell to people can park of the condor and
Banual Listell tout	I hilt of him all the hoad f
gental Na	the lights of firgrove & partiell for better traffic
some we empere	mental study on increased housing,
Dillon Consulting Limited 3200 Deziel Drive, Suite 608 Windsor, ON N8W 5K8	
Tel: 519-438-1288 Ext. 1286	
Email:	
southneighbourhood@dillon.ca	
Attention: Theresa O'Neill, Planner	

Please deposit this form in the comment box or email comment responses.

All comments will be received until May 3, 2023

Project #'s: 22-5144, 22-5266



Residents Meeting – April 19, 2023

Please complete this form and return it to Dillon Consulting Limited. Information will be collected in accordance with Ontario's Municipal Freedom of Information and Protection of Privacy Act. With the exception of personal information, all comments will become part of the public record.

Name:	Email:
North 'A' Site:	North 'B' Site:
South Site:	

DILLON

Comment Form

Residents Meeting – April 19, 2023

General Comments and Feedback: 7pm 3rtg
-Worry about:
- traffiel
- puking en Ouesta & Chateu from spertment residents
- Modera
-traffic already had at light We have all Candol now.
apartments wiel be overhiel.
- Emdi's or apartments forment

Dillon Consulting Limited 3200 Deziel Drive, Suite 608 Windsor, ON N8W 5K8

Tel: 519-438-1288 Ext. 1286 Email: southneighbourhood@dillon.ca

Attention: Theresa O'Neill, Planner

- Genred to encome?

Please deposit this form in the comment box or email comment responses.



Last Riverside – South Neighbourhood – Mixed Use Development

Comment Form

Residents Meeting – April 19, 2023

General Comments and Feedback:

righ bourhand. This will change the character of our neighbourhood,
making it very high density the local infrastructure is not prepare
for this. I am particularly concerned about the sewers of traffic.
Having had basement flooding syears ago, I cannot endure another flood
Banwell is only 4 lanes of the aftempt at improving the Banwell-Metholistication is inadequate. Carving a left-turn lane out of

Dillon Consulting Limited 3200 Deziel Drive, Suite 608 Windsor, ON N8W 5K8

Tel: 519-438-1288 Ext. 1286 Email: southneighbourhood@dillon.ca

Attention: Theresa O'Neill, Planner

other trafficlane (McHugh going east) is very language out, with the speech many drivers on Banwa necks that left turn. Tampart of a large group of Seriors, living in this area whose lives will be totally disrupted by this development. Includes concerned that many existing residents will attempt to sell and property values will fall. Maureur Rappeser

Please deposit this form in the comment box or email comment responses.

All comments will be received until May 3, 2023

Project #'s: 22-5144, 22-5266

Comment Form

Residents Meeting - April 19, 2023

General Comments and Feedback:

TRAFIC is horible now & people (pedestrians) have been hit & b. Med at
the council of Banwell & Frigione trying to get news.

Deliney people are parking on Banbell in front of the aparlments and there are
no stopping signs already in place.

There is a childrens playgrand or Banvell and there are no signs.

relating to this for traffic

Dillon Consulting Limited 3200 Deziel Drive, Suite 608 Windsor, ON N8W 5K8

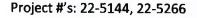
Tel: 519-438-1288 Ext. 1286 Email: southneighbourhood@dillon.ca

Attention: Theresa O'Neill, Planner

eeding traffic on Banwell between Me Hugh of
Little Rine Role.

Oction must be taken before all the new
buildings are constructed. We need action on
the traffic problem before it all gets worse. More
people mans more traffix!

Please deposit this form in the comment box or email comment responses.





Residents Meeting – April 19, 2023

Name:	The second second	Email:	
North 'A' Site:		North 'B' Site:	
		12 A	
South Site:			



Comment Form

Residents Meeting – April 19, 2023

General Comments and Feedback:

WE LIVED HERE 23 YRS. - PARTIALY FLOODED ONCE. I BELIEVE the BERM HAS SERVED to HELP WITH FLOODING WOULD LIKE to KEEP IT. AS EXTRA PRECAUTION

AS FAR AS PARKING - A BARKING PERMIT OUT FROMT OF

WHAT is the PURPOSE OF 10'CLERAPORE
FROM OUR LOT Line to the Fence?

Dillon Consulting Limited 3200 Deziel Drive, Suite 608 Windsor, ON N8W 5K8

Tel: 519-438-1288 Ext. 1286 Email: southneighbourhood@dillon.ca

Attention: Theresa O'Neill, Planner

Please deposit this form in the comment box or email comment responses.

All comments will be received until May 3, 2023

Project #'s: 22-5144, 22-5266



Residents Meeting - April 19, 2023

Name:	Email:
North 'A' Site: TRAFFIC & SAIFTY	North 'B' Site:
FLOODING - PRIVACY Fence	
NO MAINTENANCE	
	vel BE HIGHER thenours.
South Site:	
The second of the second of	



Residents Meeting - April 19, 2023

General Comments and Feedback:

Comment Form

TRAFFIC IS HORRIBLE ALREADY - HOW MUCH MORE CAN WE STAND

TRUCKS ALLOWED ON ROAD NOW - SEME TRUCK WENT DOWN THE GIVER DAY

A PERSON WAS ALREADY KILLED AT BANWELL & FIRGROVE

- PEOPLE PARKEN G IN FRONT OF THE APARTMENT (WITH ELISHERE ON)

EVEN THOUGH THERE AR NO PARKENG

NOT BNOUGH CHART. PARKENG SPOTS FOR ALL THE RESEDENCE IN

Dillon Consulting Limited 3200 Deziel Drive, Suite 608 Windsor, ON N8W 5K8

Tel: 519-438-1288 Ext. 1286 Email: southneighbourhood@dillon.ca

Attention: Theresa O'Neill, Planner

STREETS - IF YOU WAVE COMPRNY THERE IS NO WHERE

THE APPARTMENTS SO TNEY ARE ALL PARKENG ON OUR

- THERE IS A CHILDRENS PLAYEROUND AT

ELICABETH KISHRON PARR

- CARS DRAG RACE AT NIGHT

- THE SOUND OF THE CARS REFLECT OFF THE

- NO ONE GOES SOMILES PER HOUR

Please deposit this form in the comment box or email comment responses.

All comments will be received until May 3, 2023

- WHERE IS OUR PEOESTRIAN CAOSS WALK
AT FIRERBUE + BANWELL DI



Residents Meeting – April 19, 2023

Please complete this form and return it to Dillon Consulting Limited. Information will be collected in accordance with Ontario's Municipal Freedom of Information and Protection of Privacy Act. With the exception of personal information, all comments will become part of the public record.

Name:		Email:
North 'A' Site:	4 7 4 7 V	North 'B' Site:
South Site:		
the second of the second		Contact and the second
.0	*	

DILLON CONSULTING

Residents Meeting – April 19, 2023

General Comments and Feedback: The noise in area will increase,
This area is a natural habitat for wild turkeys, Rabbits, etc
- The buildings are 6 stories high which will not give any privacy
to condoes on the east side of Questa.
-The car numbers for residence and their visitors will cause
Questa to take the over flow.
The traffic in this area will be conjecting to say
the least, when all is complete.
The natural trees (mature) will be
removed for parking.
Dillon Consulting Limited 3200 Deziel Drive, Suite 608 More. Positive Note.
Windsor, ON N8W 5K8 limit the height of the buildings
Tel: 519-438-1288 Ext. 1286 Email: to no more than 3 stories would halve
southneighbourhood@dillon.ca the humbers of residences and trathe
Attention: Theresa O'Neill, Planner The Value of all Questa properties
Please deposit this form in the comment box or email comment responses.
(ane)(1) Can this be Park property or perhaps
Project #'s: 22-5144, 22-5266 (15 tor) Commercial (Variety)

Residents Meeting – April 19, 2023

Name:	Email:
North 'A' Site:	North 'B' Site:
	om the lives
a l'a especi fi	77
1 Mily purren	1 (lites) N.
Down curren	
27	ull and
South Site: Amer	o way I or lea
A A A NSI	DREW
7/4/1/	*

Residents Meeting – April 19, 2023

General Comments and Feedback: Usolutely out leadership ??? This alisolute try reiglosurloss for	rage ous I gam disgusted at the Windsor Cast that would allow and D B16 BUSIXIESS to RUIN Leve retirees a placely. Les against This RAPE Domy
(sieglourlood!	Shame Shame on you all FXHANCES
Dillon Consulting Limited 3200 Deziel Drive, Suite 608 Windsor, ON N8W 5K8	The community for these people and slice provides you with your PROFIT? I hate the idea of Tevelopnest but OBVIOUSY something
Tel: 519-438-1288 Ext. 1286 Email: southneighbourhood@dillon.ca Attention: Theresa O'Neill, Planner	los goise to gethere. I luicherette to Roffee shop dry cleases strip mell convenidae store, library THN65
Project #'s: 22-5144, 22-5266	All comments will be received until May 3, 2023 AND A TRAVEST & DEATH OF THE CONSULTING

Residents Meeting – April 19, 2023

Please complete this form and return it to Dillon Consulting Limited. Information will be collected in accordance with Ontario's Municipal Freedom of Information and Protection of Privacy Act. With the exception of personal information, all comments will become part of the public record.

Name:	Email:
North 'A' Site:	North 'B' Site:
South Site:	

DILLON

Residents Meeting – April 19, 2023

General Comments and Feedback: because of in more Dwa more mure **Dillon Consulting Limited** 3200 Deziel Drive, Suite 608 Windsor, ON N8W 5K8 Tel: 519-438-1288 Ext. 1286 Email: southneighbourhood@dillon.ca Attention: Theresa O'Neill, Planner Please deposit this form in the comment box or email comment responses. All comments will be received until May 3, 2023



Residents Meeting – April 19, 2023

Name:	Email:
North 'A' Site:	North 'B' Site:
South Site:	

Residents Meeting – April 19, 2023

General Comments and Feedback:

WE LIVE IN THIS HEIGHSUURHOND FROM THE BEGINING. WHEN WE MOVE IN, WE WERE
TOLD THAT THERE GOING TO BE PLAJA, PLAJA IS ACETABLE, BUT BIG BUILDING
NOT. EVEN HOW. WE HAVE TO WAIT TO CROSS MC HUGH, IMAGINE WITH
GOO CARS. WHERE IS PARK FOR KIDS? WHAT IS GOING TO HAPPEN TO
FLOODING WHAT IS GOING TO HAPPEN TO DEERS THAT WIE IN SMALLFOREST.
YOU GUYSTHAIK OF MONEY, NONEY. THINK OF PEOPLE THAT ALREADY
LIVE HERE. HUSES ARE ICETABLE BUT BIG BUILDING
IN THIS SMALL AREA NOT, NOT.

Dillon Consulting Limited 3200 Deziel Drive, Suite 608 Windsor, ON N8W 5K8

Tel: 519-438-1288 Ext. 1286 Email: southneighbourhood@dillon.ca

Attention: Theresa O'Neill, Planner

Please deposit this form in the comment box or email comment responses.

All comments will be received until May 3, 2023

Project #'s: 22-5144, 22-5266



Residents Meeting – April 19, 2023

mail:
orth 'B' Site:



Residents Meeting – April 19, 2023

General Comments and Feedback: writing for my neighbour who connot write.
Flooding Concerns, Bosement Flooding.
Street congestron- no lights.
-Composite solid fence to give privacy - and stop People
walking though our properties.
- eviction of onimals.
Air Quality - cors defrosting in morning engines running - @
Absolutely
shocking.
Dillon Consulting Limited 3200 Deziel Drive, Suite 608 Windsor, ON N8W 5K8
Tel: 519-438-1288 Ext. 1286 Email: southneighbourhood@dillon.ca
Attention: Theresa O'Neill, Planner
Please deposit this form in the comment box or email comment responses.
All comments will be received until May 3, 2023

DILLON

Residents Meeting – April 19, 2023

Please complete this form and return it to Dillon Consulting Limited. Information will be collected in accordance with Ontario's Municipal Freedom of Information and Protection of Privacy Act. With the exception of personal information, all comments will become part of the public record.

Name:	Email:
North 'A' Site:	North 'B' Site:
	*
Courth City	
South Site:	

DILLON CONSULTING

Residents Meeting – April 19, 2023

General Comments and Feedback:

running thru ading concerns - there is a subteronian stream

Basements prone

lot we do not need composite solid tence Round DOF

WINDOWS Dearoom

congenous

Hictumes

Dillon Consulting Limited 3200 Deziel Drive, Suite 608 Windsor, ON N8W 5K8

Tel: 519-438-1288 Ext. 1286 Email: southneighbourhood@dillon.ca

Attention: Theresa O'Neill, Planner

sorts of no cohere modification 15 needed

Compassion -

Please deposit this form in the comment box or email comment responses.

All comments will be received until May 3, 2023

Unacceptable - Please Rethink.

Residents Meeting – April 19, 2023

Name:	Email:
North 'A' Site:	North 'B' Site:
South Site:	



Residents Meeting – April 19, 2023

General Comments and Feedback:

This project will greatly impact the aver in somany regative mays, it will create a lot of traffic that this neighbourhood is not equipt to handle including panking issues, safty issues—etc—
I strongly object the project as it will change the quite safe residential areas to a crowded, unsafe busy

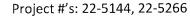
Dillon Consulting Limited 3200 Deziel Drive, Suite 608 Windsor, ON N8W 5K8

Tel: 519-438-1288 Ext. 1286
Email:
southneighbourhood@dillon.ca

Attention: Theresa O'Neill, Planner

Please deposit this form in the comment box or email comment responses.

All comments will be received until May 3, 2023





Residents Meeting – April 19, 2023

Name:	Email:
North 'A' Site:	North 'B' Site:
)*	
South Site: We live directly behind !	Buildings CAD.

Residents Meeting – April 19, 2023

General Comments and Feedback:

- * Vinyl privacy fence lo
- " no access @ berm
- · lower storey buildings (Maybe all & Storey)
- · indoor garbages.
- · move buildings closer to banwell (CAD)
- · Lighting (parking lot locations).
 - · Wildlife displacement.
 - o + looding issues.
 - Dillon Consulting Limited where will over flow parking be:
 - · prefer single storey dwellings:
 - · Excess traffic
 - · school bus route

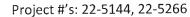
Dillon Consulting Limited 3200 Deziel Drive, Suite 608 Windsor, ON N8W 5K8

Tel: 519-438-1288 Ext. 1286 Email: southneighbourhood@dillon.ca

Attention: Theresa O'Neill, Planner

Please deposit this form in the comment box or email comment responses.

All comments will be received until May 3, 2023



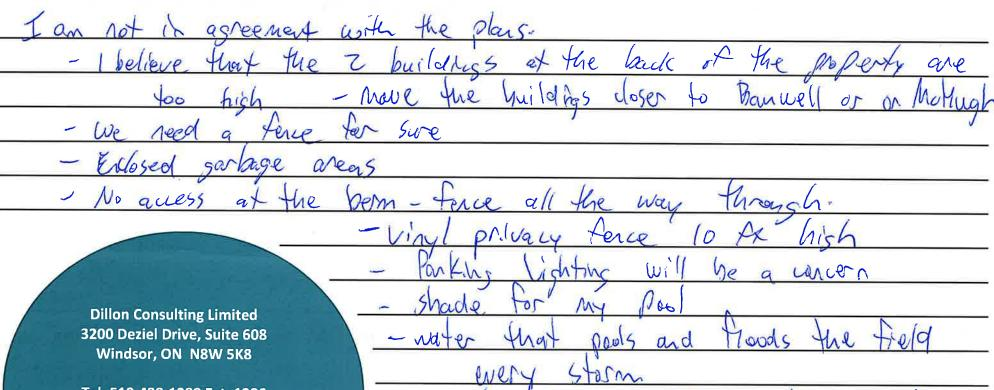


Residents Meeting – April 19, 2023

Name:	Ema	nil:		
North 'A' Site:	Nor	th 'B' Site:		
South Site: We live direct	6 begans the	buildings	D and C	an Chateau
the first the term	7	V		

Residents Meeting – April 19, 2023

General Comments and Feedback:



Tel: 519-438-1288 Ext. 1286
Email:
southneighbourhood@dillon.ca

Attention: Theresa O'Neill, Planner

Please deposit this form in the comment box or email comment responses.

All comments will be received until May 3, 2023



Residents Meeting – April 19, 2023

Please complete this form and return it to Dillon Consulting Limited. Information will be collected in accordance with Ontario's Municipal Freedom of Information and Protection of Privacy Act. With the exception of personal information, all comments will become part of the public record.

Name:	Email:
North 'A' Site:	North 'B' Site:
A.	
South Site:	

DILLONCONSULTING

Residents Meeting – April 19, 2023

General Comments and Feedback:

Hello:
This project will affect the whole neighborhood

- flooding

- traffic volume, not safe family with kide! (inkerseche)

- no parking enough

Over all this project is really a bad news.

Dillon Consulting Limited 3200 Deziel Drive, Suite 608 Windsor, ON N8W 5K8

Tel: 519-438-1288 Ext. 1286 Email: southneighbourhood@dillon.ca

Attention: Theresa O'Neill, Planner

Not cafe for our place and
our wits.

Crowded area!

polition from cars will add
bad environment for the health.

Please deposit this form in the comment box or email comment responses.

All comments will be received until May 3, 2023



Residents Meeting - April 19, 2023

Name:	Email:
North 'A' Site:	North 'B' Site:
Edition of the beautiful to the second	
South Site:	

Residents Meeting - April 19, 2023

General Comments and Feedback:
- The area may become flood prone
I'me of the
The Value of Questa, residences will
De reconcession
- Animal liter will be chased out vikturkers
- Parking overflow will end up on Questa.
- Homes on Questa Will hoose
Privacy with 6 Story high
Dillon Consulting Limited Back yard neighbours
3200 Deziel Drive, Suite 608
Windsor, ON N8W 5K8
Tel: 519-438-1288 Ext. 1286
Email:
South reign both roote amounts
Attention: Theresa O'Neill, Planner
Please deposit this form in the comment box or email comment responses.
Please deposit this form in the comment box of email comment responses.
All comments will be received until May 3, 2023

Project #'s: 22-5144, 22-5266

Residents Meeting – April 19, 2023

Name:	Email:
North 'A' Site:	North 'B' Site:
outh Site:	
X	

Residents Meeting – April 19, 2023

General Comments and Feedback: Trafic Vorm Safety Plo	poling 10 stores Scildings
Dillon Consulting Limited 3200 Deziel Drive, Suite 608	
Windsor, ON N8W 5K8	
Tel: 519-438-1288 Ext. 1286	
Email:	
southneighbourhood@dillon.ca	
Attention: Theresa O'Neill, Planner	
	Please deposit this form in the comment box or email comment responses.
	All comments will be received until May 3, 2023



Residents Meeting - April 19, 2023

Please complete this form and return it to Dillon Consulting Limited. Information will be collected in accordance with Ontario's Municipal Freedom of Information and Protection of Privacy Act. With the exception of personal information, all comments will become part of the public record.

Name:	Email:
North 'A' Site:	North 'B' Site:
South Site:	

DILLON CONSULTING

Comment Form

Residents Meeting – April 19, 2023

General Comments and Feedback:

744 UNITS WILL INVADE OUR NEIGHBOURHOOD

Congestion RE: TRAFFIC INFRASTUCTURE - WE ALREADY DEALT WITH FLOODING.

STOP LIGHTS-WIN there BE ANY?

IN OUR STEGATS

NO RODIRON FENCING IN FRONT of Buildings - Sight likes to Enter BANWELL

Koad obstructed.

Project #'s: 22-5144, 22-5266

Dillon Consulting Limited 3200 Deziel Drive, Suite 608 Windsor, ON N8W 5K8

Tel: 519-438-1288 Ext. 1286 Email: southneighbourhood@dillon.ca

<u>Journal of the Carrier of the Carri</u>

Attention: Theresa O'Neill, Planner

FOLKS THAT EXPECTED TO BE SPOKEN TO AS A GROUP

HAVING QUESTIONS + Answers HEARD BY All. I feel

INSUITED - ASK A QUESTION + MI ANSWERS WERE

WISHY WASHY - "OH could be 6 STORIES - COULD

by a 3 STOREY" "GARAGES?? DH MAYBE NOT!!"

DETAILS RIDICULOUS - EVERYONE LEFT WITH NO

SATISFACTION: "COCO?? YOU SAY" SHAME ON YOU!

Please deposit this form in the comment box or email comment responses.

All comments will be received until May 3, 2023

UPSET IS NOT EVEN CLOSE TO DESCRIBING THE

Residents Meeting – April 19, 2023

Please complete this form and return it to Dillon Consulting Limited. Information will be collected in accordance with Ontario's Municipal Freedom of Information and Protection of Privacy Act. With the exception of personal information, all comments will

become part of the public record.

Name	Email:
North 'A' Site:	North 'B' Site: The monesel
North 'A' Site: warm great impact on my g	eposed builder will fall don
in a Jan sean and are	that not high enough to
The mpact on the e	Most met high enough! to nicos mont is disasteron!
Shame on Coco	
South Site: Building These proposed	beulding in a refuement en and age of our
Community is laking a	duandage of our
elderly com mining	



Residents Meeting – April 19, 2023

General Comments and Feedback:	
I am against the	is proposal. The traffic Congestion
will be increased	and dangerous. There are alread
nameson accidents o	in banuel This will and more as
The impact on o	un seuer senteme will be stone
strained . Floding.	will increase!!! The light nally tion
will increase. The	Right lines anto Banuell will
be	obstructed. The natural subject
ha	betate will be destroyed me our
Dillon Consulting Limited	verenty have multiple blade spaces
3200 Deziel Drive, Suite 608 Windsor, ON N8W 5K8	That luce there. The I mited
Williassi, Civ New Sko	Son exposure from the proposed
Tel: 519-438-1288 Ext. 1286	1 - Die die de la company
Email:	Building will lunt my quality
southneighbourhood@dillon.ca	of life. The noise seal stron
Attention: Theresa O'Neill, Planner	Han traffic will have an
	Please deposit this form in the comment box or email comment responses.
	All comments will be received until May 3, 2023

Project #'s: 22-5144, 22-5266



Residents Meeting – April 19, 2023

Please complete this form and return it to Dillon Consulting Limited. Information will be collected in accordance with Ontario's Municipal Freedom of Information and Protection of Privacy Act. With the exception of personal information, all comments will become part of the public record.

Name:	Email:
North 'A' Site:	North 'B' Site:
South Site:	
South Site.	

DILIONCONSULTING

Residents Meeting – April 19, 2023

General Comments and Feedback: 144 units = 1 sever 1 flower firgume & Banwell - Boll 6 gedidents, I death.	ling I traffic I noise I congestion lack metal fence = blind spot. K feed MORE traffic lights.
Dillon Consulting Limited 3200 Deziel Drive, Suite 608 Windsor, ON N8W 5K8	
Tel: 519-438-1288 Ext. 1286 Email: southneighbourhood@dillon.ca Attention: Theresa O'Neill, Planner	Please deposit this form in the comment box or email comment responses.
	All comments will be received until May 3, 2023



Residents Meeting – April 19, 2023

Please complete this form and return it to Dillon Consulting Limited. Information will be collected in accordance with Ontario's Municipal Freedom of Information and Protection of Privacy Act. With the exception of personal information, all comments will become part of the public record.

Name:		Email:	
North 'A' Site:		North 'B' Site:	
			27
South Site:			

DILION CONSULTING

Comment Form

Residents Meeting – April 19, 2023

General Comments and Feedback: Dillon Consulting Limited 3200 Deziel Drive, Suite 608 Windsor, ON N8W 5K8 Tel: 519-438-1288 Ext. 1286 Email: southneighbourhood@dillon.ca Attention: Theresa O'Neill, Planner Please deposit this form in the comment box or email comment responses.

All comments will be received until May 3, 2023

DILLON

Residents Meeting – April 19, 2023

Name:	Email:
North 'A' Site:	North 'B' Site:
South Site:	
South Site.	



Residents Meeting – April 19, 2023

General Comments and Feedback:

W/h	do nous		need	to look	15kg	19703	
	Sorliet	bloc arch	: techtur	_ ?			
	,			<	<u> </u>		

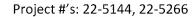
Dillon Consulting Limited 3200 Deziel Drive, Suite 608 Windsor, ON N8W 5K8

Tel: 519-438-1288 Ext. 1286
Email:
southneighbourhood@dillon.ca

Attention: Theresa O'Neill, Planner

Please deposit this form in the comment box or email comment responses.

All comments will be received until May 3, 2023





Residents Meeting – April 19, 2023

Please complete this form and return it to Dillon Consulting Limited. Information will be collected in accordance with Ontario's Municipal Freedom of Information and Protection of Privacy Act. With the exception of personal information, all comments will become part of the public record.

Name:	Email:		
North 'A' Site:	North 'B' Site:		
South Site:			

Residents Meeting – April 19, 2023

General Comments and Feedback:

As stopping in front of present buildings to

Songer lite at McHigh a Binevel- when malking

fon't make it rever a one light.

turgere - plan the treffer Lown

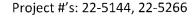
Dillon Consulting Limited 3200 Deziel Drive, Suite 608 Windsor, ON N8W 5K8

Tel: 519-438-1288 Ext. 1286 Email: southneighbourhood@dillon.ca

Attention: Theresa O'Neill, Planner

Please deposit this form in the comment box or email comment responses.

All comments will be received until May 3, 2023





Residents Meeting – April 19, 2023

Please complete this form and return it to Dillon Consulting Limited. Information will be collected in accordance with Ontario's Municipal Freedom of Information and Protection of Privacy Act. With the exception of personal information, all comments will become part of the public record.

Name:	Email:			
North 'A' Site:	North 'B' Site:			
Current packing dilan already from already from additional cars parking Questa & Chateau from esa Condos on Banwell	on tigg			
South Site:				

Residents Meeting – April 19, 2023

General Comments and Feedback:

Loss of treed
From Not enough parking - already cars are parking on Questa & Chateau from
the condus already on Benwell.
Concern of all cars exiting on side roads & causing eorgestern
need troffic lights on Banwell

Dillon Consulting Limited 3200 Deziel Drive, Suite 608 Windsor, ON N8W 5K8

Tel: 519-438-1288 Ext. 1286 Email: southneighbourhood@dillon.ca

Attention: Theresa O'Neill, Planner

Please deposit this form in the comment box or email comment responses.

All comments will be received until May 3, 2023



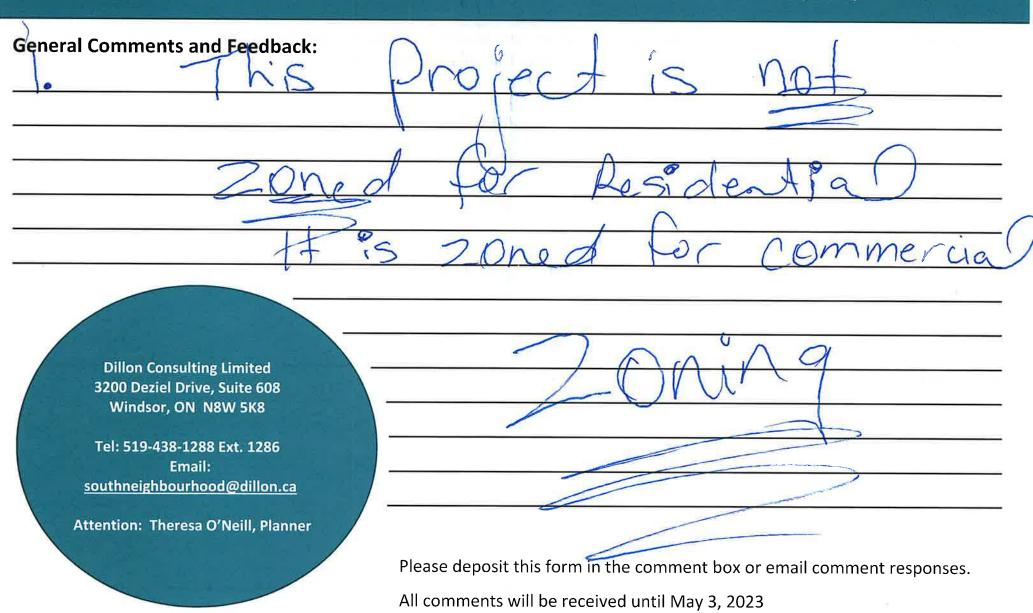
Residents Meeting – April 19, 2023

Please complete this form and return it to Dillon Consulting Limited. Information will be collected in accordance with Ontario's Municipal Freedom of Information and Protection of Privacy Act. With the exception of personal information, all comments will become part of the public record.

Name:	Email:
North 'A' Site:	North 'B' Site:
South Site:	
9	



Residents Meeting – April 19, 2023



Project #'s: 22-5144, 22-5266



Residents Meeting – April 19, 2023

Please complete this form and return it to Dillon Consulting Limited. Information will be collected in accordance with Ontario's Municipal Freedom of Information and Protection of Privacy Act. With the exception of personal information, all comments will become part of the public record.

Name:	Email:
North 'A' Site:	North 'B' Site:
South Site:	



Residents Meeting – April 19, 2023

A	
General Comments and Feedback:	
Limit height t	ONLY 5 stories
this will redu	ce the impact in
most areas o	
Dillon Consulting Limited —	
3200 Deziel Drive, Suite 608	
Windsor, ON N8W 5K8	
Tel: 519-438-1288 Ext. 1286	
Email: southneighbourhood@dillon.ca	
Attention: Theresa O'Neill, Planner	
	Please deposit this form in the comment box or email comment responses.
	All comments will be received until May 3, 2023

Project #'s: 22-5144, 22-5266



Residents Meeting – April 19, 2023

Please complete this form and return it to Dillon Consulting Limited. Information will be collected in accordance with Ontario's Municipal Freedom of Information and Protection of Privacy Act. With the exception of personal information, all comments will become part of the public record.

Email:
North 'B' Site:

Residents Meeting – April 19, 2023

General	Comments	and	Feedback:
---------	----------	-----	-----------

MY PROPERTY WILL LOSE UPLUE PARKING WILL HAPPEN ON THE

SIDE STREES AND WILL BE A NICHTMARE FON EXCEPTING RESIDENTS

THE LIGHTS FROM PARKING LOTS WILL BE VERY BRIGHT.

NATURE WILL BE GONE FROM AREA

FLUDDING WILL PLAPPED IN AREA — THE NOISE WILL INCREASE

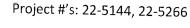
Dillon Consulting Limited 3200 Deziel Drive, Suite 608 Windsor, ON N8W 5K8

Tel: 519-438-1288 Ext. 1286 Email: southneighbourhood@dillon.ca

Attention: Theresa O'Neill, Planner

Please deposit this form in the comment box or email comment responses.

All comments will be received until May 3, 2023





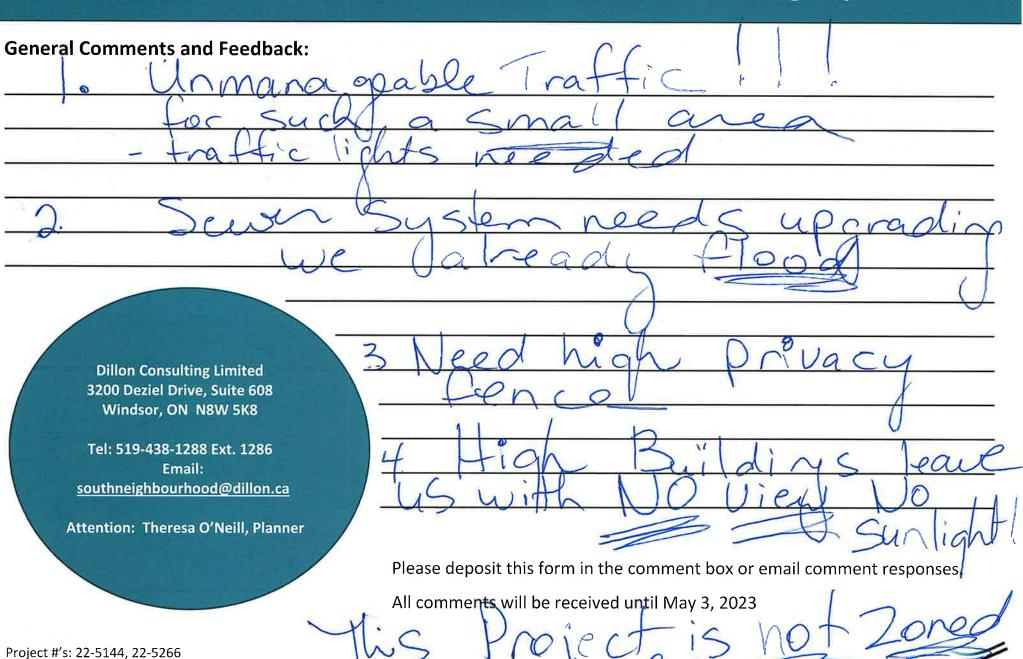
Residents Meeting – April 19, 2023

Please complete this form and return it to Dillon Consulting Limited. Information will be collected in accordance with Ontario's Municipal Freedom of Information and Protection of Privacy Act. With the exception of personal information, all comments will

Name:		Email:
North 'A' Sit	e:	North 'B' S
outh Site:		



Residents Meeting – April 19, 2023



Residents Meeting – April 19, 2023

Please complete this form and return it to Dillon Consulting Limited. Information will be collected in accordance with Ontario's Municipal Freedom of Information and Protection of Privacy Act. With the exception of personal information, all comments will become part of the public record.

Name:	Email:
North 'A' Site:	North 'B' Site:
South Site:	
South Site.	



Residents Meeting – April 19, 2023

General Comments and Feedback:
Way too many duellings!
Very concerned about the import over 1,000 new cars will have an
the neighbourhood traffic, It is getting difficult to cross McHugh
street already with all the new construction in the WFCY
over
Tax payons should not be lible to pey for roads expension
to accommodate the traffic
Dillon Consulting Limited
3200 Deziel Drive, Suite 608
Windsor, ON N8W 5K8
Tel: 519-438-1288 Ext. 1286 Email:
southneighbourhood@dillon.ca
Attention: Theresa O'Neill, Planner
Please deposit this form in the comment box or email comment responses.
All comments will be received until May 3, 2023



Residents Meeting – April 19, 2023

Please complete this form and return it to Dillon Consulting Limited. Information will be collected in accordance with Ontario's Municipal Freedom of Information and Protection of Privacy Act. With the exception of personal information, all comments will become part of the public record.

Name:	Email:
North 'A' Site:	North 'B' Site:
South Site:	

DILLONCONSULTING

Residents Meeting – April 19, 2023

General Comments and Feedback:

As a home owner on Questa Dr. I don't want this Project to move forward. My property's directly and negatively impacted by this project. The Value of my property is going to go down because of it.

Privacy is a big concern, the bright lights at night is going to be a problem. Noise Problems, traffic problems. Nature and wildlife will be destroyed. Floodings is also another of the problem will be having.

Vehicles will be Parking in front of our houses all the

Dillon Consulting Limited 3200 Deziel Drive, Suite 608 Windsor, ON N8W 5K8

Tel: 519-438-1288 Ext. 1286 Email: southneighbourhood@dillon.ca

Attention: Theresa O'Neill, Planner

it Should cated your attention that a Single neighbor want this Project so please listen to the People.

Please deposit this form in the comment box or email comment responses.

All comments will be received until May 3, 2023

ire this





Attn: Theresa O'Neill, East Riverside-South Neighbourhood-Mixed Use Development 2 messages

Wed, May 3, 2023 at 2:57 PM

To: "Neighbourhood, South" <southneighbourhood@dillon.ca>

When we purchased our home on Questa Drive a large part of our choice was due to the beautiful green space behind, where we were reassured nothing major would be built. There is complete privacy day and night, We can open our drapes, open our windows and enjoy the retirement we have worked toward for many years, Wildlife is always there - eagles, hawks, deer, bunnies, doves mallard families, cardinals, blue jays, wild turkeys, squirrels, robins and many, many other small birds. There are always nice breezes. We get the early morning sun to start our day through our back patio doors. This is a lovely quiet peaceful retirement community and our quality of living is wonderful.

We have easy access to drugstore, grocery stores, hospitals and other necessities of living, There is ample parking and we consider this area very safe to live in. This is a huge retirement community to which all these people made the choice to relocate because of what it represents to us for our retirement years.

This development will cause:

The loss of green space a tree canopy, and wetland which is so important to the environment, climate change and wildlife.

Between pavement and buildings, noxious car fumes, congestion of people and cars and loss of protective spaces for them, wildlife will disappear.

There will be about a 2 to 3 hours loss of morning sunlight. This light is very important to get in a middle unit that has no windows on the side, and for our mental health.

There will be a complete loss of privacy with hundreds of cars parked 20 feet from our bedroom window and six storey buildings overlooking our back deck and windows: now we will have to keep our blinds closed. With the cars there will be an excess of fumes: now we will have to close our windows. What will the effect be on those with COPD, asthma or any other respiratory ailments?

Excess noise - engines starting, stopping, car doors slamming, people talking: Ear plugs?

The car <u>lights</u> and apartment lights will light up our backyards all night long: now we will have to wear sleep masks.

The proposed 5.9 foot fence won't be the solution to any of these

There will be huge garbage containers outside our back door: stench and early morning garbage trucks.

Another concern is that with such a huge influx of people, there is more **crime**.

The scariest outcome of this development is the effect of 1300 plus additional vehicles concentrated in a 3 block area (in addition to the upcoming development on the other side of Banwell). The 3 buildings on Firgrove have already shown us: more traffic with speeding down our street, taking up our parking on our street, and one fatality. This area is too small to handle such an enormous number of people and vehicles safely, especially with many elderly who have canes, walkers, wheelchairs or just plain move a lot slower. Crossing the

Dillon Consulting Limited Mail - Attn: Theresa O'Neill, East Riverside-South Neighbourhood-Mixed Use Development

street will become a nightmare for them. I guess the answer would be for them to not even attempt to go anywhere. Just shut the door.

So our wonderful quality of life will now be shutting the door, closing the windows drawing the blinds, putting in ear plugs, and a sleep mask and live a different quality of life. That's progress?!

Neighbourhood, South <southneighbourhood@dillon.ca>

Wed, May 3, 2023 at 4:45 PM

We would like to thank you for taking the time to reach out to us with your concerns.

We acknowledge the many concerns raised regarding the proposed multi-unit residential buildings. Our team will be taking into consideration the thoughts shared during the Public Information Centre as well as the comments received through email and telephone.

The concerns relating to natural features, wildlife, potential shadow impacts, parking, traffic, the location of garbage facilities, and crime have been noted. These concerns will be taken into account during the City's review of the application. Issues relating to the location of the garbage disposal units would be addressed in later stages of the development approvals process, during Site Plan Control Approval (not yet initiated).

As per City requirements, a Natural Site Features Inventory & Preservation Plan, Shadow Impact Study and Traffic Impact Study (TIS) have been completed for the sites. Regarding keeping nearby residents informed, we are preparing an engagement summary of all of the comments and concerns raised at the meeting on April 19, 2022 as well as those via telephone and email, which will be available as part of the public record. The supporting materials associated with this proposal will be available on the City's website (For Residents > Planning > Land Development > Development Applications > Current Development Applications), at the time the City determines the application submission to be complete.

Future public meetings and information about this proposed development will be the responsibility of the City of Windsor as required by the Planning Act.

Please don't hesitate to reach out to your City Councilor, and the City Planner on file with any other comments or concerns.

Thank you,

Theresa

[Quoted text hidden]



Banwell, McHue, Chateau, Questa Project Concerns

2 messages

Thu, Apr 20, 2023 at 8:43 PM

To: southneighbourhood@dillon.ca

Hello Theresa,

Our property on Chateau Ave backs onto the area where the developer would like to build four apartment buildings.

Concerns:

- 1 The amount of dust this building project will create, My husband has asthma and I have COPD, which will make it impossible to use our back deck or yard during the building process.
- 2. Buildings create shade preventing sunlight from our property. We both suffer with SAD.
- 3. Flooding, infrastructure not in place to prevent future flooding.
- 4. Parking lots, cars idling will create a high level of exhaust fumes.
- 5. Apartment garbage disposal bins placed near our property line, i.e. odour, rats.
- 6. Safety concerns, increase in traffic volume and congestion on Chateau Ave, McHue St, Banwell Ave, Questa Ave, and other neighbouring streets.
- 7. Stress and anxiety created as a result of the noise and disruption to our lifestyle during the building process.
- 8. Request for compensation regarding our health and well being issues.

We do NOT support this proposal.

Neighbourhood, South <southneighbourhood@dillon.ca>

Mon, May 1, 2023 at 12:36 PM

We would like to thank you for taking the time to reach out to us with your concerns.

We acknowledge the many concerns raised regarding the proposed multi-unit residential buildings. Our team will be taking into consideration the thoughts shared during the Public Information Centre as well as the comments received through email and telephone.

The concerns relating to dust, potential shadow impacts, stormwater management, parking and traffic, and the location of garbage disposal areas have been noted. These concerns will be taken into account during the City's review of the application.

As per City requirements, a Shadow Impact Study, Stormwater Management Report, and Traffic Impact Study (TIS) have been completed for the sites. The materials associated with this proposal will be available on the City's website (For Residents > Planning > Land Development > Development Applications > Current Development Applications), at the time the City determines the application submission to be complete.

Issues relating to the location of the garbage disposal units and creation of dust would be addressed in later stages of the development approvals process, during Site Plan Control Approval (not yet initiated).

Future public meetings and information about this proposed development will be the responsibility of the City of Windsor as required by the Planning Act.

Please don't hesitate to reach out to our team, your City Councilor, and the City Planner on file with any other comments or concerns.

Thank you,

Theresa [Quoted text hidden]



Dillon Comments 2

2 messages

Tue, May 2, 2023 at 10:24 PM

To: southneighbourhood@dillon.ca

Cc: "Marignani, Angelo" <amarignani@citywindsor.ca>

-- Forwarded message --

Date: Tue, May 2, 2023, 9:51 p.m. Subject: Dillon Comments 2



Neighbourhood, South <southneighbourhood@dillon.ca>

Wed, May 3, 2023 at 4:33 PM

Cc: "Marignani, Angelo" <amarignani@citywindsor.ca>

Hello,

We would like to thank you for taking the time to reach out to us with your concerns.

We acknowledge the many concerns raised regarding the proposed multi-unit residential buildings. Our team will be taking into consideration the thoughts shared during the Public Information Centre as well as the comments received through email and telephone.

Future public meetings and information about this proposed development will be the responsibility of the City of Windsor as required by the Planning Act.

Please don't hesitate to reach out to your City Councilor and the City Planner on file with any other comments or concerns.

Thank you,

Theresa

[Quoted text hidden]



Dillon Comments File 1

2 messages

Tue, May 2, 2023 at 10:23 PM

To: "southneighbourhood@dillon.ca" <southneighbourhood@dillon.ca>

Cc: "Marignani, Angelo" <amarignani@citywindsor.ca>

Forwarded message

Date: Tue, May 2, 2023, 9:50 p.m. Subject: Dillon Comments File 1



Neighbourhood, South <southneighbourhood@dillon.ca>

Wed, May 3, 2023 at 4:32 PM

Cc: "Marignani, Angelo" <amarignani@citywindsor.ca>

Hello,

We would like to thank you for taking the time to reach out to us with your concerns.

We acknowledge the many concerns raised regarding the proposed multi-unit residential buildings. Our team will be taking into consideration the thoughts shared during the Public Information Centre as well as the comments received through email and telephone.

Future public meetings and information about this proposed development will be the responsibility of the City of Windsor as required by the Planning Act.

Please don't hesitate to reach out to your City Councilor and the City Planner on file with any other comments or concerns.

Thank you,

Theresa

[Quoted text hidden]



East Riverside -South neighborhood mixed use development

2 messages

Mon, May 1, 2023 at 7:23 PM

To: southneighbourhood@dillon.ca

Hello , which would be on the south site of the of the conceptual my name is development plan. I have various concerns if the these plans, become more than a concept in the near future.

We have lived at since we built our home over 23 years ago .

My concerns and worry is not only for the health and safety of my family. It is also a safety concern to children and pedestrians in the area.

Due to the increase in the number of traffic going down our residential streets, parking which we already had issues with on our over crowded street.

This is already a problem with a recent build on Banwell with the condos and their parking issues that, have now spilled out onto the side road of Leathorne.

The exhaust from all these extra vehicles during build & after, will be a health hazard to us including excessive noise

These buildings, for one will be fairly close to our homes and will infringe on our privacy, of us enjoy our backyard & decks.

The buildings will also affect the enjoyment of seeing the sun raise everyday. The shadow effect is real for some will be greater than others who suffer from Sadds. It is a great concern for myself, my husband & my children who are 12 & 19.

The large scale parking lot that will wipe out most of the green space and nature that we enjoy on a daily basis. These field areas are home to many species, such as deer, various birds and on occasion coyotes.

There is also the scary fact of flooding!! This city has already had lots of flooding issues in Riverside and other parts. It is very scary, when it rains how much the water levels raise in that field behind our home!

These fields and used to be swamp land back in the 60's and to then put these massive buildings and parking lots in these areas will only increase the flood risk in our area!

There is also the overcrowding of our grade schools and high school is a huge issue already. There is no room to put anymore students without our children suffering from shortage of space in the classroom and shortage of teaching staff to meet the needs of our children currently.

With they being said, a lot more thought and effort needs to be put into the process of buildings of any type in this area.

There are a lot of residents that do not want to see these massive structure or parking lots in our backyards! I urge you to please hear the plea of the residents of East Riverside and rethink planning and design of any stricter that would be put, this closely to our homes and green space.

I thank you for your time, in reviewing my concerns. I can only hope and pray that some sort of common ground can be met, when it comes to our beautiful east Riverside community and the residents they reside here.

Sent from my iPhone

We would like to thank you for taking the time to reach out to us with your concerns.

We acknowledge the many concerns raised regarding the proposed multi-unit residential buildings. Our team will be taking into consideration the thoughts shared during the Public Information Centre as well as the comments received through email and telephone.

The concerns relating to traffic, vehicle noise, parking, the proposed location of the buildings C & D, potential shadow impacts, wildlife, flooding, and availability of community services have been noted. These concerns will be taken into account during the City's review of the application.

As per City requirements, a Traffic Impact Study (TIS), Shadow Impact Study, Natural Site Features Inventory & Preservation Plan, and Stormwater Management Report have been completed for the sites. Regarding keeping nearby residents informed, we are preparing an engagement summary of all of the comments and concerns raised at the meeting on April 19, 2022 as well as those via telephone and email, which will be available as part of the public record. The supporting materials associated with this proposal will be available on the City's website (For Residents > Planning > Land Development > Development Applications > Current Development Applications), at the time the City determines the application submission to be complete.

Future public meetings and information about this proposed development will be the responsibility of the City of Windsor as required by the Planning Act. The Planning Act requires only that residents within 120 meters of a proposed development site be notified of the proposal.

Please don't hesitate to reach out to our team, your City Councilor, and the City Planner on file with any other comments or concerns.

Thank you,

Theresa [Quoted text hidden]



East Riverside-South neighborhood Development...

3 messages

Mon, May 1, 2023 at 6:45 PM

To: southneighbourhood@dillon.ca Cc: amarigani@citywindsor.ca

South site of conceptual development plan. Hello my name is

My concerns are : first and foremost is location of building C , D being so close to our homes and invasion of privacy. My second concern is the traffic that will be created from these units and the safety of our children and pedestrian. Also the parking on our street from tenants of buildings with more then one vehicle. We see on the other buildings that were built on banwell.

.3rd concern is noise and pollution from vehicle that are parked behind our home .

4th is potential flood that could be caused by massive parking lot behind our homes with very little green space.

5th concern is the construction dust and noise and influx of work vehicle...

6th concern is our property that could be vandalized due to no buffer between our homes and parking lot...

Myself and a few neighbour's of Chateau Ave have maintained the grass for the last 22 years. Behind our fences is approximately 30ft out before the farmers field , that stretches from McHugh to springhollow .

In closing I wish not to see these buildings become a reality... I'm much more in favorite for more homes or townhouse or the original plan to have it as a plaza which was promised when I build this home... thank you for your time and consideration...

Neighbourhood, South < southneighbourhood@dillon.ca>

Wed, May 3, 2023 at 4:06 PM

Cc: amarigani@citywindsor.ca

We would like to thank you for taking the time to reach out to us with your concerns.

We acknowledge the many concerns raised regarding the proposed multi-unit residential buildings. Our team will be taking into consideration the thoughts shared during the Public Information Centre as well as the comments received through email and telephone.

The concerns relating to the proposed location of the buildings C & D, traffic, parking, vehicle noise, flooding, disruptions due to construction have been noted. These concerns will be taken into account during the City's review of the application. A 1.8m (5.9 ft) high board-on-board privacy fence is proposed to be erected along the property line, providing a buffer between the proposed parking area and the existing residences.

As per City requirements, a Traffic Impact Study (TIS) and Stormwater Management Report have been completed for the sites. Regarding keeping nearby residents informed, we are preparing an engagement summary of all of the comments and concerns raised at the meeting on April 19, 2022 as well as those via telephone and email, which will be available as part of the public record. The supporting materials associated with this proposal will be available on the City's website (For Residents > Planning > Land Development > Development Applications > Current Development Applications), at the time the City determines the application submission to be complete.

Future public meetings and information about this proposed development will be the responsibility of the City of Windsor as required by the Planning Act. The Planning Act requires only that residents within 120 meters of a proposed development site be notified of the proposal.

Please don't hesitate to reach out to our team, your City Councilor, and the City Planner on file with any other comments or concerns.

Thank you,

Theresa

[Quoted text hidden]



Mixed use Development Banwell Rd. & McHugh St

2 messages

Tue, May 2, 2023 at 4:59 PM

To: "southneighbourhood@dillon.ca" <southneighbourhood@dillon.ca>, "amarignani@citywindsor.ca" <amarignani@citywindsor.ca>

Attention Theresa O'Neill and Angelo Marignani

I would like to provide you with the My name is following questions, concerns and thoughts about the proposed development unveiled at the April 19th Public Information Centre.

How were people informed about the Public Information Centre? I certainly was not aware of the scheduling of this session nor were any of my neighbours that I have spoken with.

Who are the executive officers and owners of 1027458 Ontario Inc.?

The proposal includes 9 multiple dwelling buildings. Will these be condominiums, rental units or both? How many of each? If rentals, is there provision for rent geared to income housing?

The proposal outlines creation of 744 dwellings. This will significantly increase the population density in the area at a level which is out of line with existing concentrations. This will exacerbate traffic issues in the area and likely compromise safety of residents.

Has consideration been given to the adequacy of the existing roads?

I am concerned that the parking provisions may not contain all the needs of the unit residents and guests. I feel this way because the 3 buildings that have been built over the last couple of years to the north of this proposed development has led to spill over parking on Questa Blvd on a permanent basis.

I look forward to receiving a response to my questions and receiving more information about the timetable on this process. I also will appreciate being invited to further meetings and improved transparency

Thanks

Sent from Outlook

Neighbourhood, South < southneighbourhood@dillon.ca>

Wed, May 3, 2023 at 4:31 PM

Cc: "amarignani@citywindsor.ca" <amarignani@citywindsor.ca>

We would like to thank you for taking the time to reach out to us with your concerns.

We acknowledge the many concerns raised regarding the proposed multi-unit residential buildings. Our team will be taking into consideration the thoughts shared during the Public Information Centre as well as the comments received through email and telephone.

The concerns relating to traffic and parking have been noted. These concerns will be taken into account during the City's review of the application. At present, the City of Windsor's accepted minimum requirement for parking spaces for a Multiple Dwelling (i.e. multi-unit residential building) is 1.25 parking spaces per dwelling unit. We have provided a parking rate for each site that is above the required minimum. The proposed parking rates are 1.45 parking spaces per dwelling unit (North 'A' Site), 1.50 parking spaces per dwelling unit (North 'B' Site), and 1.30 parking spaces per dwelling unit (South Site). A total of 1,028 parking spaces are proposed to support the 744 residential units, with an additional 72 parking spaces provided to support the business office and respite home. I did not have involvement with the development of the three (3) buildings north of these sites, thus I am unable to compare our proposed parking rates to what was permitted for the development to the north.

The proposed residential units are proposed to be condominiums. At this time, I am not authorized to disclose information about the executive officers and owners of 1027458 Ontario Inc. Regarding notification of the PIC, our team issued notices via mail to all owners/tenants located 120 meters around the subject sites. The Planning Act requires that, at minimum, residents within 120 meters of a proposed development site be notified of the proposal.

As per City requirements, a Traffic Impact Study (TIS) has been completed for the sites. Regarding keeping nearby residents informed, we are preparing an engagement summary of all of the comments and concerns raised at the meeting on April 19, 2022 as well as those via telephone and email, which will be available as part of the public record. The supporting materials associated with this proposal will be available on the City's website (For Residents > Planning > Land Development > Development Applications > Current Development Applications), at the time the City determines the application submission to be complete.

Future public meetings and information about this proposed development will be the responsibility of the City of Windsor as required by the Planning Act.

Please don't hesitate to reach out to your City Councilor and the City Planner on file with any other comments or concerns.

Thank you,

Theresa [Quoted text hidden]



Project no.22-5144 and 22-5266

2 messages

Thu, Apr 27, 2023 at 8:19 PM

lo: southneighbourhood@dillon.ca

Attention:Theresa O'Neil, Planner

The number of proposed apartment buildings is not needed as there are several new buildings in this area with lots of vacancies. These structures would create a

monumental traffic problem. The land in this area tends to be low lying and there could be a flooding problem. This also could effect sewage, hydro and water. Also it would not be esthetically pleasing. Please come up with another plan.

Yours truly,

Arvilla Street

Neighbourhood, South < southneighbourhood@dillon.ca>

Tue, May 2, 2023 at 9:01 AM

We would like to thank you for taking the time to reach out to us with your concerns.

We acknowledge the many concerns raised regarding the proposed multi-unit residential buildings. Our team will be taking into consideration the thoughts shared during the Public Information Centre as well as the comments received through email and telephone.

The concerns relating to density, transportation, stormwater management, and servicing have been noted. These concerns will be taken into account during the City's review of the application.

As per City requirements, a Traffic Impact Study (TIS), stormwater management report, and functional servicing report have been completed for the sites. The supporting materials associated with this proposal will be available on the City's website (For Residents > Planning > Land Development > Development Applications > Current Development Applications), at the time the City determines the application submission to be complete.

Future public meetings and information about this proposed development will be the responsibility of the City of Windsor as required by the Planning Act.

Please don't hesitate to reach out to our team, your City Councilor, and the City Planner on file with any other comments or concerns.

Thank you,

Theresa

[Quoted text hidden]



Project Numbers 22-5144 and 22-5266

2 messages

Sat, Apr 29, 2023 at 9:06 AM

To: southneighbourhood@dillon.ca

Attn Theresa O'Neil 1-519-438-1288 ext 1286.

The project is for 744 units. When looking at the site plan there is nowhere near that amount of parking spaces. How can this project proceed when that's the case?

Yours truly



Neighbourhood, South < southneighbourhood@dillon.ca>

Tue, May 2, 2023 at 9:01 AM

We would like to thank you for taking the time to reach out to us with your concerns.

We acknowledge the many concerns raised regarding the proposed multi-unit residential buildings. Our team will be taking into consideration the thoughts shared during the Public Information Centre as well as the comments received through email and telephone.

The concerns relating to parking have been noted. These concerns will be taken into account during the City's review of the application. At present, the City of Windsor's accepted minimum requirement for parking spaces for a Multiple Dwelling (i.e. multi-unit residential building) is 1.25 parking spaces per dwelling unit. We have provided a parking rate for each site that is above the required minimum. The proposed parking rates are 1.45 parking spaces per dwelling unit (North 'A' Site), 1.50 parking spaces per dwelling unit (North 'B' Site), and 1.30 parking spaces per dwelling unit (South Site). A total of 1,028 parking spaces are proposed to support the 744 residential units, with an additional 72 parking spaces provided to support the business office and respite home.

As per City requirements, supporting materials have been completed for the sites. The supporting materials associated with this proposal will be available on the City's website (For Residents > Planning > Land Development > Development Applications > Current Development Applications), at the time the City determines the application submission to be complete.

Future public meetings and information about this proposed development will be the responsibility of the City of Windsor as required by the Planning Act. The Planning Act requires only that residents within 120 meters of a proposed development site be notified of the proposal.

Please don't hesitate to reach out to our team, your City Councilor, and the City Planner on file with any other comments or concerns.

Thank you,

Theresa

[Quoted text hidden]



Proposed Mixed Use Development Banwell Road and McHugh Street

2 messages

Fri, Apr 28, 2023 at 1:22 PM

To: 311@citywindsor.ca, amarignani@citywindsor.ca, mayoro@citywindsor.ca, southneighbourhood@dillon.ca

I'm a recent arrival in Windsor. My wife and I moved here from the southeast corner of British Columbia three years ago. At first, it was a shock leaving the Rockies and it's abundant wildlife behind. And yet, here we are in the Blue Heron area and we would not go back: we both love living in East Windsor!

The transition to this new life was made a lot easier for me because we live close to East Riverside Park. This park has been a life saver!! And for the past two years, my twice daily walks with our big dog has expanded to include Elizabeth Kishkon Park and the stretch of greenspace that runs from this park all the way to the railroad tracks along Banwell Road, the new proposed area for this massive apartment building complex!!

The reality of living in a flood zone is new to me... And yet, I understand the crucial importance of greenspace, as is this stretch of land on Banwell Road, and the capacity it has to retain, distribute and use excess water in such an ecologically sensitive environment. Nevermind the amazing diversity of wildlife that uses and lives in this corridor...

I also understand the pressing need for new accommodation. And I am very sympathetic to the voices of the young families and the new immigrants that want to make this beautiful Essex County their home. Their need is great indeed... Homes are in short supply...

And I say that unless Dillon Consulting and the city of Windsor can provide clear answers to the ecological regression that this proposal would create, I am definitely opposed to this project! Because there is an urgent need for new housing does not mean we should throw caution to the wind!!! Let's build wisely.

Yours truly,

Neighbourhood, South <southneighbourhood@dillon.ca>

Tue, May 2, 2023 at 9:01 AM

Cc: 311@citywindsor.ca, amarignani@citywindsor.ca, mayoro@citywindsor.ca

We would like to thank you for taking the time to reach out to us with your concerns.

We acknowledge the many concerns raised regarding the proposed multi-unit residential buildings. Our team will be taking into consideration the thoughts shared during the Public Information Centre as well as the comments received through email and telephone.

The concerns relating to the environment, wildlife, and stormwater management have been noted. These concerns will be taken into account during the City's review of the application.

As per City requirements, a Natural Site Features Inventory & Preservation Plan and Stormwater Management Report have been completed for the sites. Regarding keeping nearby residents informed, we are preparing an engagement summary of all of the comments and concerns raised at the meeting on April 19, 2022 as well as those via telephone and email, which will be available as part of the public record. The supporting materials associated with this proposal will be available on the City's website (For Residents > Planning > Land Development > Development Applications > Current Development Applications), at the time the City determines the application submission to be complete.

Future public meetings and information about this proposed development will be the responsibility of the City of Windsor as required by the Planning Act.

Please don't hesitate to reach out to our team, your City Councilor, and the City Planner on file with any other comments or concerns.

Thank you,

Theresa [Quoted text hidden]



South neighbour hood project attention Theresa O'Neill,

2 messages

Fri, Apr 28, 2023 at 9:40 PM

To: "southneighbourhood@dillon.ca" <southneighbourhood@dillon.ca>

Cc: "mayoro@citywindsor.ca" <mayoro@citywindsor.ca>, "amarignani@citywindsor.ca" <amarignani@citywindsor.ca>

To everyone concerned

I was not at the meeting on April 19th but neighbour across Kirkland Ave and friends on Questa informed us of the outcome. Disappointed that not everyone in the area wasn't invited because it impacts everyone in East Riverside.

Very disappointed with our leadership in Windsor. Reading in The Windsor Star quoted by mayor D. Dickens all he wants is to make great improvements in urban tree coverage?

On the other hand per meeting at WFCU "limited invitees" they want to put ""9"" high rise apartment complex on West side on Banwell from Firgrove to Leathorne to McHugh to the rail tracks. That approximatly 750 units along with an administration building and a respite place. Doesn't make a bit of sense.

WHY is East Riverside being singled out for so many high rises causing overcrowding.

We already have 3 monstrous and ugly ones sitting on Banwell and Firgrove. Already had a fatality at that corner. Secondly

God's creatures deers, birds, rabbits, geese, ducks, pheasants etc. are being driven out of the area Thirdly

This entire area is known for flooding especially to insurance companies. I'm sure this isn't going to sit well with them, can't get insurance now so what is going to happen with all this proposed construction. Are we "the residents of Riverside" be able to be compensated by the city if flooding occurs.

Has a Flood Plan report been done along with an Environmental plan? If so please make it available to everyone for viewing.

Fourth

Concerns on the traffic is also a big issue. Banwell is very busy, fast traffic now just image adding 750 units with approximately 2 vehicles per unit. Hard enough to get onto Banwell now either right or left and there's no other way to go. With 2 retirement homes plus a high school Banwell and McHugh very busy corner.

Quote from the representative at the meeting stating only about extra 30-40 cars at busy times. Don't know which planet he came from? Parking isn't sufficient now 3 high rises on Banwell the overflow spills over onto adjacent streets. Who is going to monitor that situation?

Five

Why is East Riverside being pushed for so many residences? Is it to fulfill the mayor's dream of 30,000 places? How many are being planned for mayor's area or any of our councillors? Would be interesting to find out. Hopefully this project never gets off the ground just leave some green space for our health and God's creatures instead of a concrete jungle.

Money is the "EVIL" peace and beautiful scenery and fresh air is everyone's dream.

Really praying this project never happens.

Thank You



Sent from my iPad

Neighbourhood, South <southneighbourhood@dillon.ca>

Tue, May 2, 2023 at 9:01 AM

Cc: "mayoro@citywindsor.ca" <mayoro@citywindsor.ca>, "amarignani@citywindsor.ca" <amarignani@citywindsor.ca>

We would like to thank you for taking the time to reach out to us with your concerns.

We acknowledge the many concerns raised regarding the proposed multi-unit residential buildings. Our team will be taking into consideration the thoughts shared during the Public Information Centre as well as the comments received through email and telephone.

The concerns relating to density, wildlife, stormwater management, and traffic have been noted. These concerns will be taken into account during the City's review of the application.

As per City requirements, a Natural Site Features Inventory & Preservation Plan, Stormwater Management Report, and Traffic Impact Study (TIS) have been completed for the sites. Regarding keeping nearby residents informed, we are preparing an engagement summary of all of the comments and concerns raised at the meeting on April 19, 2022 as well as those via telephone and email, which will be available as part of the public record. The supporting materials associated with this proposal will be available on the City's website (For Residents > Planning > Land Development > Development Applications > Current Development Applications), at the time the City determines the application submission to be complete.

Future public meetings and information about this proposed development will be the responsibility of the City of Windsor as required by the Planning Act. The Planning Act requires only that residents within 120 meters of a proposed development site be notified of the proposal.

Please don't hesitate to reach out to our team, your City Councilor, and the City Planner on file with any other comments or concerns.

Thank you,

Theresa [Quoted text hidden]



apartment proposal Banwell and McHugh

2 messages


Fri, Apr 21, 2023 at 4:00 PM

Cc: southneighbourhood@dillon.ca, mayoro@citywindsor.ca, amarignani@citywindsor.ca, 311@citywindsor.ca

My husband and I attended an information meeting on Wednesday, April 19th at WFCU, concerning a proposal for 9 new apartment buildings on the corner of Banwell and McHugh, the properties in question are in a flood zone, we have lived in this area since 2001, and every time there is a storm, this property floods. There was a berm constructed at the back of our property to maintain flood control. The proposal for building these apartments would remove the berm and the people at the meeting had no answer on how the water would be stopped from coming onto our property. When asked about flooding his answer was" Oh you can call 311". There is a purpose for this berm. Was there a floodplain study done? There are many animals living in this area and would be disrupted by this endeavour. Was there an environmental study done? The increase in traffic of 744 plus apartments would put undue stress on our roads and sewers, there are two rest homes on this street, one arena, and one High School. This street can not afford any more traffic. When asked about the increase another person at the meeting said there wouldn't be more than roughly 30 cars increase in traffic. An increase of over 1000 more residents is not doable. After talking to several residents, we were all told the same thing at the time of purchase.

- 1....No building can be built higher than 2 stories behind us.
- 2....The building behind us would be a small office-type structure.

We don't want a multi-plex building behind us, we want the greenery saved. We don't want the berm removed.



If you forward this, PLEASE REMOVE all email addresses before you send it and use BCC when forwarding to several people at once.

"BE KIND TO OUR EMAIL FRIENDS"

Neighbourhood, South < southneighbourhood@dillon.ca>

Mon, May 1, 2023 at 12:44 PM

Cc: mayoro@citywindsor.ca, amarignani@citywindsor.ca, 311@citywindsor.ca

We would like to thank you for taking the time to reach out to us with your concerns.

We acknowledge the many concerns raised regarding the proposed multi-unit residential buildings. Our team will be taking into consideration the thoughts shared during the Public Information Centre as well as the comments received through email and telephone.

The concerns relating to flooding, the berm, wildlife, and traffic have been noted. These concerns will be taken into account during the City's review of the application.

As per City requirements, a Stormwater Management Report, a Natural Features Inventory & Preservation Study, and a Traffic Impact Study (TIS) have been completed for the sites. The supporting materials associated with this proposal will be available on the City's website (For Residents > Planning > Land Development > Development Applications > Current Development Applications), at the time the City determines the application submission to be complete.

Future public meetings and information about this proposed development will be the responsibility of the City of Windsor as required by the Planning Act.

Please don't hesitate to reach out to our team, your City Councilor, and the City Planner on file with any other comments or concerns.

Thank you,

Theresa [Quoted text hidden]



Banwell & McHugh development

2 messages

Fri, Apr 21, 2023 at 5:09 PM

To: "southneighbourhood@dillon.ca" <southneighbourhood@dillon.ca>

Hi Theresa, I own one of the townhouses on Questa Dr, but I was unable to attend the information centre meeting on Wednesday night at WFCU Centre.

I'm writing to see if there is any new information from that meeting that you can share with me.

Thanks,

Neighbourhood, South <southneighbourhood@dillon.ca>

Mon, May 1, 2023 at 12:56 PM

We would like to thank you for taking the time to reach out to us.

At this time, there is no new information to share. As per City requirements, there are a number of supporting studies (i.e. stormwater management report, Traffic Impact Study, and Shadow Impact Study) that will be completed for the sites. The materials associated with this proposal will be available on the City's website (For Residents > Planning > Land Development > Development Applications > Current Development Applications), at the time the City determines the application submission to be complete.

Future public meetings and information about this proposed development will be the responsibility of the City of Windsor as required by the Planning Act.

Please don't hesitate to reach out to our team, your City Councilor, and the City Planner on file with any other comments or concerns.

Thank you,

Theresa

[Quoted text hidden]



(no subject)

2 messages

To: southneighbourhood@dillon.ca

Mon, Apr 24, 2023 at 1:08 PM

Hello,

I am

I attended the meeting about the proposed changes to Banwell Road.

This is a very very bad plan in my estimation. I am very much against it.

The three existing apartment buildings on Banwell are already causing problems with parking. Not enough parking spots for the tenants, they are parking on Questa Drive as well as on other parts. I hear now they are even parking right in the parking spots that were installed for the people using the kids playground. So now your plan is to put in 9 more buildings and you have come up with the bright idea of providing 1.3 car space for each apartment. I suspect that the majority of people living in the proposed apartments will not be retirees but working people and many apartments will have two car owners. Can you kindly give us a clue where all those cars are going to park?

This area of Banwell was not made to cope with so many people and so much traffic. This area of Banwell would need to be renamed Concrete Jungle, because that is how it will look. Twelve apartment buildings in one small area. Give me a break. This plan is probably the worst one Coco has ever come up with.

Also I see on the plans you have listed landscaped open spaces, you have put that in writing but all the spaces I can see are parking spots apart from the tiny landscaped drawing for the Respite Home and the Business space.

The area at the back of my house is the home of geese, ducks, pheasants, wild turkeys, just 3 days ago we had two deer and their fawn, I doubt you give a flying fig as to where these animals move to now as you are taking up more of the green with your horrific building plans, but the residents in this area do care a lot.

Ok, now lets get down to probably the biggest headache for us local residents. FL OODING.

Questions were asked at WFCU about how to handle the big problem of the berm and the fact that the apartments and parking spots will all be a higher level than our homes and our lots. I questioned Kyle? and was astonished to learn, he was there with all the info but when the subject of the berm came up he saide he had not seen it. He then said the berm will be removed ??????? He assured us we would have no flooding and came up with a load of gobbledegook of the parking lot being made to handle the water ?????? Also, why are the 48 garages positioned by the berm, is the plan they protect us from flooding? I am amazed at how unrealistic this whole plan is.

Just stick in 9 more apartment buildings and ruin the neighbourhood.

Seven years ago, along with a lot of areas of Windsor, we had severe flooding here. I live in a block of four houses and we all flooded, along with many on this road. Coco built these houses so obviously did a poor job of safely preparing the area for construction, so forgive me if I am sceptical of taking the word of Kyle? on this matter.

Well thats it, I look forward to your reply.

Neighbourhood, South <southneighbourhood@dillon.ca>

Mon, May 1, 2023 at 2:45 PM

We would like to thank you for taking the time to reach out to us with your concerns.

We acknowledge the many concerns raised regarding the proposed multi-unit residential buildings. Our team will be taking into consideration the thoughts shared during the Public Information Centre as well as the comments received through email and telephone.

The concerns relating to parking, traffic, wildlife, and stormwater management have been noted. These concerns will be taken into account during the City's review of the application.

As per City requirements, a Traffic Impact Study (TIS), Natural Features Inventory and Preservation Study, and Stormwater Management Report have been completed for the sites. The supporting materials associated with this proposal will be available on the City's website (For Residents > Planning > Land Development > Development Applications > Current Development Applications), at the time the City determines the application submission to be complete.

Future public meetings and information about this proposed development will be the responsibility of the City of Windsor as required by the Planning Act.

Please don't hesitate to reach out to our team, your City Councilor, and the City Planner on file with any other comments or concerns.

5/3/23, 4:49 PM

Thank you,

Theresa [Quoted text hidden]



att: Theresa O'Neill

2 messages

Wed, Apr 26, 2023 at 10:25 AM

To: "southneighbourhood@dillon.ca" <southneighbourhood@dillon.ca>

I am concerned about the high rise apartment development proposed for Banwell near McNorton. Please send me a site plan or similar diagram, so I can understand it better. Thank you,

Neighbourhood, South <southneighbourhood@dillon.ca>

Mon, May 1, 2023 at 6:41 PM

We would like to thank you for taking the time to reach out to us with your concern.

We acknowledge the many concerns raised regarding the proposed multi-unit residential buildings. Our team will be taking into consideration the thoughts shared during the Public Information Centre as well as the comments received through email and telephone.

Please find attached to this email a PDF copy of the Notice sent to residents in early April. Included on the second page is the conceptual development plan.

Future public meetings and information about this proposed development will be the responsibility of the City of Windsor as required by the Planning Act.

Please don't hesitate to reach out to our team, your City Councilor, and the City Planner on file with any other comments or concerns.

Thank you,

Theresa

[Quoted text hidden]

1967K

Banwell & McHugh Mixed Use Development - PIC Notice - April 2023.pdf



Attn:Theresa O'Neill, Planner

2 messages

Wed, Apr 26, 2023 at 9:57 AM

To: southneighbourhood@dillon.ca

Project # 225-5144 and 22-5266

Hello,

I am writing to express my deep concern about the proposed development of 744 new residential units, consisting of 11 buildings that will occupy the west side of Banwell Rd from the tracks all the way to Firgrove.

I believe that the three apartment buildings already on that side of the road by Firgrove as well as adding so many more will cause way too much congestion in the area. Where else in the city has there ever been so many buildings as such proposed been built together? What about normal city services- playgrounds for all the kids that will live there, transportation services, schools, etc.

It sounds like a poor plan at this point in time. What is the plan to make it a safe, vibrant community rather than a haphazard plan for a high density residence?

A concerned resident,

Neighbourhood, South <southneighbourhood@dillon.ca>

Mon, May 1, 2023 at 6:35 PM

We would like to thank you for taking the time to reach out to us with your concerns.

We acknowledge the many concerns raised regarding the proposed multi-unit residential buildings. Our team will be taking into consideration the thoughts shared during the Public Information Centre as well as the comments received through email and telephone.

The concerns relating to density, transportation, and provision of adequate City services have been noted. These concerns will be taken into account during the City's review of the application.

As per City requirements, a Traffic Impact Study (TIS) and other supporting studies have been completed for the sites. The supporting materials associated with this proposal will be available on the City's website (For Residents > Planning > Land Development > Development Applications > Current Development Applications), at the time the City determines the application submission to be complete.

Future public meetings and information about this proposed development will be the responsibility of the City of Windsor as required by the Planning Act.

Please don't hesitate to reach out to our team, your City Councilor, and the City Planner on file with any other comments or concerns.

Thank you,

Theresa

[Quoted text hidden]



BANWELL / MCHUGH PROJECT

2 messages

Mon, Apr 24, 2023 at 12:28 PM

To: southneighbourhood@dillon.ca

We were told at the first meeting that the builder would put up a privacy white vinyl fence (up to 12 feet Hello, high) in the back for the people that live on Questa Drive

As you can see on the drawing our house would be the blue box on the right hand side of the drawing on Questa

From the back of our house, approximately how far back would the fence be built? As you can see the greenery is at it's thinnest just behind our house?

regards,



BANWELL: MCHUGH 2.bmp 198K

Neighbourhood, South <southneighbourhood@dillon.ca>

Mon, May 1, 2023 at 1:16 PM

We would like to thank you for taking the time to reach out to us with your concerns.

The drawings that were at the Public Information Centre show the proposed fence behind the existing dwellings to be a board-on-board privacy fence that is 1.8m (5.9 ft) in height. I am unsure how this miscommunication happened; however, I wanted to provide you with the accurate information for your consideration.

The fence is proposed to be built along the existing rear property line. I am unable to provide you with the distance between the back of your house and your rear property line as I do not have access to this information about your property at this time.

Future public meetings and information about this proposed development will be the responsibility of the City of Windsor as required by the Planning Act.

Please don't hesitate to reach out to our team, your City Councilor, and the City Planner on file with any other comments or concerns.

Thank you,

Theresa

[Quoted text hidden]



Information request

2 messages

Mon, Apr 24, 2023 at 9:14 PM

To: southneighbourhood@dillon.ca

Hi Theresa,

I attended your Banwell Development meeting.

Can you please send me a copy of the notice you sent to residents? I am mostly interested in the colour image of the development.

Thanks, and let me know if you have any questions or concerns that would prevent you from sending the information.

Regards,

Neighbourhood, South <southneighbourhood@dillon.ca>

Mon, May 1, 2023 at 2:49 PM

Thank you for attending the Public Information Centre!

Please find attached to this email a PDF copy of the Notice sent to residents in early April.

Future public meetings and information about this proposed development will be the responsibility of the City of Windsor as required by the Planning Act.

Please don't hesitate to reach out to our team, your City Councilor, and the City Planner on file with any other comments or concerns.

Thank you,

Theresa

[Quoted text hidden]



Banwell & McHugh Mixed Use Development - PIC Notice - April 2023.pdf 1967K



North B site Banwell and McHugh

4 messages

Wed, Apr 12, 2023 at 8:24 AM

To: "southneighbourhood@dillon.ca" <southneighbourhood@dillon.ca>

Hello,

Your plans have arrived in my mailbox.

As the planner, I need more details on the area affecting my property line. The back end of the single car garage proposal will be along my backyard. Your orange line is obscuring the amount of green space separating my property from the actual building. This green space poses some questions:

- Will there be a fence along the backside of these garages?
 - What type open or privacy, how high? What material?
 - · Will you have a Shadow Study and Environmental Study for 3 blocks of tree line and the wildlife (birds, turkeys, deer) associated with it that will be disappearing with this entire project available for the Apr 19 meeting? Where can I get access to these online before the meeting.
- . I noticed narrow green space between the garages, will people be able to walk between them into my yard?
- How will power be delivered to these garages underground or overhead with power lines stretching over my property line? With the push for EV, what are the plans for EV charging options in the parking lot and garages?
- There is also a word to small to see under the "RA" in GARAGES, what is this word?
- Where and what type of lighting is planned for the parking lots? These will now be shining into my back windows.

We have seen many overflow people parking on our road (Questa) down by a similar development on Firgrove and Banwell. If there is no fence along this back line, I foresee people cutting through across my property to park on my street or even let pets wander on my property.

Its sad with all the new talk about climate change and Carbon emissions, you elect to decimate 3 blocks of trees that actually recycle Carbon in favour of a concrete parking lot jungle full of carbon emitting vehicles.

Just so you can see the view I won't have anymore.



Mon, Apr 17, 2023 at 4:51 PM

We would like to thank you for having taken the time to contribute your thoughts to the discussion.

Due to the scale of the concept plan that was shared with you, some of the details are difficult to see clearly. A larger scale copy of the concept plan, with all details being legible, will be available at the Public Information Centre (PIC) on Wednesday from 6:00pm - 8:00pm at the WFCU Centre.

Ahead of the meeting, we wanted to provide you with information about the amount of green space proposed between your backyard property line and the rear of the proposed single car garages. The width of this space is 2.8 meters (9.2 ft). Further, the small word under the "RA" in GARAGES is '204.8m', which is the length of the rear property line.

To answer your initial question, yes, there will be a fence along the backside of the proposed single car garages. The fence is proposed to be board-onboard (providing privacy) and be 1.8 meters in height. The space between the rear of the proposed single car garages and the rear of your property line/proposed fence is not designed to be used as leisure space by future residents. The proposed 1.8 meter high board-on-board fence will further preclude people being able to walk into your yard.

The graphics from the Shadow Impact Study will be available for viewing at the PIC on April 19. The supporting materials for this proposed development application, including the full Shadow Impact Study and the Natural Site Features Inventory & Preservation Study, will be available on the City's website once the application is submitted and deemed complete by the City. The application is not yet deemed complete.

We've noted your other concerns regarding hydro, EV charging stations, and the type of lighting in the parking lots. Along with holding a PIC, we are working on preparing an engagement summary of all of the comments and concerns raised about the proposed development and at the meeting. The engagement summary will be available as part of the public record.

Please don't hesitate to reach out to our team, your City Councilor, and the City Planner on file with any other comments or concerns.

Thank you!

Kindly,

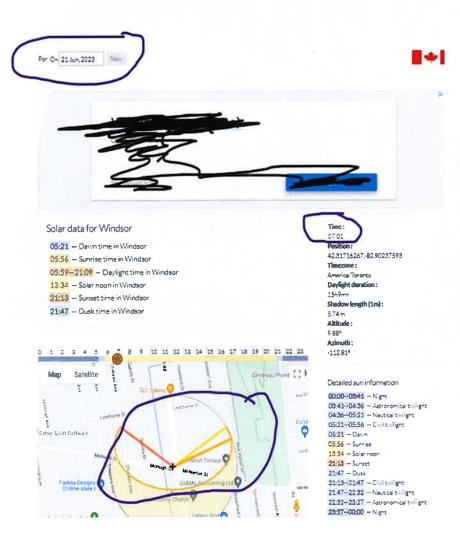
Theresa [Quoted text hidden]

Tue, Apr 25, 2023 at 10:46 AM


To: "southneighbourhood@dillon.ca" <southneighbourhood@dillon.ca>

Please check this website that shows the sun position/azimuth.

https://sun-direction.com/city/13531,windsor/



In particular, when you insert Jun 21, 2023 @ 0700, the suns position (dark orange line) is absolutely no where near where your shadow charts depict it to be. Your charts show the sun to be well to the North, almost parallel to Banwell road according to the Shadow picture. (I've rotated your chart to a similar orientation to compare maps.



[Quoted text hidden]



01014CD3DB4E41669E5D47B94C1B4369.jpg 1202K

To: "southneighbourhood@dillon.ca" <southneighbourhood@dillon.ca>

Thu, Apr 27, 2023 at 2:23 PM

In addition to the email below. We have additional questions on to the location of Garbage site location for this project.

As we are requesting a minimum 10 ft high privacy vinyl fence along the Questa and Chateau homes, we do not want a garbage storage bin right behind our homes either.

This concern is based on the location of garbage storage bins on the existing 3 buildings on Banwell and FirGrove. They are at the back of the parking lot, but no ones lives there, it is just a forested area. (see below)



[Quoted text hidden]



East Riverside - South Neighbourhood - Mixed use development

1 message

Wed, May 3, 2023 at 9:27 PM

To: southneighbourhood@dillon.ca

Attention Theresa O'Neill (Planner),

I am emailing my concerns to express my disagreement with this project. We attended the residents meeting on April 19, 2023 and spoke with multiple employees from Dillon Consulting Ltd. We received information regarding the East Riverside - South Neighbourhood - Mixed use development, and we would like to share our concerns.

We believe that the 2 buildings at the back of the property positioned closer to the houses are too high. We think the 2 buildings along Banwell are fine however, the 2 taller buildings are too much.

We feel as though 4 apartment buildings will create way too much traffic and that there will not be enough parking for the residents. We would not appreciate these residents parking on our streets and having access to walk through paths along the tracks. If this project is to move forward we would like a fence that extends the entire perimeter of the property with zero access other than the parking entrance. Our side streets are already over crowded with cars and very busy with the amount of residents living in the area already. More residents in the area would also increase the traffic volume on McHugh which is a school bus route. Vehicles are already going through the school bus lights daily when activated while boarding and deboarding students.

We would like a fence in order to block access and maintain privacy. We would appreciate a nice vinyl fence in order for our house to keep its value and the neighborhood looking nice.

We would like to minimize the parking lot lighting and the lights shining into our back yards and homes. We often have our windows open and excess lighting would not be good for sleeping.

The field in which you are considering building on is constantly flooded. There is no way our properties will not flood due to this project. The land will definitely have to be built up and flooding problems will more than likely occur. The City of Windsor has more than enough flooding issues in the Riverside area. This field is also home to wildlife. Animals like deer, coyote, rabbits, turkey, pheasants and hawks are frequently seen in the area.

We have a pool and the shadow images shown at the meeting were far from accurate. The shade will cause some heat issues for our pool which will in turn will decrease our use of our pool.

Garbage and recycle will be an issue as well. All those buildings means more residents and more garbage. Enclosed garbage areas would be a necessity, preferably inside the building, to prevent rodents and to keep the neighborhood clean. If there are dumpsters in the plan for outside they will be positioned at the rear of the apartment, which means close to our yards and this is not acceptable.

Thank you for listening to our concerns. Please feel free to contact us if you have any questions or would like to address any of these issues with us.

Sincerely,



Appendix F

Record of Attendance and Location Map



East Riverside - South Neighbourhood - Mixed Use Development

Residents Meeting – April 19, 2023

NAME (PLEASE PRINT)	MAILING ADDRESS	POSTAL CODE
	2325 Luxuny	N8P 159
	2500 Chateon	N8PIW2
	1772 Clateau	
	11325 FIRGROVE DR.	N88 114
	- 2612 Chateau	N8PIN3
	Categ 350 cily hall	
	2548 Chuseau ave	NSP INZ
	2152 QUESTA DR	NSP INS
	2337 Chateau	
	2189 Questa Dr.	N8P IN8





East Riverside – South Neighbourhood – Mixed Use Development

Residents Meeting - April 19, 2023

ME (PLEASE PRINT)	MAILING ADDRESS	POSTAL CODE
	2079 Questa DR.	N8P IN8
	1812 Questa Dr.	NOPIMS
	1952 Questa Dr.	NSP INS
	2104 QUESTA Dr	N8F INg
	2152. QUESTA DR.	,=
	1732 BANWELL RD.	N8P 1P4
	1732 BANWELL RD	NSPIPY
	2596 Chateau tve	NB4 1N2
	2164 QUESTA DR	NSP INS
	2164 QUESTA DR	NSP INS



East Riverside - South Neighbourhood - Mixed Use Development

Residents Meeting - April 19, 2023

NAME (PLEASE PRINT)	MAILING ADDRESS	POSTAL CODE
NAINE (PLEASE I KIIVI)	2564 Chatean Ave	N8PINZ
	11293 FIREROSE DR.	N801115.
	2501 CHATEAU AVE	NSP INC
	1860 QUESTA DR	WSF IM5
	2388 chertean Are.	Nor IMZ
	1338 Blue Heron Crt	N8P 1M8
	2644 CHARBAU AVE	NOP IN3
		υ, υ,
	2401 chatAu	28P-1N2
	1 1109 Thunderbayy	NBP OCE
	2212 Quseta	

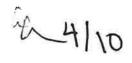
Record of Attendance

East Riverside – South Neighbourhood – Mixed Use Development

Residents Meeting – April 19, 2023

Project #'s: 21-5144, 22-5266





East Riverside - South Neighbourhood - Mixed Use Development

Residents Meeting - April 19, 2023

NAME (PLEASE PRINT)	MAILING ADDRESS	POSTAL CODE
	2072 chatequ	W871N6
	1800 Questa	N8PIM5
	1836 QUESTA.	NORIMS.
	2468 CHATERY	1887 INZ
	2188 Questa	NEP INE
	2188 Questa	N88 IN
	1976 QUESTA	NSP IMS
	2259 QUESTA DR.	N8P /N8
	1988 QUESTA DR.	N8P 1M5
	1829 KIRKLANDAVE	N8P 1L9
	11229 LEUTHORNE ST,	X8P IN6

Record of Attendance

East Riverside – South Neighbourhood – Mixed Use Development

Residents Meeting – April 19, 2023

Project #'s: 21-5144, 22-5266



East Riverside - South Neighbourhood - Mixed Use Development

Residents Meeting - April 19, 2023

NAME (PLEASE PRINT)	MAILING ADDRESS	POSTAL CODE
	2=92 Quest & Dr.	NEPINE
	1824 QUESTA DR	MEP INS
	2068 QUESTA DR	N8P IN8
	2128 Questa De	N881 N8
	2248 Questa DR.	MBP IND
	2223 QUESTA	11
	250L TRHPPERS	NSP INS
	11261 FIRGROVE	N8PIMS
	11256 LEATHORN E	N8PIN8
	1805 Kirkland	N8P 1L9
	1805 Kirkland	N8P IL9

Record of Attendance

East Riverside - South Neighbourhood - Mixed Use Development

Residents Meeting - April 19, 2023

Project #'s: 21-5144, 22-5266



East Riverside - South Neighbourhood - Mixed Use Development

Residents Meeting – April 19, 2023

NAME (PLEASE PRINT)	MAILING ADDRESS	POSTAL CODE
	2085 Chateau Ave, Windsor	N8PIN2
	2532 CHATTERY AVE WINDSOR	N87/N2.
	2067 Chateau WIN ON	N8P 1N6
	11	I (
	11949 Boulder	N87124
	2212 QUESTA 2420 CHAPEAU NE	N86,48
	2628 Chateau Ave	NSP N3
	2512 TRappels	NSP (NY
	2032 Q4ESTA	WSPINS

Record of Attendance

East Riverside - South Neighbourhood - Mixed Use Development

Residents Meeting - April 19, 2023

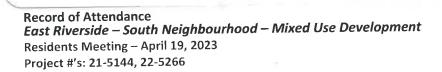
Project #'s: 21-5144, 22-5266



East Riverside - South Neighbourhood - Mixed Use Development

Residents Meeting - April 19, 2023

IAME (PLEASE PRINT)	MAILING ADDRESS	POSTAL CODE
	2272 Questa Da	8
	2008 Jussta Dr	
	2008 Questa Dr 11250 Wandoffe St East	N8P.1J9
	1105 Banwell	NFP 1J3
	2260 QUESTA PR.	NED INE,
	1928 Austa DR	
	1972 QUESTA DR	NSPIMS
	2545 Chatean Ave.	NSP 1N2.
9		







East Riverside – South Neighbourhood – Mixed Use Development

Residents Meeting – April 19, 2023

2086 Questa	N8PIN8
2080 Questa	NBPINS
2090 CHATRA	N8PIND
2044 QUESTA	NEP INS
e 1964 Questa	NSPIHS
11594 Arvilla St	NSP 1L5
2036 CHATEAU OVE.	N8P ING
2020 QUESTA DR.	N8P /N8.
20 ZO QUESTA DR.	NSP INS
	2080 QUESTA DR.



9/10

Record of Attendance

East Riverside - South Neighbourhood - Mixed Use Development

Residents Meeting - April 19, 2023

NAME (PLEASE PRINT)	MAILING ADDRESS	POSTAL CODE
	2525 Trappors Ave	N8P 1N4
	2525 Trappers Ave 2525 Trappers Ave 2270 Charteau	NSP INY
	2270 Chateau	N8P INY
	The second secon	



East Riverside - South Neighbourhood - Mixed Use Development

Residents Meeting - April 19, 2023

NAME (PLEASE PRINT)	MAILING ADDRESS	POSTAL CODE
	1808 Banvell Rd Windsor	NSP. LXI
	315 Gauthier Dr. Tecumsel	N8N ZW3.

