



SANDWICH SOUTH MASTER SERVICING PLAN

#### **DRAFT**

PROPOSED SANITARY TRUNK SEWERS LAYOUT FIGURE 2



STUDY AREA SANDWICH SOUTH SANITARY DRAINAGE AREA LOU ROMANO WATER RECLAMATION PLANT DRAINAGE AREA



PROPOSED INTERNAL **ROAD NETWORK EXISTING SANITARY** TRUNK SEWERS PROPOSED SANITARY TRUNK SEWERS



MAP DRAWING INFORMATION

MAP DRAWING INFORMATION

DATA PROVIDED BY CITY OF WINDSOR 2019, MNRF

2019, TOWN OF TECUMSEH 2019, \*\*ESSEX REGION

CONSERVATION AUTHORITY 2019, \*\*COUNTY OF

ESSEX 2019

MAP CREATED BY:

MAP CHECKED BY:

MAP CHECKED BY:

MAP CHECKED BY:

MAP CHECKED BY:

MAP COORDINATE SYSTEM: NAD 1983 CSRS UTM

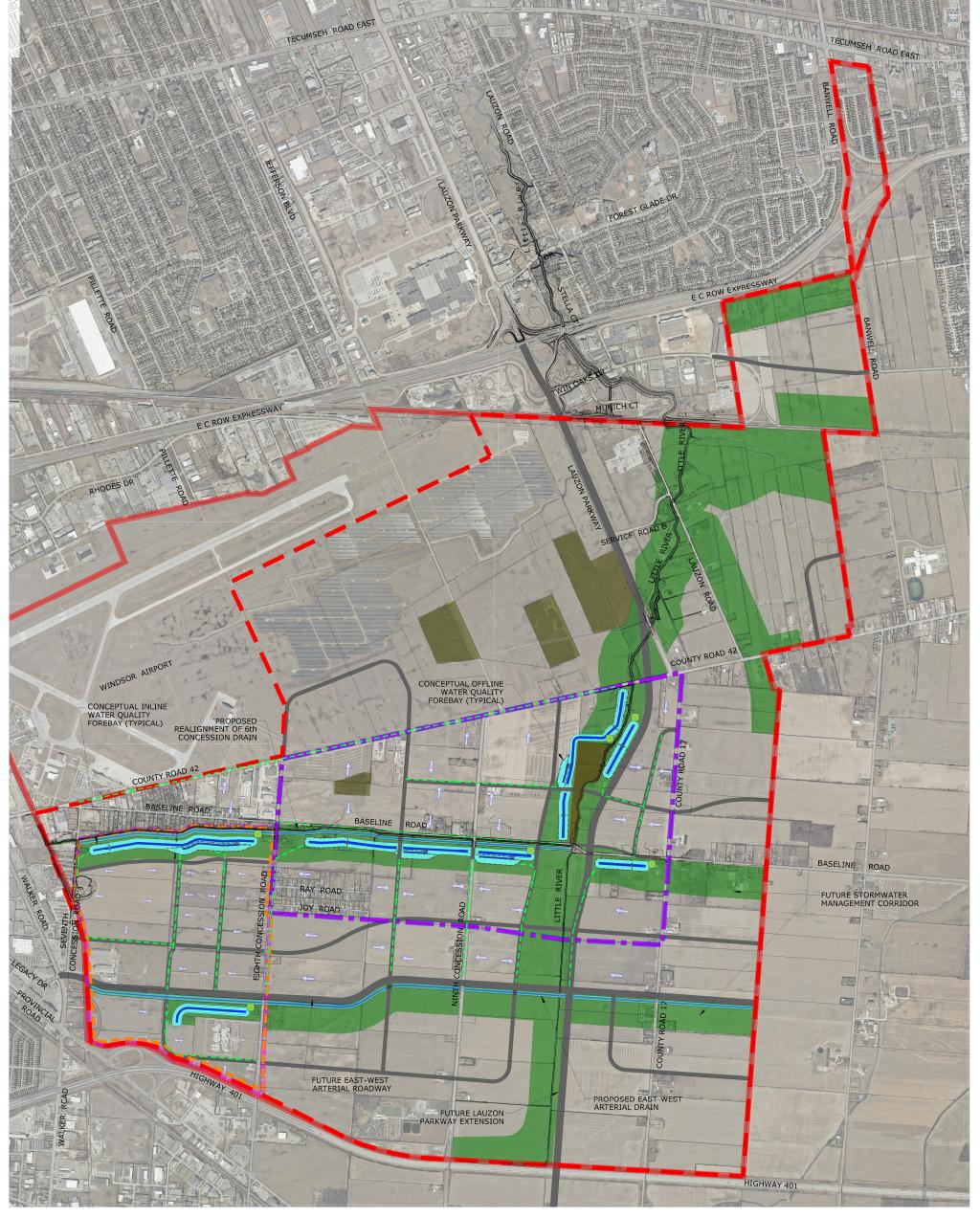
Zone 17N

\*\*CONTROL OR STATE OF THE STATE OF THE

STATUS: DRAFT PROJECT: 19-9817



DATE: September 02, 2021





SANDWICH SOUTH MASTER **SERVICING PLAN** 



FIGURE 3



STUDY AREA



EAST PELTON SPA



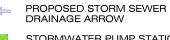
TRUNK STORM SEWER



FUTURE COLLECTOR AND ARTERIAL ROADS OPEN SPACE / STORMWATER MANAGEMENT CORRIDOR



OPEN SPACE / STORMWATER MANAGEMENT CORRIDOR



STORMWATER PUMP STATION



STORMWATER PERMANENT POOL



STORMWATER MANAGEMENT POND - ACTIVE STORAGE



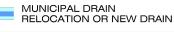
3. FINAL POND/FOREBAY SIZE AND LOCATIONS TO BE FURTHER REFINED THROUGH DETAILED

THE STORMWATER CORRIDORS WILL ACCOMMODATE THE MUNICIPAL DRAIN

REALIGNMENTS, RECREATIONAL TRAILS, PONDS, PUMP STATIONS AND PROPOSED NATURAL HERITAGE AREAS.

2. LAYOUT OF THE PONDS AND OTHER FEATURES

WILL BE REFINED BASED ON FINAL NATURAL HERITAGE SYSTEM RECOMMENDATIONS AND REFINED FUNCTIONAL DESIGNS.

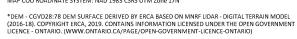




**DILLON** 

CONSULTING

MAP CREATED BY: MAP CHECKED BY: MAP COO ROADINATE SYSTEM: NAD 1983 CSRS UTM Zone 17N



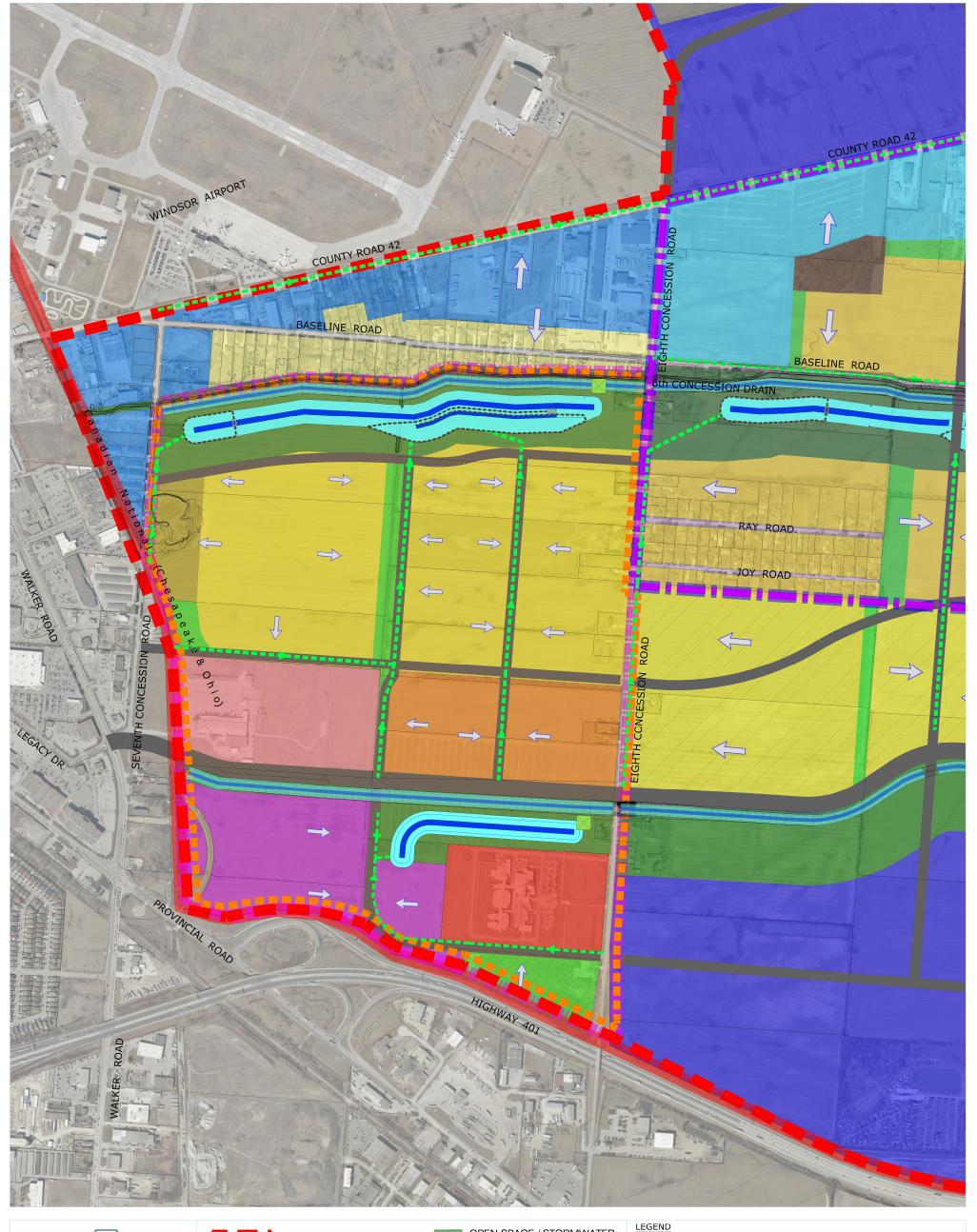
\*\*2019 IMAGERY - THE DIGITAL MAP LAYERS HAVE BEEN USED WITH EXPRESS PERMISSION OF THE CORPORATION OF THE COUNTY OF ESSEX



SCALE: 1:12500 STATUS: DRAFT PROJECT: 19-9817

NOTE

DATE: September 01, 2021





SANDWICH SOUTH MASTER **SERVICING PLAN** 

#### **DRAFT**

**STORMWATER MANAGEMENT STRATEGY** 

**EAST PELTON SPA** 



OPEN SPACE / STORMWATER STUDY AREA MANAGEMENT CORRIDOR PROPOSED STORM SEWER DRAINAGE ARROW EAST PELTON SPA

STORMWATER PUMP STATION CR42 SPA

STORMWATER PERMANENT POOL STORMWATER MANAGEMENT POND - ACTIVE STORAGE

MUNICIPAL DRAIN RELOCATION OR NEW DRAIN

TRUNK STORM SEWER

FUTURE COLLECTOR AND ARTERIAL ROADS

MAP DRAWING INFORMATION:
DATA PROVIDED BY CITY OF WINDSOR 2019, MNRF 2019, TOWN OF
TECUMSER 2019, "SESSEX REGION CONSERVATION AUTHORITY 2019,
"COUNTY OF ESSEX 2019"

MAP CREATED BY:
MAP CHECKED BY:
MAP COO ROADINATE SYSTEM: NAD 1983 CSRS UTM Zone 17N \*DEM - CGVD28:78 DEM SURFACE DERIVED BY ERCA BASED ON MNRF LIDAR - DIGITAL TERRAIN MODEL (2016-18). COPYRIGHT ERCA, 2019. CONTAINS INFORMATION LICENSED UNDER THE OPEN GOVERNMENT LICENCE - ONTARIO. (WWW.ONTARIO.CA/PAGE/OPEN-GOVERNMENT-LICENCE-ONTARIO)

\*\*2019 IMAGERY - THE DIGITAL MAP LAYERS HAVE BEEN USED WITH EXPRESS PERMISSION OF THE CORPORATION OF THE COUNTY OF ESSEX

Mixed Use

Natural Heritage

SWM Corridor

// Future Urban

Roads

Airport Solar Farm

Future Employment

Neighbourhood Commercial

Proposed Collector/ Arterial

Open Space/Park Commercial Centre

DATE: September 01, 2021

Sandwich South Project Boundary

Bast Pelton Secondary Plan Area

Low Density Residential

Business Park Type I

Business Park Type II

Existing Employment

Existing Residential

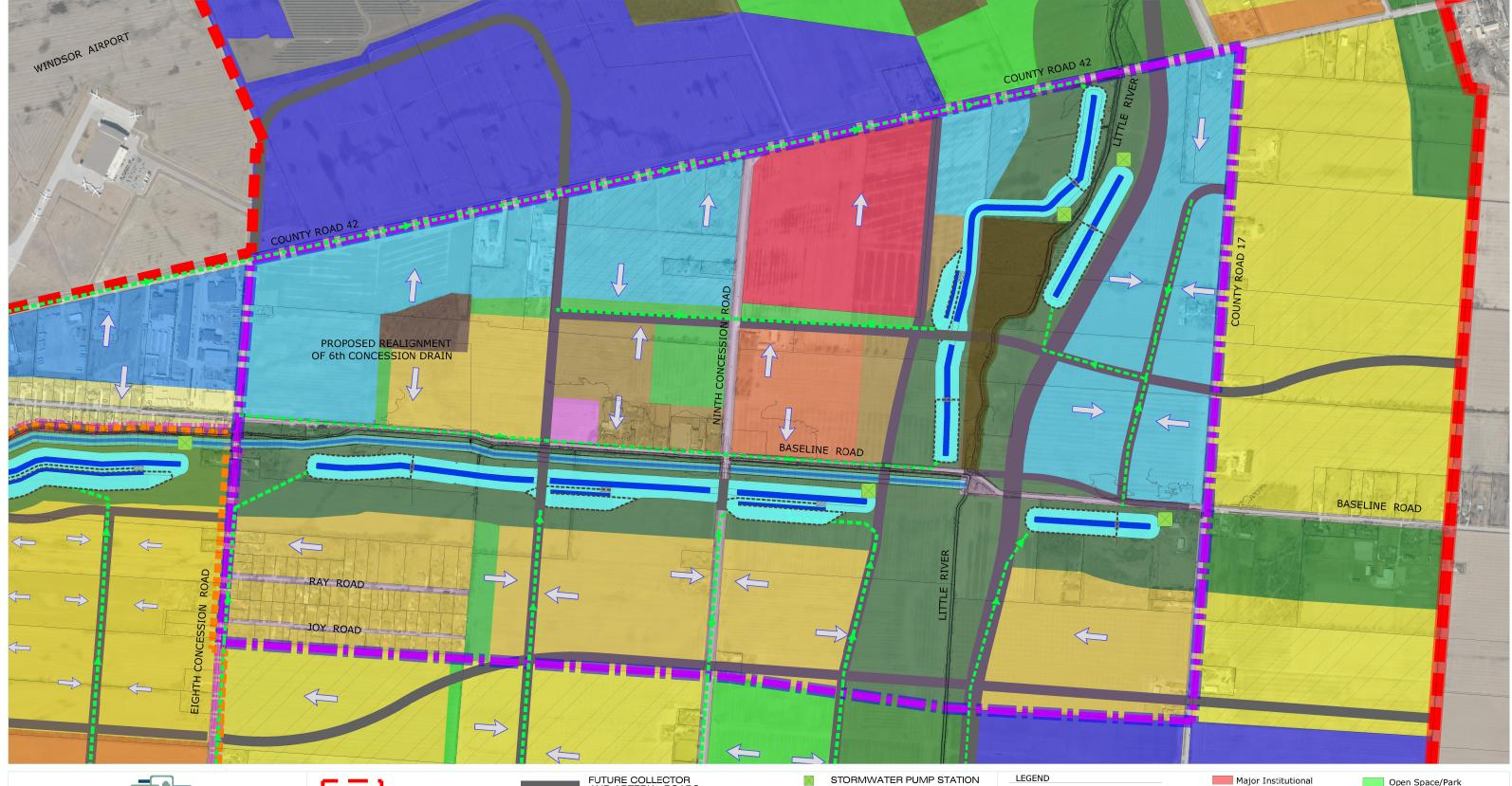
Private Recreation

Minor Institutional

Major Institutional

Medium Density Residential

County Road 42 Secondary Plan Area





SANDWICH SOUTH MASTER SERVICING PLAN

### DRAFT

**STORMWATER MANAGEMENT STRATEGY** 

CR42 SPA

FIGURE 5



STUDY AREA

EAST PELTON SPA

CR42 SPA

WINDSOR ONTARIO CANADA



**DILLON** 

FUTURE COLLECTOR AND ARTERIAL ROADS

OPEN SPACE / STORMWATER MANAGEMENT CORRIDOR

OPEN SPACE / STORMWATER MANAGEMENT CORRIDOR

MAP DRAWING INFORMATION: DATA PROVIDED BY CITY OF WINDSOR 2019, MNRF 2019, TOWN OF TECUMSEH 2019, \*ESSEX REGION CONSERVATION AUTHORITY 2019, \*\*COUNTY OF ESSEX

MAP CREATED BY:
MAP CHECKED BY:
MAP COO ROADINATE SYSTEM: NAD 1983 CSRS UTM Zone 17N

PROPOSED STORM SEWER DRAINAGE ARROW



POND - ACTIVE STORAGE MUNICIPAL DRAIN RELOCATION OR NEW DRAIN

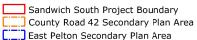
\*DEM - CGVD28:78 DEM SURFACE DERIVED BY ERCA BASED ON MNRF LIDAR - DIGITAL TERRAIN MODEL (2016-18). COPYRIGHT ERCA, 2019. CONTAINS INFORMATION LICENSED UNDER THE OPEN GOVERNMENT LICENCE - ONTARIO.

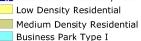
STORMWATER PERMANENT POOL

STORMWATER MANAGEMENT

(WWW.ONTARIO.CA/PAGE/OPEN-GOVERNMENT-LICENCE-ONTARIO) \*\*2019 IMAGERY - THE DIGITAL MAP LAYERS HAVE BEEN USED WITH EXPRESS PERMISSION OF THE CORPORATION OF THE COUNTY OF ESSEX







Business Park Type II



Existing Employment Commercial Centre **Existing Residential** SWM Corridor Private Recreation Airport Solar Farm

Minor Institutional Future Employment Mixed Use Natural Heritage Neighbourhood Commercial



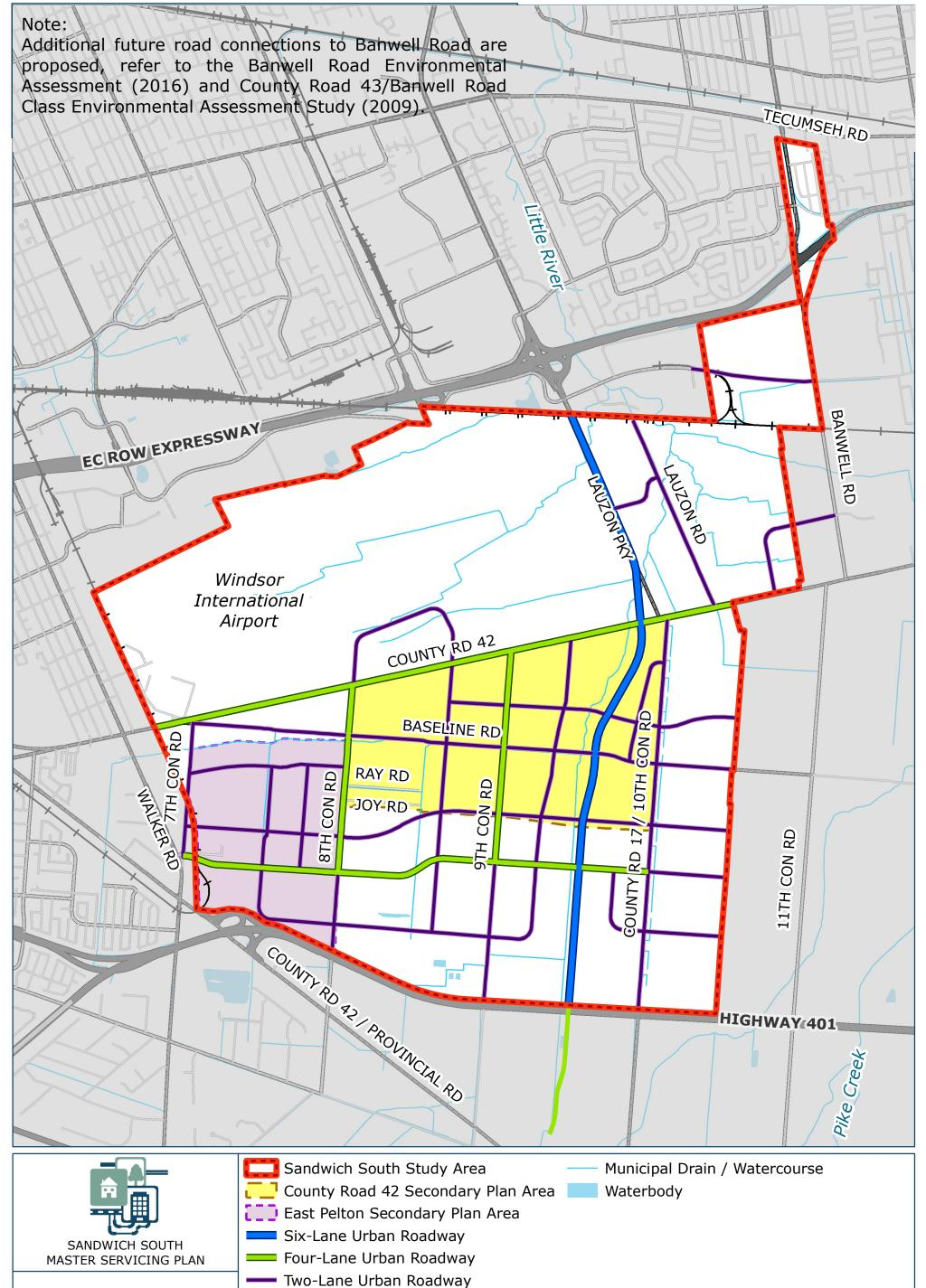


STATUS: DRAFT

SCALE: 1:5000

PROJECT: 19-9817

DATE: September 01, 2021





# **ULTIMATE ROAD NETWORK**

FIGURE 6



DILLON

CONSULTING

MAP DRAWING INFORMATION:
DATA PROVIDED BY CITY OF WINDSOR 2019, MNRF 2019, TOWN OF
TECUMSEH 2019, \*ESSEX REGION CONSERVATION AUTHORITY 2019,
\*\*COUNTY OF ESSEX 2019 MAP CREATED BY: LK MAP CHECKED BY: LH MAP COORDINATE SYSTEM: NAD 1983 CSRS UTM Zone 17N

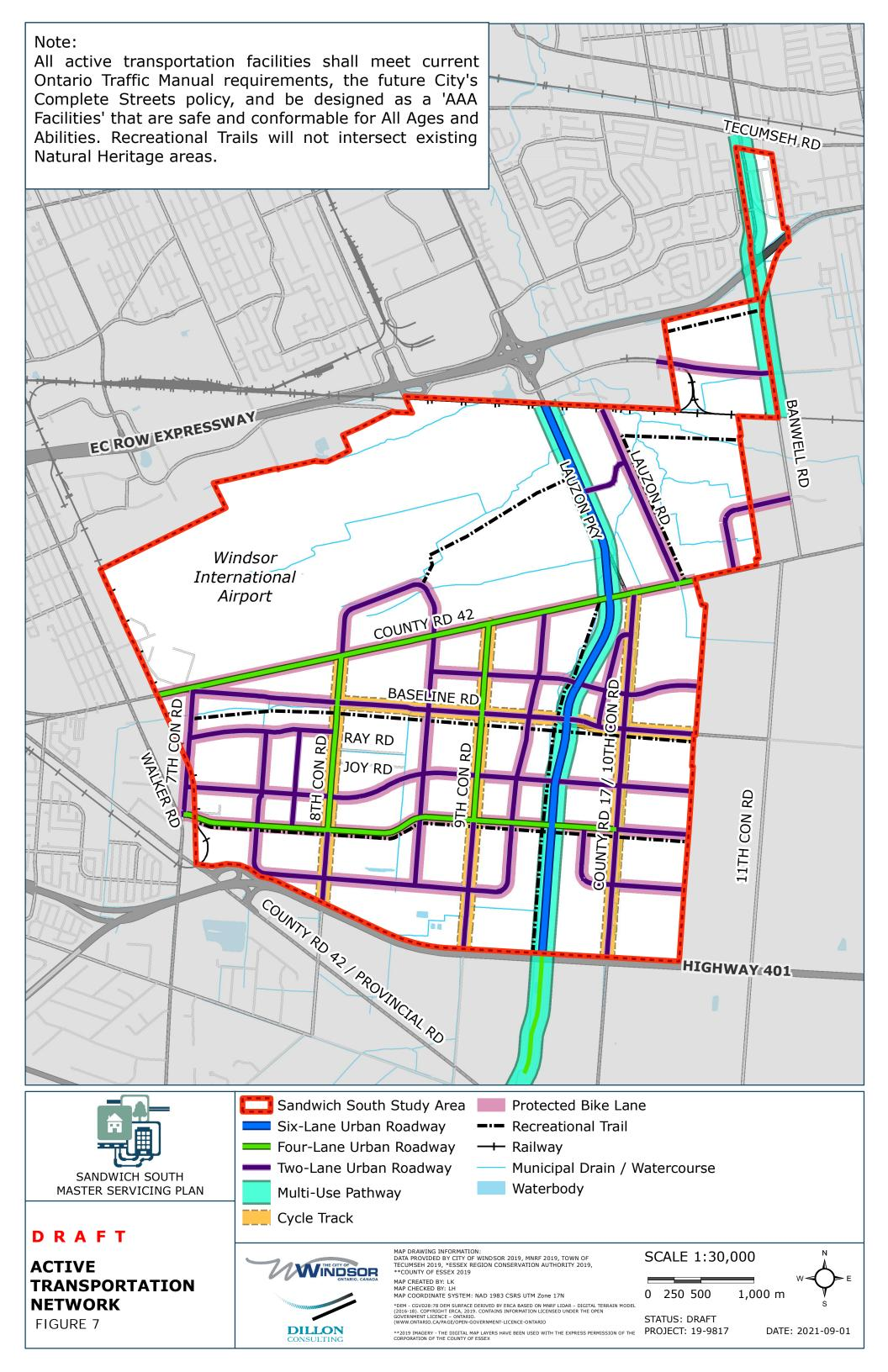
\*DEM - CGVD28:78 DEM SURFACE DERIVED BY ERCA BASED ON MNRF LIDAR - DIGITAL TERRAIN MODEL (2016-18). COPYRIGHT ERCA, 2019. CONTAINS INFORMATION LICENSED UNDER THE OPEN GOVERNMENT LICENCE - ONTARIO. (WWW.ONTARIO.CA/PAGE/OPEN-GOVERNMENT-LICENCE-ONTARIO \*\*2019 IMAGERY - THE DIGITAL MAP LAYERS HAVE BEEN USED WITH THE EXPRESS PERMISSION OF THE CORPORATION OF THE COUNTY OF ESSEX

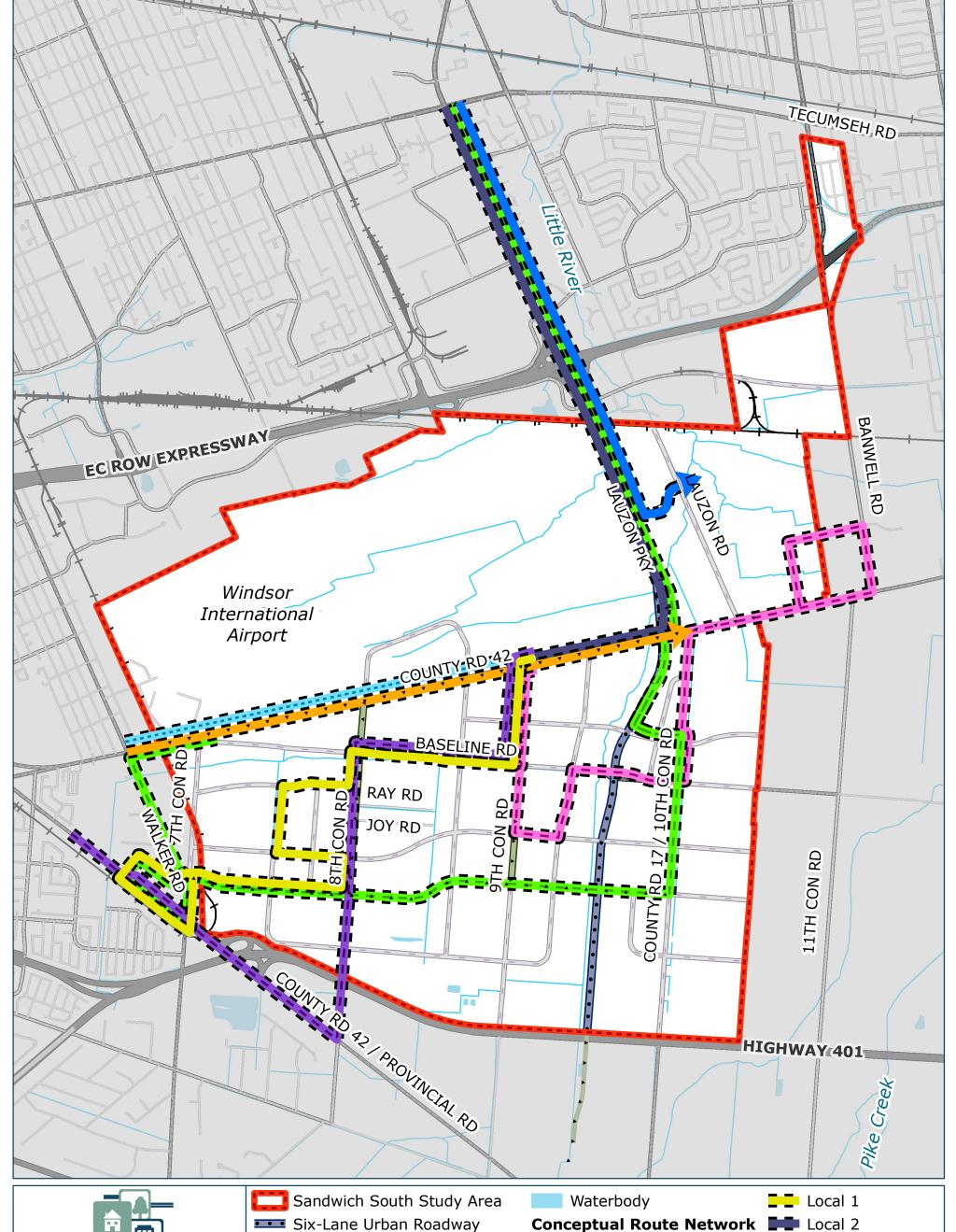
SCALE 1:30,000

250 500 1,000 m

STATUS: DRAFT PROJECT: 19-9817

DATE: 2021-09-01







Four-Lane Urban Roadway Route 160

Two-Lane Urban Roadway

--- Railway Municipal Drain / Watercourse Proute 200

Conceptual Route Network Local 2

Route 15 Route 16

Local 3

Local 4

DRAFT

## **CONCEPTUAL TRANSIT NETWORK**

FIGURE 8



**DILLON** 

CONSULTING

MAP DRAWING INFORMATION:
DATA PROVIDED BY CITY OF WINDSOR 2019, MNRF 2019, TOWN OF
TECUMSEH 2019, \*ESSEX REGION CONSERVATION AUTHORITY 2019,
\*\*COUNTY OF ESSEX 2019

MAP CREATED BY: LK
MAP CHECKED BY: AB
MAP COORDINATE SYSTEM: NAD 1983 CSRS UTM Zone 17N

\*DEM - CGVD28:78 DEM SURFACE DERIVED BY ERCA BASED ON MNRF LIDAR - DIGITAL TERRAIN MODEL (2016-18). COPYRIGHT ERCA, 2019. CONTAINS INFORMATION LICENSED UNDER THE OPEN GOVERNMENT LICENCE - ONTAID.

(WWW.ONTARIO.CA/PAGE/OPEN-GOVERNMENT-LICENCE-ONTARIO

\*\*2019 IMAGERY - THE DIGITAL MAP LAYERS HAVE BEEN USED WITH THE EXPRESS PERMISSION OF THE PROJECT: 19-9817 CORPORATION OF THE COUNTY OF ESSEX

SCALE 1:30,000

250 500 1,000 m

STATUS: DRAFT

DATE: 2021-09-01