KK/

### Windsor, Ontario October 27, 2015

A meeting of the **Windsor Accessibility Advisory Committee** is held this day commencing at 2:00 o'clock p.m. in Room 407, 400 City Hall Square East, there being present the following members:

Wayne Meneguzzi, Chair Peter Best, Vice Chair Councillor Ed Sleiman Surendra Bagga (arrives at 2:08 p.m.) Kathy Iacovone Sheila McCabe (arrives at 2:10 p.m.) Riccardo Pappini (voting – alternate) Robert Williams Nicholas Petro (alternate)

### <u>Regrets received from:</u>

John Azlen Jillian Hotson Chris Lemieux Laurie McMahon

### Guest in attendance:

Brittany Rivard – delegation regarding *Item 5.2* 

### Also present are the following resource personnel:

Heidi Baillargeon, Landscape Architect Mary Ellen Bernard, Manager of Social Policy & Planning Mike Clement, Manager, Parks Department Anne Mullen, Accessibility & Human Rights Manager, University of Windsor Dana Popa, Handi Transit Karen Kadour, Committee Coordinator

### 1. CALL TO ORDER

The Chair calls the meeting to order at 2:01 o'clock p.m. and the Committee considers the Agenda being Schedule "A" *attached* hereto, matters which are dealt with as follows:

### 2. <u>ELECTION OF VICE CHAIR</u>

The Committee Coordinator calls for nominations from the floor for the position of Vice Chair. S. McCabe nominates P. Best and is seconded by R. Pappini. The Committee Coordinator asks if there are further nominations from the floor for the position of Vice Chair. Seeing none, the Committee Coordinator asks P. Best if he accepts. P. Best accepts.

Moved by S. McCabe, seconded by R. Pappini,

That Peter Best **BE ELECTED** Vice Chair of the Windsor Accessibility Advisory Committee for the term ending December 31, 2015.

Carried.

### 3. <u>DECLARATIONS OF CONFLICT</u>

None disclosed.

### 4. <u>ADOPTION OF THE MINUTES</u>

Moved by K. Iacovone, seconded by Councillor Sleiman,

That the minutes of the Windsor Accessibility Advisory Committee of its meeting held July 8, 2015 **BE ADOPTED** as presented.

Carried.

### 5. **BUSINESS ITEMS**

### 5.1 Update on Recently Funded Accessibility Projects

H. Baillargeon advises the "Rock N Ship" playground equipment installed in Jackson Park will be available for use by the public this week. She thanks WAAC for their contribution of this playground equipment. A photo of the "Rock N Ship" playground equipment located in Jackson Park is *attached* as Appendix "A".

Documents entitled "Welcome to Mitchell Park Open House" and "Welcome to Stodgell Park Open House" are *attached* respectively as Appendix "B" and Appendix "C".

H. Baillargeon provides the proposed designs for Mitchell Neighbourhood Park Re-Development. In terms of Mitchell Park, she reports the top park amenities requested by the public includes shelter, accessible playground, trees, benches, lighting, walking paths/trail/sidewalks, public washrooms, splash pad, picnic areas, sports court, bike racks, etc.

P. Best requests contrasting pathways.

A. Mullen suggests accessible raised beds in community gardens.

H. Baillargeon provides the proposed designs for Stodgell Neighbourhood Park Re-Development. Amenities most requested by the public includes shelter, drinking fountains, playground, picnic area, public washrooms, walking path, lighting, benches, trees, and trash receptacles.

In response to a question asked by Councillor Sleiman regarding if consideration has been given to solar lighting, M. Clement responds this can be considered if the cost of solar decreases.

In terms of Stodgell Park, S. Bagga proposes more areas of sidewalks as the current sidewalk is located on the perimeter of the park.

H. Baillargeon asks WAAC to provide a methodology regarding how to reach out to families in need and to provide amenities to suit those needs. P. Best proposes she contact churches, organizations and service clubs to provide awareness of the upcoming public meetings to be held.

### 5.2 Discussion regarding Accessible Buildings/Services

Brittany Rivard is present to provide information relating to accessibility issues. She indicates she has experienced difficulty in accessing some businesses due to inaccessible doors (no push button access) and expresses concern some door widths are not sufficient for a wheelchair.

S. Bagga states under the Building Code, the Zoning By-law and the AODA, there are accessible requirements for new buildings. He notes however, in terms of older buildings, there are no requirements to retrofit under the AODA.

A. Mullen advises she previously sat on an Accessibility Committee in another municipality and letters were sent to businesses to provide education relating to accessible businesses.

N. Petro suggests that stickers be given to businesses as an incentive to ensure accessibility in their establishments.

S. McCabe proposes contacting the University of Windsor Business School to assist in developing ideas and to craft a letter to be sent to businesses.

It is generally agreed a subcommittee be struck to address promotion of WAAC and to develop an incentive program for businesses.

Moved by K. Iacovone, seconded by S. McCabe,

That a WAAC Promotion and Incentive Subcommittee **BE STRUCK** consisting of N. Petro, S. McCabe, K. Iacovone and A. Mullen for the purpose of promoting WAAC and to develop an incentive program to ensure accessible businesses.

Carried.

The Chair thanks B. Rivard for bringing her concerns to WAAC.

### 5.3 Determining New Projects/Events for 2016

This matter is deferred to the next meeting of WAAC.

### 6. **DATE OF NEXT MEETING**

At the call of the Chair.

### 7. <u>ADJOURNMENT</u>

There being no further business, the meeting is adjourned at 3:16 o'clock p.m.

CHAIR

### COMMITTEE COORDINATOR

### AGENDA WINDSOR ACCESSIBILITY ADVISORY COMMITTEE held Tuesday, October 27, 2015 at 2:00 o'clock p.m. Room 407, 400 City Hall Square East

### 1. CALL TO ORDER

### 2. <u>ELECTION OF VICE CHAIR</u>

### 3. <u>DECLARATIONS OF CONFLICT</u>

### 4. ADOPTION OF THE MINUTES

Adoption of the minutes of the meeting held July 8, 2015 (previously distributed).

### 5. <u>BUSINESS ITEMS</u>

### 5.1 Update on Recently Funded Accessibility Projects

### 5.2 Discussion regarding Accessible Buildings/Services


What can the WAAC Committee do to promote/encourage businesses to enhance the accessibility of their facilities/services.


### 5.3 Determining New Projects/ Events for 2016

### 6. DATE OF NEXT MEETING

To be determined.

### 7. <u>ADJOURNMENT</u>








### PURPOSE OF MEETING

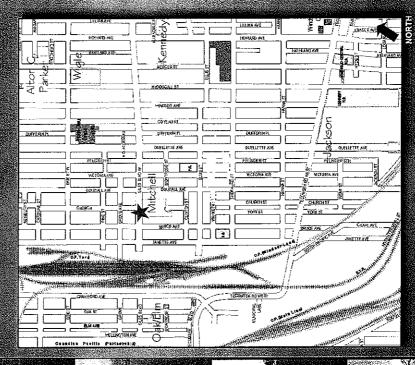
- NEIGHBOURHOOD PARK RE-DEVELOPMENT BASED ON SURVEY RESULTS COLLECTED TO DATE PRESENT PROPOSED DESIGNS FOR MITCHELI
- · COLLECT PUBLIC INPUT TO FINALIZE PLANS · COULECT FURTHER INFORMATION AND SHARE IDEAS

- ANSWER QUESTIONS





### LOCATION KEY PLAN




### HISTORY

Mitchell Park Commonly known as Mitchell Park Church Street Park Location South of Giles Boulevard West of Church Street Propenty acquired 1918 Size 4.6 Acres Official designation Neighbourhood park Named in Poneur of Frank J. Mitchell. Windsord Cher Magistrate from 1924-1926. The original four-acte site was purchased from Robert Gray and John Ken. In 1918. The \$18.575 purchase was financed through a \$70,000 debenture issue. Which also allowed the City to acquire additional park sites throughout Windsor. In 1944, the City acquired four additional lots, expanding the

park to its present size. Known for years as Church Street Park. a cul-de-sac was created in 1968 when part of Church Street was closed off. In 1974, an athletic field was established at the park. Presently, Mitchell Park is a multi-purpose neighbourhood park, with an one shorts field baskethall court famils courts

Presently, Mitchell Park is a multi-purpose neighbourhood par with an open sports field, basketball court, tennis courts, playground area, lighting and parks building. MITCHELL PARK RE-DEVELOPMENT



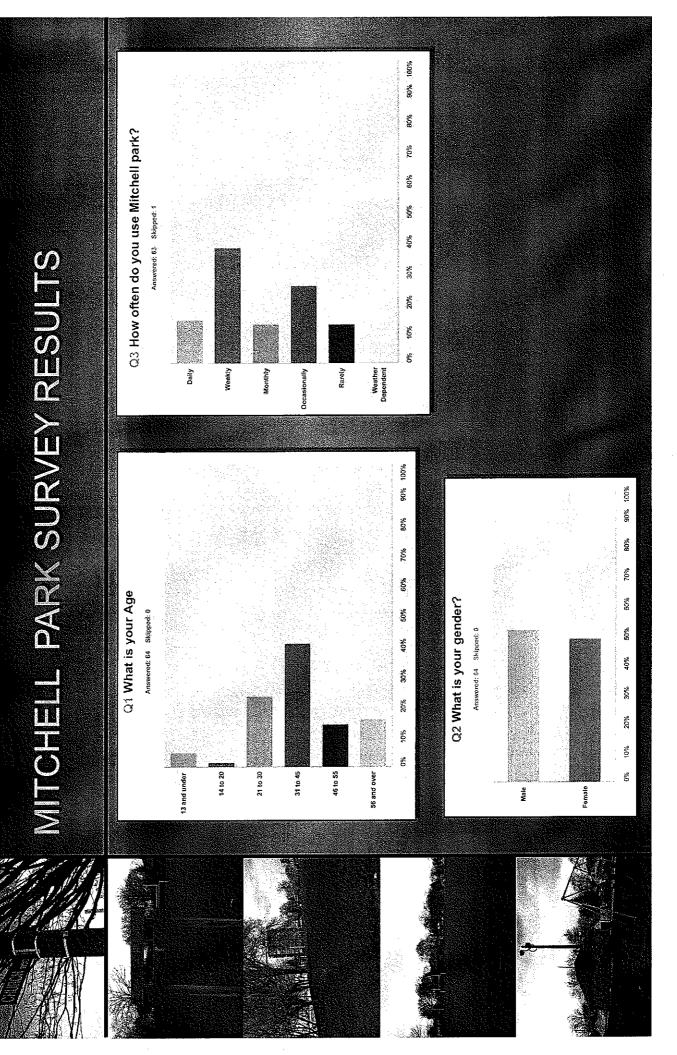





### NEIGHBOURHOOD PARK REDEVELOPMENT PROCESS INVENTORY AND ANALYSIS OF EXISTING CONDITIONS PUBLIC CONSULTATION MEETING #1

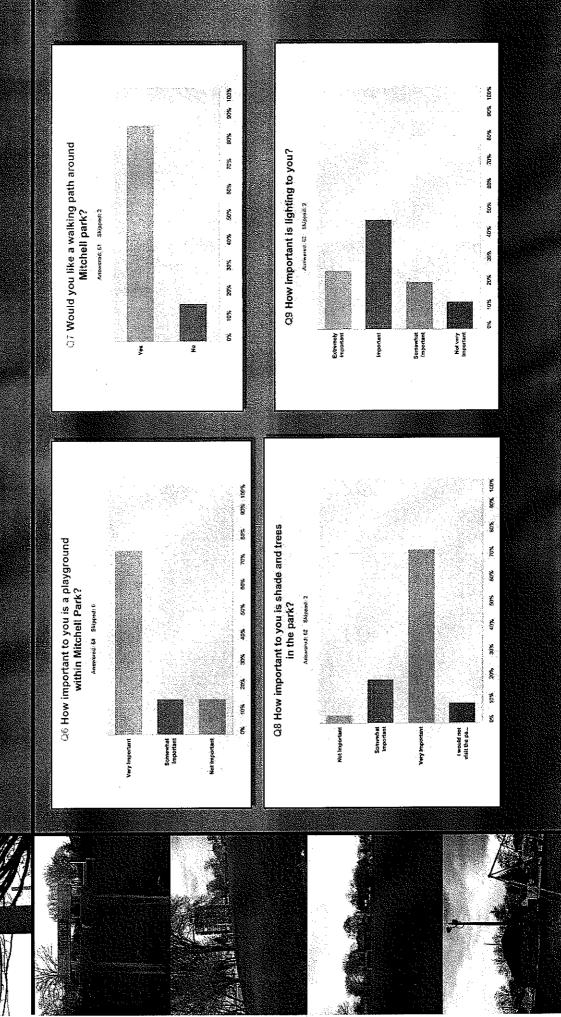
- PUBLIC CONSULTATION DESIGN REVIEW MEETING #2 (FALL 2016) · PRELIMINARY CONCEPTUAL DESIGN
- · FINAL MASTER PLAN
- PRELIMINARY COST ESTIMATES/ PHASING · REPORT TO COUNCIL (MEETING #8))
- IMPLEMENTATION PHASING AS PER CAPITAL BUDGET



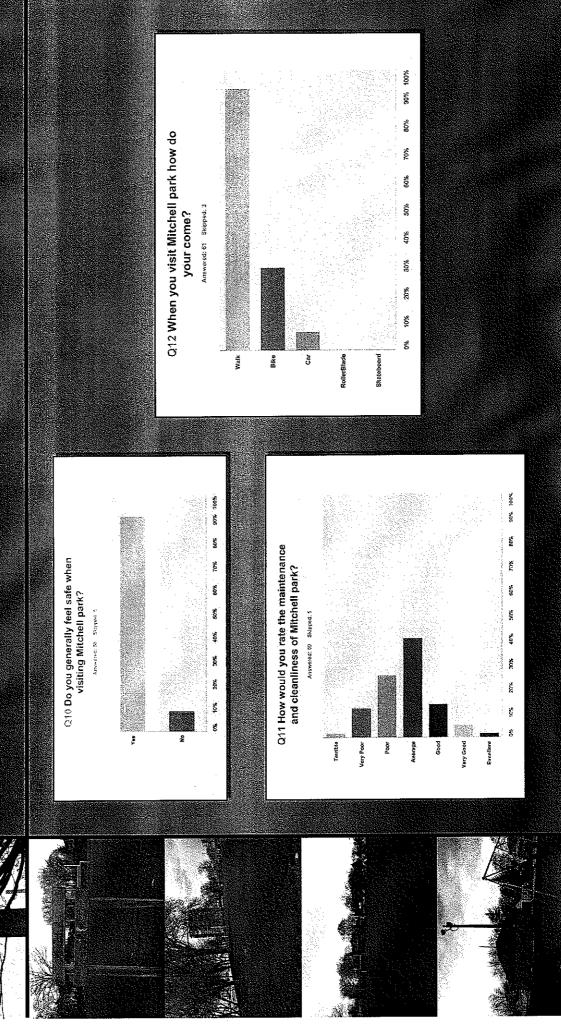




MITCHELL PARK SURVEY RESULTS








MITCHELL PARK SURVEY RESULTS

	TOP PARK AMENITIES	RANKED	<b>ISO</b> O
	• SHELTER	98.44%	\$ 150,000
	ACCESSIBLE PLAYGROUND	84.333%	\$ 250,000
	• TREES	76.13%	\$12.000
	- BENCHES	<b>75.00%</b>	5.32,000
	<b>JUCHTING</b>	73.44%	\$ 150,000
	· WALKING PATHEMPRALISIDEWALKS	-93.79%s	\$ 35,000
	- PUBLIC WASHROOMS SPLASHPAD	<b>31.13</b> %	\$ 350,000
	- PICNIC AREAS	GA 00%	310,000.
	-SPORTS COURT	54,69%	§ 50,000
	BIKE RACKS	56.25%	\$ 3,000
	TENNIS COURTS	48.44%	\$ 30,000
A.	SOCCER FIELD	45.31%	\$ 10,000
	COMMUNITY GARDEN	46.88%	\$ 10,000


- 3



## MITCHELL PARK RE-DEVELOPMENT








all types of recreation, social and cultural activities




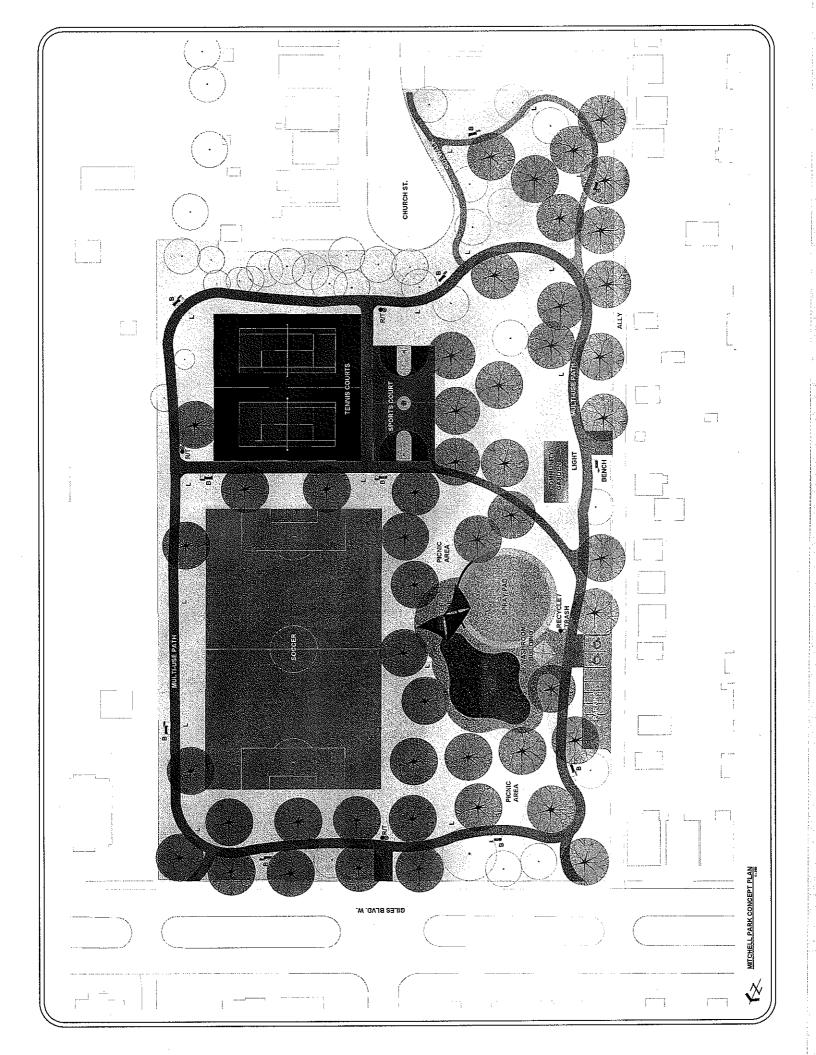
for all age groups and physical abilities. Naighbourhood parks are designed to serve as a local gathering spage and provide residents enjoyment of a diverse population. They provide opportunities for Neighbourhood parks are designed for both active and passive ention and labure opportunities. They are geared toward the specific needs of the neighbourhood that creates a sense of place with a variety of amonities, including children's playgrounds, athletic fields, walking trails/pathways and are developed for the


## WITCHELL PARK RE-DEVELOPMENT


### YOUR FUTURE PARK













### PURPOSE OF MEETING

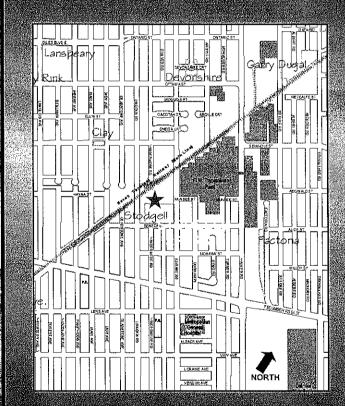
NEIGHBOURHOOD PARK RE-DEVELOPMENT BASED ON SURVEY Results collected to date PRESENT PROPOSED DESIGNS FOR STODGEL

A COLLECT FURTHER INFORMATION AND SHARE IDEAS COLLECT PUBLIC INPUT TO FINALIZE PLANS

ANSWER QUESTIONS

### STODGELL PARK RE-DEVELOPMENT

### LOCATION KEY PLAN



### HISTORY

### Stodgell Park


Location: Corner of Kildare Road and Seneca Street

Property adquired 1921

### -Aereage, 5499


CEREAL Designation: Neighbourhood park.


Steaded Park is a neighbournood park located on the corrier of Kindnes Road and Seneca Street. It was named in honour of C-J Stodgell, Mayor of Walkerville in 1921. Stodgelli Park is a big open green space with materetices bordering the park and a baseball diamond in the South West corner of the site. The park is surrounded by commercial industry to the North and East, The Essex Terminal Railway to the North with residential housing on the South side.



## STODGELL PARK RE-DEVELOPMENT

### **EXISTING CONDITIONS**

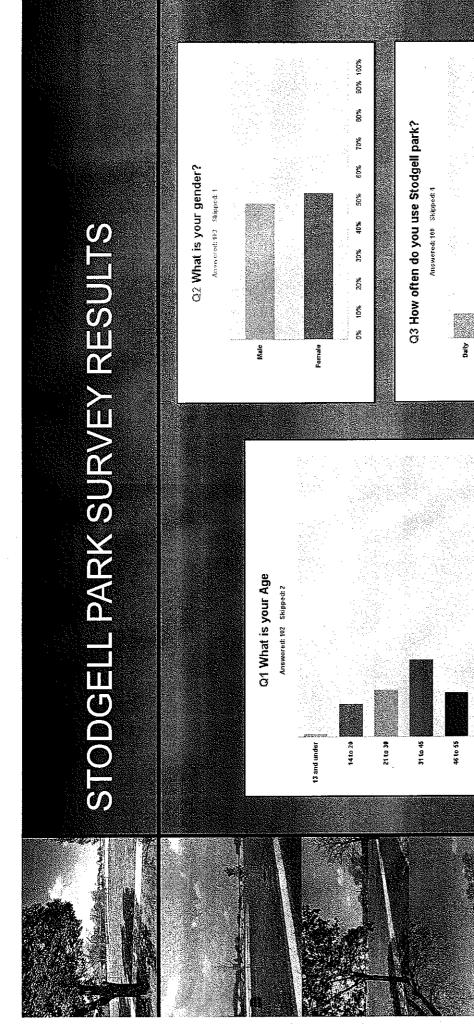






# NEIGHEOURHOOD PARK REDEVELOPMENT PROGESS

- INVENTORY AND ANALYSIS OF EXISTING CONDITIONS
- PUBLIC CONSULTATION MEETHING #1
- · PREHMINARY CONCEPTUAL DESIGN
- - · FINAL FLAN
- PRELIMINARY GOST ESTIMATES/ PHASING
  - REPORT TO COUNCIL (MEETING #3)
- IMPLEMENTATION PHASING AS PER CAPITAL BUDGET





D% 10% 20% 30% 40% 50% 60% 70%

50% 100%

%08

Monthy Occasionalty Rarety Weaturei Dependent

Weekly

50% 100%

20% 80%

808

20%

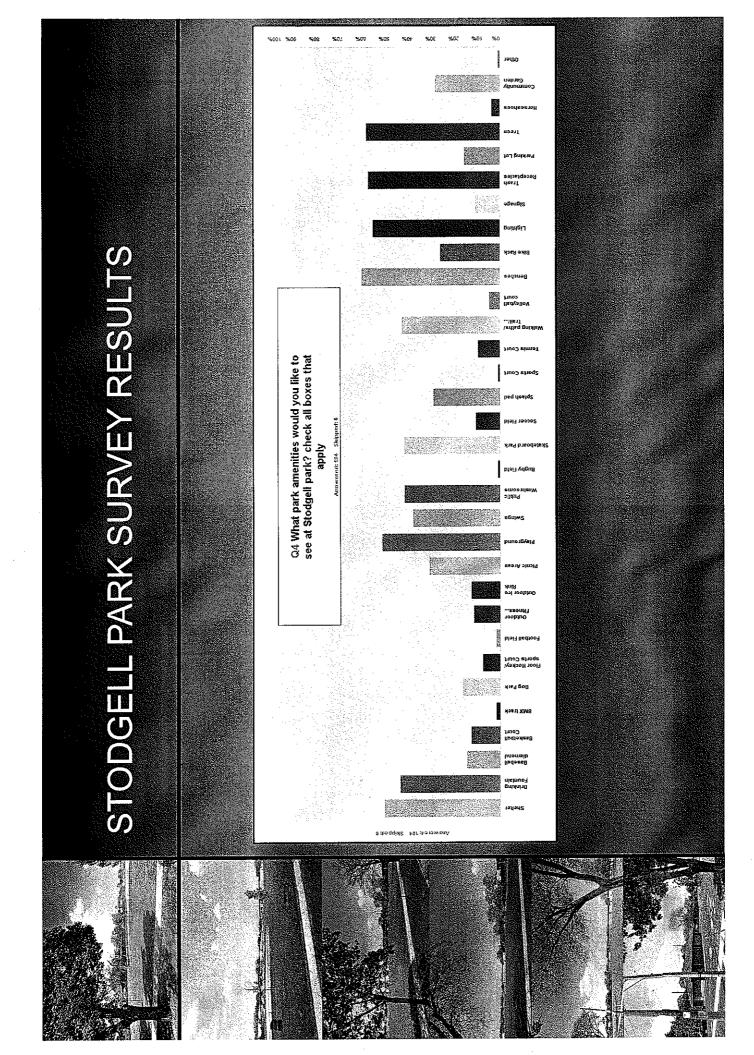
40%

30%

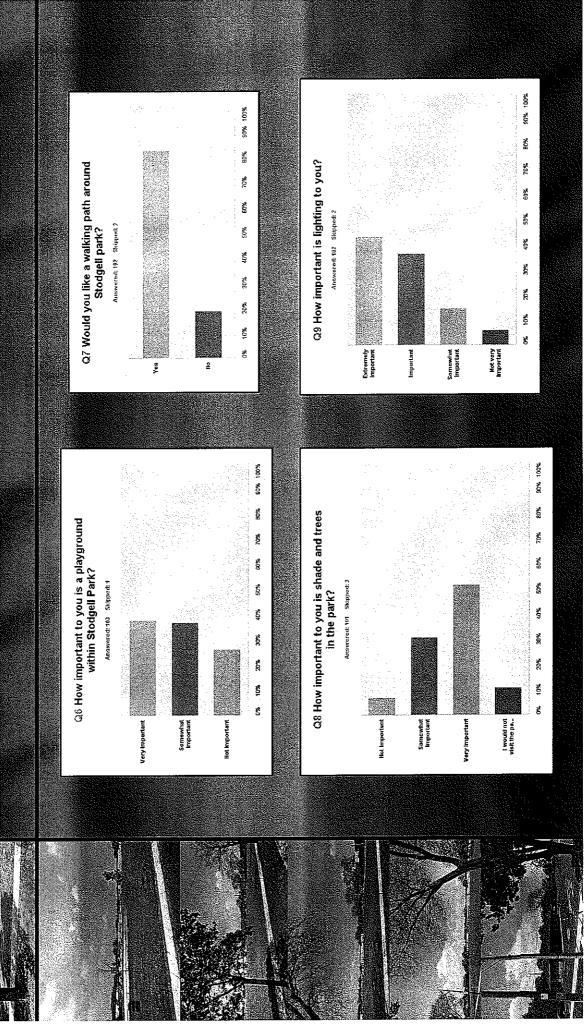
20%

0% 10%

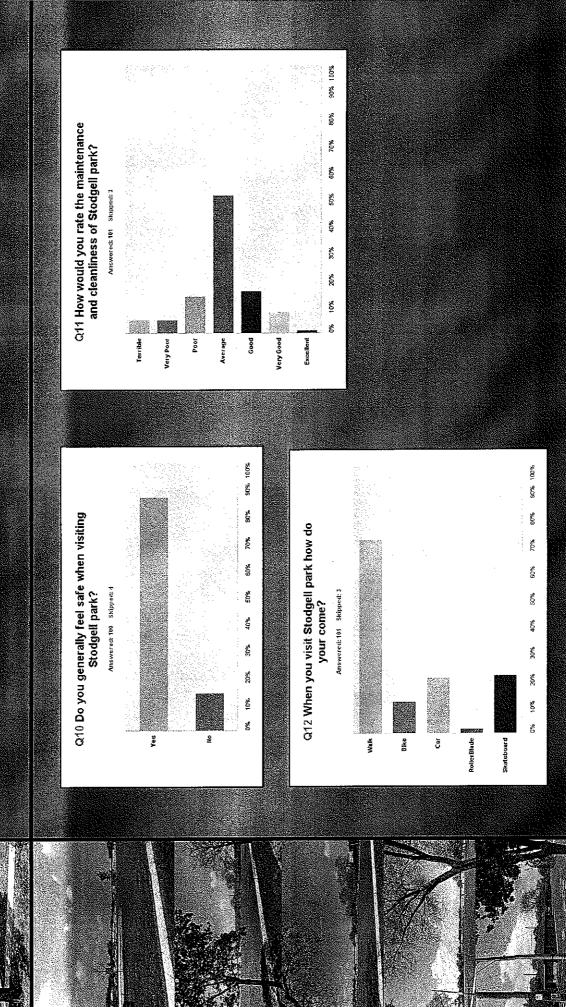
56 and over




## STODGELL PARK SURVEY RESULTS











YOUR FUTURE PARK

## STODGELL PARK RE-DEVELOPMENT

## DEFINITION OF A NEICHBOURHOOD PARK

alinicity itelds, walking trails/pathways and are developed for the designed to serve as allocal gathering space and provide residents. With a value, to serve as allocal gathering space and provide residents Neighbourhood parks are designed for both active and passive exclusion and lettine opportunities. They are dealed toward the Shill state will she she she 

all types of recreation, social and cultural activities enjoyment of a diverse population. They provide apportunities for





